

Ordinary Council Meeting

Amended Agenda¹

28 May 2024



¹ The Agenda was amended on 24 May 2024 to include amendments to the report for Item 12.1 (page 29 and 30).

Notice of Meeting

An **Ordinary Council Meeting** will be held in the Council Chamber of the **City of Belmont Civic Centre**, 215 Wright Street, Cloverdale, on **Tuesday 28 May 2024**, commencing at 6.30pm.

Wilmot Loh
Acting Chief Executive Officer

Please read the following important disclaimer before proceeding

Any plans or documents in agendas and minutes may be subject to copyright. The express permission of the copyright owner must be obtained before copying any copyright material.

Any statement, comment or decision made at a Council meeting regarding any application for an approval, consent or licence, including a resolution of approval, is not effective as an approval of any application and must not be relied upon as such.

Any person or entity who has an application before the City must obtain, and should only rely on, written notice of the City's decision and any conditions attaching to the decision and cannot treat as an approval anything said or done at a Council meeting.

Any advice provided by an employee of the City on the operation of a written law, or the performance of a function by the City, is provided in the capacity of an employee, and to the best of that person's knowledge and ability. It does not constitute, and should not be relied upon, as a legal advice or representation by the City. Any advice on a matter of law, or anything sought to be relied upon as a representation by the City should be sought in writing and should make clear the purpose of the request. Any plans or documents in agendas and minutes may be subject to copyright.

CITY OF BELMONT

Ordinary Council Meeting

Agenda

Table of Contents

28 May 2024

Ιt	em	Subje	ect Heading	Page
1	Off	iicial O	pening	7
2			s and leave of absence	
3			ions of interest that might cause a conflict	
	3.1		cial Interests	
	3.2	Disclo	osure of interest that may affect impartiality	8
4	An	nounc	ements by the Presiding Member (without discussion	on) and
	de	clarati	ons by Members	8
	4.1	Annou	uncements	8
	4.2	Discla	nimer	9
	4.3	Decla	rations by Members who have not given due consideratio	n to all
		matte	ers contained in the business papers presently before the	meeting
				9
5	Pu	blic qu	estion time	9
	5.1	Respo	onses to questions taken on notice	9
		5.1.1	Ms L Hollands on behalf of the Belmont Resident and Ra	tepayer
			Action Group	9
		5.1.2	Ms L Hollands, Redcliffe	10
		5.1.3	Mr A Bell, Redcliffe	10
		5.1.4	Mr B O'Hara, Redcliffe	11
		5.1.5	Mr M Cardozo, Redcliffe	12
		5.1.6	Ms J Cardozo, Redcliffe	13

		5.1.7 Mr J Harris, Cloverdale	14
		5.1.8 Mr L Rosolin, Belmont	14
		5.1.9 Ms N Brown, Belmont	14
		5.1.10 Ms B Scharfenstein, Redcliffe	15
		5.1.11 Mr L Rosolin, Belmont	15
		5.1.12 Mr R Padua, Redcliffe	16
		5.1.13 Ms C Padua, Redcliffe	17
	5.2	Questions from members of the public	18
6	Cor	nfirmation of Minutes/receipt of Matrix	.18
	6.1	Matrix for the Agenda Briefing Forum held 21 May 2024	18
	6.2	Ordinary Council Meeting held 23 April 2024	18
7	Qu	estions by Members on which due notice has been given	
	(wi	ithout discussion)	.19
8	Qu	estions by members without notice	.19
	8.1	Responses to questions taken on notice	19
	8.2	Questions by members without notice	19
9	Ne	w business of an urgent nature approved by the person presid	ing
	or l	by decision	.19
		siness adjourned from a previous meeting	
1	1 Re _l	ports of committees	.19
	11.1	Standing Committee (Audit and Risk) held 1 May 2024 (circulated	
		under separate cover)	19
1	2 Re _l	ports of administration	.20
	12.1	. Amendment to Approval to Increase Student and Staff numbers at	
		Educational Establishment - Lot 2 (154) Epsom Avenue, Belmont	20
	12.2	Petition - Vehicle and Pedestrian Road Safety on Lyall Street, Redclif	ffe
			83
	12.3	Special Electors' Meeting Minutes - 29 April 2024	98
	12.4	Accounts for Payment April 2024	120
	12.5	Monthly Financial Report for April 2024	132
1	3 Re _l	ports by the Chief Executive Officer	L53

13.2 Notice of motion15	3
13.2.1 Notice of Motion (Mayor Rossi) - Urban Forest at Home Plan .15	3
14 Matters for which the meeting may be closed15	7
14.1 Tender 02/2024 - Wet and Dry Plant Hire15	57
14.2 Tender 04/2024 - Supply and Laying of Asphalt Road Surfacing15	57
14.3 Tender 05/2024 - Minor General Concrete Works including Street	
Furniture15	8
14.4 Tender 06/2024 - Education, Cleaning and CCTV Inspections of	
Stormwater Drainage Structures15	59
14.5 Tender 10/2024 - Vegetation Watering, Tree Planting & Maintenance	
	0
15 Closure16	1

Attachments Index

Attachment 12.1.1 – Item 12.1 refers Attachment 12.1.2 – Item 12.1 refers Attachment 12.1.3 – Item 12.1 refers Attachment 12.1.4 – Item 12.1 refers Attachment 12.1.5 – Item 12.1 refers Attachment 12.1.6 – Item 12.1 refers Attachment 12.2.1 – Item 12.2 refers Attachment 12.2.2 – Item 12.2 refers Attachment 12.2.2 – Item 12.2 refers Attachment 12.3.1 – Item 12.3 refers Attachment 12.4.1 – Item 12.4 refers Attachment 12.5.1 – Item 12.5 refers

Confidential Attachments Index

Confidential Attachment 14.1.1 – Item 14.1 refers Confidential Attachment 14.1.2 – Item 14.1 refers Confidential Attachment 14.1.3 – Item 14.1 refers Confidential Attachment 14.2.1 – Item 14.2 refers Confidential Attachment 14.2.2 – Item 14.2 refers Confidential Attachment 14.2.3 – Item 14.2 refers Confidential Attachment 14.3.1 – Item 14.3 refers Confidential Attachment 14.3.2 – Item 14.3 refers Confidential Attachment 14.3.3 – Item 14.3 refers Confidential Attachment 14.4.1 – Item 14.4 refers

Confidential Attachment 14.4.2 – Item 14.4 refers Confidential Attachment 14.4.3 – Item 14.4 refers Confidential Attachment 14.5.1 – Item 14.5 refers Confidential Attachment 14.5.2 – Item 14.5 refers Confidential Attachment 14.5.3 – Item 14.5 refers

Alternative Formats

This document is available on the City of Belmont website and can be requested in alternative formats including electronic format by email, in hardcopy both in large and standard print and in other formats as requested. For further information please contact the Community Development team on (08) 9477 7219. For language assistance please contact TIS (Translating and Interpreting Service) on 131 450.

Councillors are reminded to retain any confidential papers for discussion with the minutes.

1 Official Opening

The Presiding Member will read aloud the Acknowledgement of Country.

Acknowledgement of Country

Before I begin, I would like to acknowledge the Whadjuk Noongar people as the Traditional Owners of this land and pay my respects to Elders past, present and emerging.

I further acknowledge their cultural heritage, beliefs, connection and relationship with this land which continues today.

The Presiding Member will cause the Affirmation of Civic Duty and Responsibility to be read aloud by a Councillor.

Affirmation of Civic Duty and Responsibility

I make this affirmation in good faith and declare that I will duly, faithfully, honestly, and with integrity fulfil the duties of my office for all the people in the City of Belmont according to the best of my judgement and ability.

I will observe the City's Code of Conduct and Standing Orders to ensure efficient, effective and orderly decision making within this forum.

2 Apologies and leave of absence

Cr Vijay (leave of absence) Central Ward

3 Declarations of interest that might cause a conflict

Councillors/Staff are reminded of the requirements of *s5.65* of the *Local Government Act 1995*, to disclose any interest during the meeting when the matter is discussed, and also of the requirement to disclose an interest affecting impartiality under the City's Code of Conduct for Council Members, Committee Members and Candidates and the Code of Conduct for Employees.

3.1 Financial Interests

A declaration under this section requires that the nature of the interest must be disclosed. Consequently, a member who has made a declaration must not preside, participate in, or be present during any discussion or decision-making procedure relating to the matter the subject of the declaration.

Other members may allow participation of the declarant if the member further discloses the extent of the interest and the other members decide that the interest is trivial or insignificant or is common to a significant number of electors or ratepayers.

Name	Nature of Interest (and extent, where appropriate)

3.2 Disclosure of interest that may affect impartiality

Councillors and staff are required (Code of Conduct), in addition to declaring any financial interest, to declare any interest that might cause a conflict. The member/employee is also encouraged to disclose the nature of the interest. The member/employee must consider the nature and extent of the interest and whether it will affect their impartiality. If the member/employee declares that their impartiality will not be affected then they may participate in the decision-making process.

Name	Nature of Interest (and extent, where appropriate)

4 Announcements by the Presiding Member (without discussion) and declarations by Members

4.1 Announcements

4.2 Disclaimer

Any plans or documents in agendas and minutes may be subject to copyright. The express permission of the copyright owner must be obtained before copying any copyright material.

Any statement, comment or decision made at a Council meeting regarding any application for an approval, consent or licence, including a resolution of approval, is not effective as an approval of any application and must not be relied upon as such.

Any person or entity that has an application before the City must obtain, and should only rely on, written notice of the City's decision and any conditions attaching to the decision, and cannot treat as an approval anything said or done at a Council meeting.

Any advice provided by an employee of the City on the operation of a written law, or the performance of a function by the City, is provided in the capacity of an employee, and to the best of that person's knowledge and ability. It does not constitute, and should not be relied upon, as a legal advice or representation by the City. Any advice on a matter of law, or anything sought to be relied upon as a representation by the City should be sought in writing and should make clear the purpose of the request. Any plans or documents in agendas and minutes may be subject to copyright.

4.3 Declarations by Members who have not given due consideration to all matters contained in the business papers presently before the meeting

5 Public question time

5.1 Responses to questions taken on notice

5.1.1 Ms L Hollands on behalf of the Belmont Resident and Ratepayer Action Group

The following question was taken on notice at the 23 April 2024 Ordinary Council Meeting. Ms Hollands was provided with a response on 15 May 2024. The response from the City is recorded accordingly:

1. What is Cr Vijay's legal name, Vijay Vijay or Tamak Vijay and who allowed him to change his name?

Response

Cr Vijay's full name is Tamak Vijay.

5.1.2 Ms L Hollands, Redcliffe

The following question was taken on notice at the 23 April 2024 Ordinary Council Meeting. Ms Hollands was provided with a response on 15 May 2024. The response from the City is recorded accordingly:

5. Item 12.4 is the First Nations Strategy, do we have a similar strategy for seniors and those with disabilities? If so, what is the policy called, and if not is there any plan to do a policy for the significant amount of people in our community?

Response

The City's current Strategy for seniors is the Age-Friendly Belmont Strategy (2022) and the current strategy for people with disability is the Access and Inclusion Plan 2022-2026.

5.1.3 Mr A Bell, Redcliffe

The following questions were taken on notice at the 23 April 2024 Ordinary Council Meeting. Mr Bell was provided with a response on 16 May 2024. The response from the City is recorded accordingly:

2. There are multiple precedents of traffic calming devices being removed within 12 months of installation due to complaints, including excessive noise. The likelihood of removal especially near homes due to noise complaints is a realistic expectation. Can Council authorise the City to provide an indicative cost to reinstate Stanton Road?

Response

A similar question was asked at the 12 December Ordinary Council Meeting. The below answer was provided. The City is implementing the works on Stanton Road under Main Roads WA Low-Cost Urban Road Safety program. The various measures have been approved and funded by Main Roads WA who have implemented similar treatments at other Perth Metro locations with successful outcomes. A scenario in which the Stanton Road traffic measures is not successful is hypothetical and

a detailed estimate for their removal and reinstatement of the road is not required, but the cost would be significant.

4. At the March Council meeting, the City stated that the current permanent Stanton Road calming proposal was discussed at the May 2023 Information Forum. What evidence from this Information Forum can the City supply to confirm that Council approved the variation to the alternate motion?

Response

There is no variation to the alternate motion. The City is implementing the resolutions as moved at the 28 February 2023 Ordinary Council Meeting.

5.1.4 Mr B O'Hara, Redcliffe

The following questions were taken on notice at the 23 April 2024 Ordinary Council Meeting. Mr O'Hara was provided with a response on 16 May 2024. The response from the City is recorded accordingly:

1. Since the opening of Bourne Street at Bulong Avenue, Bulong is now being used as an accessway to and from the Redcliffe Train Station by buses from the Redcliffe depot. Would the City be willing to contact the management of the Redcliffe bus depot to ensure that drivers cease the practice of rat running their buses up and down Bulong avenue?

Response

City Officers have contacted the Public Transport Authority regarding this matter who have instructed their drivers to use Fauntleroy Avenue and Dunreath Drive to travel from the Depot to the Train Station.

2. With the possibility of works commencing later this year on the Stanton Road traffic calming devices, I assume the City will have prepared a plan for a diversion of the 15,000 vehicles that are using this road. Can the City share the planned diversion routes and modelling, which will indicate which streets are expected to bear the brunt of this increased traffic flow?

Response

A detailed Traffic Management Plan will be prepared prior to the commencement of works. While there will be a number of road closures to accommodate various construction locations for the duration of the works, detours will be in place to prevent through traffic entering

Stanton Road. These detours will likely utilise Epsom Ave, Great Eastern Highway, Fauntleroy Avenue and Dunreath Drive. The traffic management plan will be communicated prior to the works commencing.

3. After completion of the works on Stanton Road, what measurements or tools will the City be using to measure the success of the project, would the assessment involve the adoption of the 2016 Aus Roads Warrant System or now the new 2008 version?

Response

LCURS is a State Government programme that is administered through Main Roads WA. The assessment of LCURS works is as per the 'Performance Management Protocols' outlined in the Main Roads WA document 'Strategy and Implementation Framework – Low Cost Urban Road Safety Program'

5.1.5 Mr M Cardozo, Redcliffe

The following questions were taken on notice at the 23 April 2024 Ordinary Council Meeting. Mr Cardozo was provided with a response on 16 May 2024. The response from the City is recorded accordingly:

1. Many residents remain perplexed about the Moreing Street traffic calming. I recently requested under FOI the program. In a nutshell, I wanted to see the business case that resulted in the March 2021 City approval. When I received the heavily redacted documents back, I discovered virtually no evidence of any rationale behind the decision other than speed. The business case is not confidential nor is it sensitive information. Expenditure of public money requires a process and a business case leading to the approval. In case I'm wrong and for the record, can the City publish the full business case that resulted in \$218,000 of ratepayer money being expended?

Response

There was no business case prepared for the Moreing Street works. The works were approved on the basis of traffic safety.

2. The City could have installed just two speed humps mathematically to bring Moreing Street speed under 50. Via FOI, the initial project sought four speed humps over the entire street. Bear in mind, no other street in the City has speed humps on its entire length. Via FOI from a City Officer and I quote "thoughts are to introduce another hump just before Miller Avenue to make

sure they are a regular inconvenience to through traffic and hopefully deter rat running. As we are reasonably flush with money on this project so we could afford the additional device". So we are flush with money to deter rat running, the City installed five speed humps instead of four. There is absolutely no transparency in the current operational system of applying ratepayer money to traffic calming. What can Council do to restore confidence that our ratepayer money is not being spent subjectively, without a system or under duress?

Response

The City's approach to traffic management is to adopt strategic transportation planning using traffic modelling as a primary planning method with use of the City's warrant system as a secondary support tool. The City has appointed a specialist traffic engineering consultant company to undertake modelling of the Redcliffe Area local road network traffic.

There will be a community engagement process in the preparation of the model and the report recommendations will be made available for comment upon completion.

5.1.6 Ms J Cardozo, Redcliffe

The following questions were taken on notice at the 23 April 2024 Ordinary Council Meeting. Ms Cardozo as provided with a response on 16 May 2024. The response from the City is recorded accordingly:

1. Can the report for the \$60,000 traffic modelling please be made public once complete?

Response

Yes, the report will be made available for comment upon completion.

4. At Belmont, application of the warrant system is optional. The Council at Victoria Park have formally endorsed their Warrant System as the best system to rank priority for expenditure of ratepayer money. Has Belmont Council endorsed our Warrant System? and if not, why?

Response

The Local Area Traffic Management Warrant System (LATM-WS) is not a strategic planning tool. It is an operational tool that is used reactively to assess areas where traffic problems have arisen.

There is no requirement in the Austroads Guide to Traffic Management Part 8, Local Street Management (Guide) for Councils to endorse warrant systems.

5.1.7 Mr J Harris, Cloverdale

The following question was taken on notice at the 23 April 2024 Ordinary Council Meeting. Mr Harris was provided with a response on 15 May 2024. The response from the City is recorded accordingly:

1. Can an assessment of previous plans' success be included in reports when strategies, policies and plans are presented to Council and the public?

Response

To assist with providing a concise report, assessment of previous plans would focus on recommendations towards a new strategy's forward-looking priorities. The effectiveness of current plans is monitored and reported to Council via monthly, quarterly and/or annual reporting processes as relevant.

5.1.8 Mr L Rosolin, Belmont

The following question was taken on notice at the 23 April 2024 Ordinary Council Meeting. Mr Rosolin was provided with a response on 16 May 2024. The response from the City is recorded accordingly:

2. What action can the City do about the litter and bins at this property?

Response

This property is the responsibility of the Department of Communities (DoC). The City has increased ranger visits to DoC properties and will continue to work with the Department to assist in waste education.

5.1.9 Ms N Brown, Belmont

The following question was taken on notice at the 23 April 2024 Ordinary Council Meeting. Ms Brown was provided with a response on 15 May 2024. The response from the City is recorded accordingly:

1. Down Hardey Road, near Great Eastern Highway we have parking signs stating four hour limited parking, there are cars parking there all day. Is there something the Rangers could do about the parking issue?

Response

Since 2022 City Rangers have only received limited complaints relating to vehicles parked in a manner that affects the line of sight near the Wallace Street/Hardey Road intersection. City Rangers should be contacted if there are concerns that vehicles are overstaying at this location.

5.1.10 Ms B Scharfenstein, Redcliffe

The following question was taken on notice at the 23 April 2024 Ordinary Council Meeting. Ms Scharfenstein was provided with a response on 16 May 2024. The response from the City is recorded accordingly:

4. In regard to the proposed capital budget for 2021, I draw your attention to the comment "the project is to reduce speeding traffic from Great Eastern Highway data shows its particular locations are of concerns, this has been promoted by Cr Ryan, BRRAG and DA6 dissenters." That comment was made in relation to the \$350,000 allocated to the municipal spending, can the Council please explain the term DA6 dissenters and who they believe these dissenters to be?

Response

As noted by the CEO this was not an appropriate comment. As no officer currently working with the City was involved in making this comment, it is not possible to ascertain who the comment referred to.

5.1.11 Mr L Rosolin, Belmont

The following question was taken on notice at the 23 April 2024 Ordinary Council Meeting. Mr Rosolin was provided with a response on 16 May 2024. The response from the City is recorded accordingly:

7. Has anyone reported the bitumen issues on First Street, is it going to be inspected?

Response

This query is in relation to the bridge on First Street, between Boulder Avenue and Brearley Avenue. This bridge crosses over the Water Corporation Perth Airport Southern Main Drain and falls under the responsibility of the Water Corporation.

There is an ongoing subsidence problem at the bridge abutments. The City has been liaising with WaterCorp regarding this problem.

5.1.12 Mr R Padua, Redcliffe

The following questions were taken on notice at the 23 April 2024 Ordinary Council Meeting. Mr Padua was provided with a response on 16 May 2024. The response from the City is recorded accordingly:

1. The Moreing Street traffic calming questionnaire said and I quote

"The City has received numerous complaints regarding the use of Moreing Street as a through road for traffic entering or exiting the domestic airport terminals from Great Eastern Highway."

This statement doesn't seem to make any sense. Airport and City bound, Lyall Street is the first road in from Great Eastern Highway and the first Road out from Stanton Road. Why didn't the City apply a coordinated approach that included Lyall Street and Morrison Street before spending ratepayer money on just one road?

Response

Traffic calming devices were installed on Moreing Street in response to the high average speeds recorded on the street. The City is adopting a strategic transportation planning approach and has appointed a specialist traffic engineering consultant to undertake modelling of the Redcliffe Area local road network traffic. This will provide a coordinated approach to traffic management planning moving forward.

3. Can the City publish the total number of homes that received direct mail advising them of the Stanton Road project last year and can this number be broken into Stanton, Second and adjacent corner homes?

Response

The total number of addresses that received direct mail were 141.

Of 141 addresses:

70 - Stanton Road.

20 - Moreing Street.

14 - Second Street.

7 - Morrison Street.

7 - Boulder Avenue.

- 5 Central Avenue.
- 4 Kanowna Avenue.
- 4 Epsom Avenue.
- 3 Manuel Crescent.
- 3 Towton Street.
- 3 Spencer Court.
- 1 Drummond Street
- 4. With reference to the key goal of reducing traffic volume on Stanton Road the City has stated that the most objective measure to assess the degree of success will be the traffic volumes prior and the traffic volumes after the traffic calming. Given Stanton Road will be permanently altered, can the City publish the target or success post traffic calming volume number? If no post objective measurement number has been set, can we ask why?

Response

LCURS is a State Government programme that is administered through Main Roads WA. The assessment of LCURS works is as per the 'Performance Management Protocols' outlined in the Main Roads WA document 'Strategy and Implementation Framework – Low Cost Urban Road Safety Program'.

5.1.13 Ms C Padua, Redcliffe

The following questions were taken on notice at the 23 April 2024 Ordinary Council Meeting. Ms Padua was provided with a response on 16 May 2024. The response from the City is recorded accordingly:

2. Unlike Moreing Street, Stanton Road is a local distributor road that thousands of local residents use and rely on daily. The extensive traffic calming devices will affect smooth and effective access for emergency vehicles where seconds count. Did the City consult emergency services, in particular St John Ambulance, and what was their response?

Response

Main Roads WA consulted with emergency services as part of the Low Cost Urban Road Safety Programme. Mid-block treatments such as Speed Cushions are designed to allow wider vehicles with a wheel gap greater than 1.6 metres safe passage to drive over the cushion without interfering with the vehicle's speed or tilt. These vehicles include

emergency service vehicles such as Ambulance vehicles and Fire trucks.

The midblock and intersection raised plateau treatments have a gentle gradient suitable for public transport and emergency vehicles. There are many examples of these treatments constructed across the Perth metropolitan area.

3. For safety purposes, residents have a right to know how many seconds the traffic calming devices on Stanton Road and Second Street add to the journey from Epsom Avenue to Central Avenue. Can the City please publish this time figure?

Response

Following completion of the Stanton Road works the City will further undertake traffic surveys to assess driver behavioural change.

- 5.2 Questions from members of the public
- 6 Confirmation of Minutes/receipt of Matrix
- 6.1 Matrix for the Agenda Briefing Forum held 21 May 2024

Officer Recommendation

That the Matrix of the Agenda Briefing Forum held on 21 May 2024, as printed and circulated to all Councillors, be received and noted.

6.2 Ordinary Council Meeting held 23 April 2024

Officer Recommendation

That the Minutes of the Ordinary Council Meeting held on 23 April 2024 as printed and circulated to all Councillors, be confirmed as a true and accurate record.

- 7 Questions by Members on which due notice has been given (without discussion)
- 8 Questions by members without notice
- 8.1 Responses to questions taken on notice
- 8.2 Questions by members without notice
- 9 New business of an urgent nature approved by the person presiding or by decision
- 10 Business adjourned from a previous meeting
- 11 Reports of committees
- 11.1 Standing Committee (Audit and Risk) held 1 May 2024 (circulated under separate cover)

Officer Recommendation

That the Minutes of the Standing Committee (Audit and Risk) held on 1 May 2024 as previously circulated to all Councillors, be received and noted.

12 Reports of administration

12.1 Amendment to Approval to Increase Student and Staff numbers at Educational Establishment - Lot 2 (154) Epsom Avenue, Belmont

Voting Requirement : Simple Majority

Subject Index : 115/001

Location/Property : Lot 2 (154) Epsom Avenue, Belmont

Index
Application Index : 181/2012/DAAM/B

Disclosure of any : Nil

Interest
Previous Items : 25 October 2022 Ordinary Council Meeting

Item 12.2 Petition – Epsom Avenue Shopping

Precinct – Parking Issues; and

22 August 2023 Ordinary Council Meeting

Item 12.1 - Amendment to Approval to Increase

Student and Staff numbers at Educational Establishment - Lot 2 (154) Epsom Avenue,

Belmont

Applicant : Rowe Group

Owner : A M Wragg and D T W Munrowd-Harris

Responsible Division : Development and Communities

Council role

Quasi-Judicial

When Council determines an application/matter that directly affect a person's right and interests. The judicial character arises from the obligation to abide by the principles of natural justice. Examples of quasi-judicial authority include local planning applications, building licences, applications for other permits/licences (eg under Health Act, Dog Act or Local Laws) and other decisions that may be appealable to the State

Administrative Tribunal.

Purpose of report

For Council to consider an amendment to Development Approval 181/2012 at Lot 2 (154) Epsom Avenue, Belmont.

The original 2012 approval allowed for an 'Educational Establishment' with five staff and 26 students. The proposed amendments include increasing the maximum attendance to nine staff and 48 students, along with an updated site plan.

Council previously considered the proposal at the 22 August 2023 Ordinary Council Meeting (OCM) and resolved to defer determination to allow the applicant to have further discussions with City officers and other parties in relation to parking.

Summary and key issues

- The 'Educational Establishment' was originally granted Development Approval in 2012 (181/2012). This was based on five staff and 26 students using 12 onsite parking bays (inclusive of one accessible bay).
- The current application seeks to amend the approval by inserting a condition to increase the numbers to nine staff and 48 students, and to update the site plan to represent the current parking layout.
- At the 22 August 2023 OCM, Council resolved to defer determination of the application.
- The applicant has subsequently entered into a shared parking arrangement with the owner of 81-91 Leake Street, Belmont, for the use of 34 car parking bays.
- Officers consider that the proposed on-site and off-site parking is sufficient to accommodate the proposed nine staff and 48 students. This is supported subject to conditions that:
 - Secure the shared parking arrangement and the requirement for it to be maintained.
 - Address scenarios where the shared parking arrangement is terminated, suspended, or otherwise ceases. In such cases, staff and student numbers are to revert to those originally approved.
 - Require the implementation of a Parking Management Plan.
- It is recommended that Council approve the application subject to conditions.

Officer Recommendation

That Council approve planning application 181/20121DAAM/B as detailed in plans dated 2 May 2023 submitted by Rowe Group on behalf of the owner A M Wragg and D T W Munrowd-Harris for the amendment of Development Application 181/2012 at Lot 2 (No. 154) Epsom Avenue, Belmont subject to the following conditions:

1. All conditions of the development approval 181/2012 and 81/2012/DAAM/A dated 22 November 2012 and 25 January 2013 are to be satisfied, with the exception of amended Condition 1 and new Conditions 8, 9, 10, 11 and 12 as follows.

Condition 1 is amended as follows:

1. Development/land use shall be in accordance with the attached approved plan(s) dated 22 November 2012 and amended plans dated 25 January 2013 and 2 May 2023, and subject to any modifications required as a consequence of any condition(s) of this approval. The endorsed plans shall not be modified or altered without the prior written approval of the City.

The addition of the following new conditions:

- 8. Prior to commencement of the use, the landowner shall modify the Parking Management Plan to include:
 - An attachment of the confirmation letter/email sent to students and visitors prior to their attendance at the site, which is to include the following:
 - Instructions for attendees who intend to drive to the facility to use onsite parking bays at 154 Epsom Avenue, or the parking bays at 81-91 Leake Street.
 - Provide clear directional instructions, including a map, that shows the location of the parking bays at 81-91 Leake Street in relation to 154 Epsom Avenue.
 - Provide information on bike storage and end of trip facilities available onsite.
 - Provide information on the public transport options available to access the site.

- Under Section 10, provide instructions for the operator to confirm where students have parked upon their arrival, and to request attendees relocate to onsite bays at 154 Epsom Avenue or bays at 81-91 Leake Street for the duration of their stay at the site.
- Delete Section 12, Point b) which refers to free public parking bays on Wright Street.
- Amend Section 16, Point g) to read: Students and staff will be encouraged and informed prior to attendance of the public transport options available to attend the site.
- 9. The landowner must maintain the car parking licence agreement dated 16 February 2024 with the Department of Fire and Emergency Services (Parking Licence) to provide parking for the approved Educational Establishment.
- 10. Subject to the Parking Licence remaining in place, there shall be no more than 48 students and 9 staff on site at any given time.
- 11. In the event that the Parking Licence is terminated, suspended or otherwise ceases:
 - a) the landowner must immediately inform the City, and
 - b) there shall be no more than 26 students and 5 staff on site at any given time.
- 12. Prior to commencement of the use, the landowner shall implement the approved Parking Management Plan (as well as any subsequently updated and approved versions of the Parking Management Plan) to the satisfaction of the City.

Location

The subject site is on the south-western side of Epsom Avenue and forms part of the Epsom Avenue Commercial Centre. The subject site is bounded by commercial land to the north-west, and residential land to the south-west and south-east. Figure 1 below shows the subject site outlined in red.

The car park at 81-91 Leake Street subject to the shared parking arrangement is shown in Figure 1 below outlined in blue. The site forms part of the Department of Fire and Emergency Services (DFES) Belmont Regional Office. The site features a gated car park at the junction of Durban Street and Leake Street. Presently, this car park is not utilised by DFES, and has historically been used for DFES training purposes.



Figure 1: Aerial showing the site outlined in red, and DFES parking in blue

Consultation

The original application was advertised from 17 July 2023 until 31 July 2023.

The comments made in the original submissions, together with the officer response are summarised and provided in the 23 August 2023 OCM Minutes under Attachment 12.1.2.

The amended proposal that includes the shared parking arrangement with 81-91 Leake Street was not re-advertised. This is on the basis that what has been applied for has not changed, and the amendments proposed since the initial advertising period have substantially reduced the potential impacts on the surrounding area.

Strategic Community Plan implications

In accordance with the 2020–2040 Strategic Community Plan:

Goal 5: Responsible Belmont

Strategy: 5.5 Engage and consult the community in decision-making.

Strategy: 5.6 Deliver effective, fair and transparent leadership and decision-

making, reflective of community needs and aspirations.

Policy implications

There are no policy implications associated with this report.

Statutory environment

The State and Local legislative frameworks used for the assessment and determination of this application are the same as that documented in Item 12.1 of the 22 August 2023 OCM minutes.

Planning and Development (Local Planning Schemes) Regulations 2015 (WA)

Further to the above, it is noted that Schedule 2, Part 9A, Clause 77D of the *Planning and Development (Local Planning Schemes) Regulations 2015* (the Regulations) allows the local government to have regard to the availability of off-site parking facilities.

Clause 77D (2) states the following:

- (2) The local government must not vary or waive a minimum on-site parking requirement under subclause (1) in relation to development unless the local government is satisfied:
 - (a) that reasonable efforts have been made to comply with the minimum on-site parking requirement without adversely affecting access arrangements, the safety of pedestrians or persons in vehicles, open space, street trees or service infrastructure; and
 - (b) that -
 - in the case of a variation the lower number of car parking spaces would be adequate for the demands of the development, having regard to the likely use of the car parking spaces, the availability of off-site parking facilities and the likely use of alternative means of transport; or
 - (ii) in the case of a waiver it is not necessary for car parking spaces to be provided as part of the development, having regard to the availability of off-site parking facilities and the likely use of alternative means of transport.

Clause 77Q sets out provisions in respect to shared parking arrangements.

Deemed Refusal

Under Clause 75 of the deemed provisions of the Regulations, an application is 'deemed to be refused' if it is not determined within a 90-day period.

Once this period lapses, the applicant gains the right to appeal the decision. Importantly, if the applicant decides not to exercise their right to appeal, the City still maintains the ability to issue a determination.

The deemed refusal date for this application passed on 1 July 2023 and the applicant already has deemed refusal rights. The applicant has corresponded with the City regarding the Council meeting dates, and has elected not to exercise their appeal rights, and instead allow the City to determine the matter.

Rig	ht	of	Re	vie	w

Is there a right of review?	oxtimes Yes	☐ No
-----------------------------	-------------	------

The applicant/owner may make an application for review of a planning approval/planning refusal to the State Administrative Tribunal (SAT) subject to Part 14 of the *Planning and Development Act 2005*. Applications for review must be lodged with SAT within 28 days. Further information can be obtained from the SAT website–www.sat.justice.wa.gov.au.

Background

Lodgement Date:	20 May 2023	Use Class:	D – Education Establishment
Lot Area:	911m²	TPS Zoning:	Commercial
Estimated Cost of Development:	Nil	MRS:	Urban

Development Approval (181/2012) for an 'Education Establishment' was issued in November 2012. An amendment was approved in May 2013, which included minor modifications to the building. The original and modified approved plans can be found in Attachments 12.1.3 and 12.1.4.

The site currently operates as a 'Trainwest' training facility. The approved facility is two storeys in height and contains two training rooms and amenities on the ground floor, with offices and a meeting room on the first floor. There are 12 existing on-site car parking spaces inclusive of one accessible bay.

The 2012 approval was based on the attendance figures put forward by the applicant at that time, which was five staff and 26 students. These attendance figures complied with the Local Planning Scheme No. 15 (LPS 15) parking requirements of one bay per four students on the basis that there was five staff bays and seven student bays.

In July 2022, the City notified the operators of evidence that there were more than 26 students attending the premises. This meant that there was insufficient onsite parking to comply with the LPS 15 parking requirements.

In response, the training centre operator took steps to manage student numbers. Continued monitoring of the situation indicates that the training centre now operates in alignment with the approval.

In May 2023, the applicant lodged an application to modify the original approval. This included increasing to nine staff and 48 students, along with updating the site plan to represent the current onsite parking layout (development plan provided as Attachment 12.1.1).

Summary of 23 August 2023 Ordinary Council Meeting Item

Council previously considered this proposal at the 22 August 2023 OCM.

The report presented by officers considered the appropriateness of the increase in staff and student numbers based on the following:

- The LPS 15 onsite parking requirements
- The suitability of off-site parking
- The appropriateness of management measures.

In the report officers presented that the parking standards of LPS 15 do not reflect the parking needs for the specific land use operating at the subject property. This view was formed through observations which showed that on-site bays were consistently full, and that there was a high usage and dependency on public parking bays in Epsom Avenue.

The report acknowledged that the Epsom Avenue bays are public bays and can be used by staff and students. However, it was observed that the number of bays used exceeded reasonable use. Based on the observations, increasing numbers would exacerbate the use of the public bays. This was not deemed equitable in the context of the precinct.

Whether parking demand could be managed through the implementation of a Parking Management Plan was also considered. It was concluded that while a Parking Management Plan may assist, the plan would not reduce parking demand to the extent needed to justify the requested increase in numbers.

Given the above, it was recommended to limit the training centre to 26 students and five staff, consistent with what was proposed under the 2012 approval.

At the August 2023 OCM, Council resolved to defer determination of the application to allow the applicant to have further discussions with City officers and other parties in relation to parking.

A copy of the 22 August 2023 OCM Minutes can be found in Attachment 12.1.2.

Report

To determine the appropriateness of the proposed increase to staff and student numbers, it is necessary to consider the following:

- Details of the shared parking arrangement.
- Proximity to the subject site.
- Number of parking bays.
- The suitability of parking management measures.

These matters are discussed under the relevant headings below.

Details of the shared parking arrangement

The shared parking arrangement has been entered into between the owners of 154 Epsom Avenue (A M Wragg and D. Munrowd-Harris) and the owners of 81-91 Leake Street (Department of Fire and Emergency Services).

The shared parking arrangement includes the following provisions:

- The non-exclusive use of the parking area on 81-91 Leake Street (consisting of 34 marked bays) for A M Wragg and D T W Munrowd-Harris and Trainwest.
- Use between 7.45am and 4.30pm during weekdays.
- Indemnification of DFES for any loss or damages.
- The ability for DFES to terminate or suspend the agreement within 90 days of providing written notice.

A copy of the shared parking arrangement can be found at Attachment 12.1.5.

It is considered that the shared parking arrangement provides an appropriate mechanism for the bays at 81-91 Leake Street to be accessed and used by the training centre.

However, it is necessary for conditions to be applied to link the shared parking arrangement to the development approval and to cover the following matters:

- The requirement for the landowner to maintain the shared parking agreement dated 16 February 2024 with the owner of 81-91 Leake Street.
- For the increase in numbers to be subject to the shared parking arrangement remaining in place.
- To address scenarios where the shared parking arrangement is terminated, suspended, or otherwise ceases. This includes requirements for the landowner to immediately inform the City if any of the above occur, and if that occurs, for the number to revert to the originally approved 26 students and five staff.

Subject to the above conditions, it is considered that the shared parking arrangement provides an appropriate mechanism for access to the off-site bays at 81-91 Leake Street.

Proximity to the subject site

It is necessary to consider if the bays at 81-91 Leake Street are within a reasonable walking distance to the training centre.

In considering this, regard has been given to the walkable catchment planning principle. This principle evaluates how easily people can move through an urban area to access their destination. The accepted walkable catchment area is 400m from a destination, which is considered to be a distance that can be traversed within a five minute walk.

The car park at 81-91 Leake Street is located 400 metres from the subject site via a footpath, as shown below in Figure 2. Therefore, the proximity of the parking bays at 81-91 Leake Street to the training centre is considered to be suitable.



Figure 2: Image showing the existing public bays along Epsom Avenue

Number of parking bays

As the arrangement for off-site bays is considered acceptable subject to conditions, it is necessary to consider the appropriateness of the overall parking scenario.

Table 1 below shows a breakdown of the on-site and off-site parking bays for the training centre.

Parking Location	Number of Bays
On Site (154 Epsom Avenue, Belmont)	12 bays (inclusive of 1 accessible bay)
81-91 Leake Street, Belmont	34 bays
Total	46 bays

Table 1 - Breakdown of available parking for the training facility.

The assessment of parking requirements in the 23 August 2023 OCM item found that the LPS 15 parking standards of one bay for every four students do not reflect the actual parking needs for the land use. It was considered that

the realistic parking demand of the training centre was approximately one bay per student.

With 46 bays now available across both sites, the parking bays to student/staff ratio is one bay per 1.04 students/staff. Given the previous observations of the training facility, it is considered that the proposed 46 parking bays is suitable to allow for an increase in students to 48 and staff to nine.

Suitability of parking management measures

The applicant has submitted a revised Parking Management Plan to support the increase in numbers and the effectiveness of the shared parking arrangement. This plan can be found at Attachment 12.1.6.

The Parking Management Plan includes the following measures:

- Prior to attendance at the building, all students, staff and visitors are to receive a confirmation letter/email that details:
 - All attendees are fully aware of parking arrangements and receive sufficient instruction to ensure parking compliance is maintained.
 - All attendees are fully informed of parking arrangements and restrictions at the site and within the nearby public parking area.
 - The promotion of carpooling and non-car based travel modes including information on public transport, bicycle racks and end of trip facilities.
- Provision of a Parking Manager (trained staff member) to ensure compliance with the Parking Management Plan.

The applicant also notes the following management measures in respect to the off-site bays at 81-91 Leake Street:

- Trainwest staff will unlock the gates to the car park at 7.45am, with the gates then being locked at 4.30pm.
- In the unlikely event that the DFES car park is unavailable, students will be emailed prior to attending and advised of limited parking availability. They will be encouraged to consider other options such as public transport and carpooling.

Should Council determine to approve the application, it is recommended that a condition be imposed to require the Parking Management Plan be amended to incorporate the following:

 The applicant is to provide an attachment of the confirmation letter/email sent to students and visitors prior to their attendance at the site, which is to include the following:

- Instructions for students and visitors who intend to drive to the facility to use onsite parking bays at 154 Epsom Avenue, or the parking bays at 81-91 Leake Street.
- Clear directional instructions, including a map, that shows the location of the parking bays at 81-91 Leake Street in relation to 154 Epsom Avenue.
- Information of the bicycle storage and end of trip facilities available onsite for use.
- Information on available public transport options.
- Under Section 10, provide instructions for the operator to confirm where students or visitors have parked upon their arrival, and request students relocate to onsite bays or bays at 81-91 Leake Street for the duration of their stay at the site.
- Delete Section 12, Point b) which refers to free public parking bays on Wright Street.
- Amend Section 16, Point g) to read: Students and staff will be encouraged and informed prior to attendance of the public transport options available.

In addition, a separate condition is recommended to require the implementation of the Parking Management Plan.

It is considered that the shared parking arrangement for off-site bays, Parking Management Plan, and recommended conditions establishes an appropriate framework for parking for the training centre.

However, it is important to acknowledge that this arrangement does not prevent users of the training centre from using nearby public bays. It is noted that when the matter was previously considered, one of the key concerns was that an increase in numbers would lead to nearby public bays being unreasonably relied on. Importantly, this view was formed when there was not a shared parking arrangement in place.

In the context of the current shared parking arrangement, Parking Management Plan and recommended conditions, it is considered that the public bays in Epsom Avenue will not be unreasonably relied on in lieu of dedicated training centre parking bays.

Amended Site Plan

The applicant has also applied to amend the approved site plan as follows:

• To reflect the existing onsite parking layout. This does not change the overall number of bays onsite but shifts the location of the accessible

parking bay from the front of the site to its existing central location, and reflects the concrete finish of the bays. Figure 3 shows an extract of the amended plan with changes clouded in red.

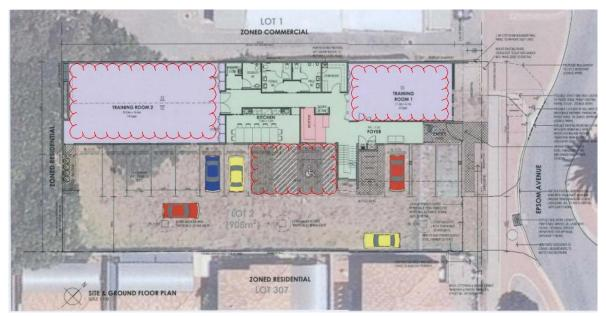


Figure 3 Extract of the amended plan with changes clouded in red.

• To remove the indicative seating plan from the floor plan, as the indicative seating plan reflected the 26 students that formed the basis of the original application.

In respect to the parking plan amendment, this is considered acceptable as it results in no changes to the overall number of bays and aligns with the approved building permit.

The removal of the indicative seating arrangement is also supported on the basis that maximum student numbers are more appropriately dealt with through a condition which provides greater clarity.

Conclusion

The proposal comprises of two components, being modifications to the site plan and an increase to student and staff in numbers.

The requested modifications to the site plan are minor in nature and are supported.

Regarding the requested increase in numbers, it is considered that the shared parking arrangement at 81-91 Leake Street, Parking Management Plan, and recommended conditions make the increase to nine staff and 48 students acceptable.

Based on the above, it is recommended that the proposal be approved subject to conditions.

Financial implications

There are no financial implications evident at this time.

Environmental implications

There are no environmental implications associated with this report.

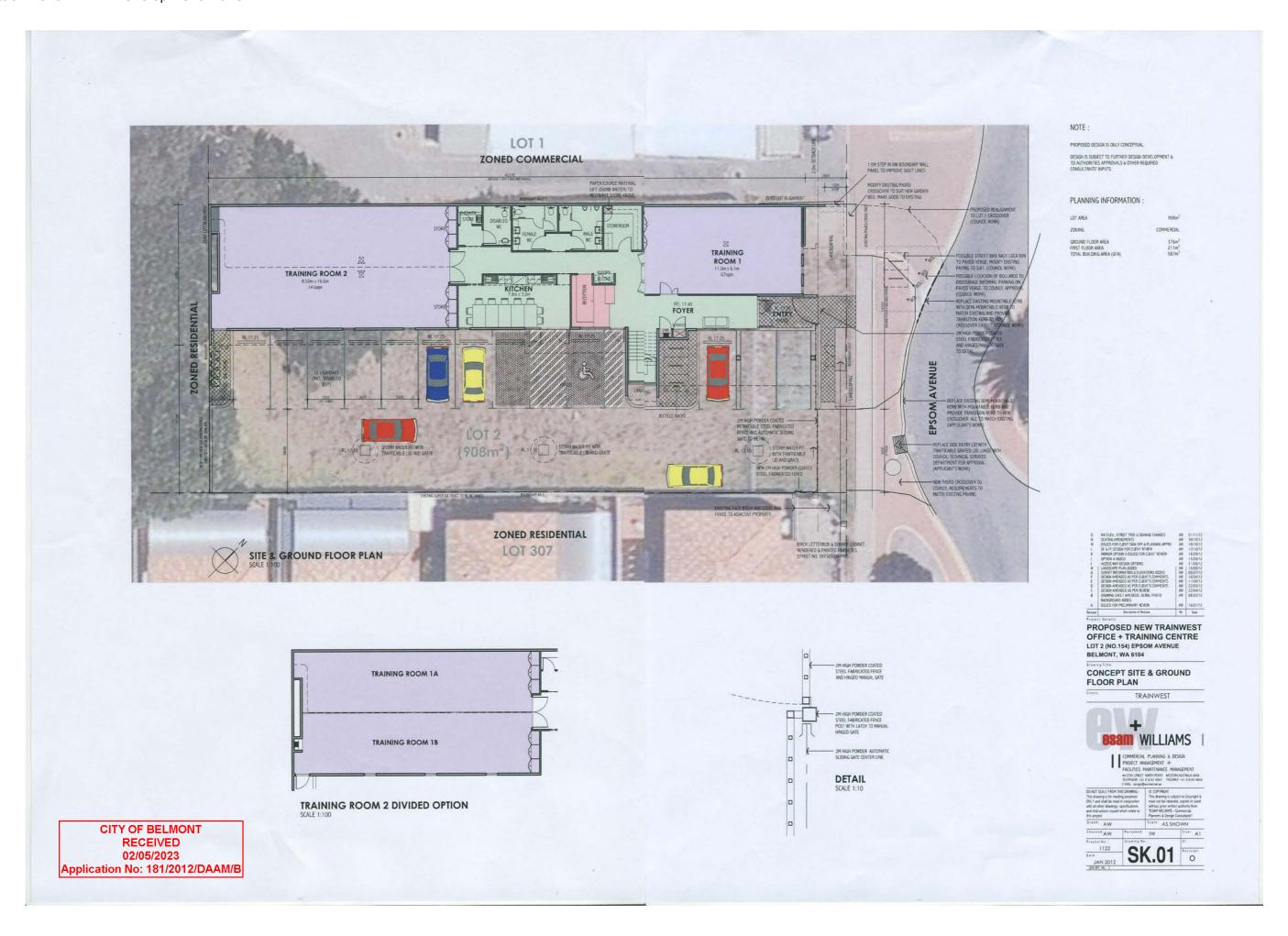
Social implications

There are no social implications associated with this report.

Attachment details

Attachment No and title

- 1. Development Plans [**12.1.1** 1 page]
- 2. Ordinary Council Meeting 22 August 2023 Minutes Confirmed [**12.1.2** 31 pages]
- 3. 181 2012 Approved Plans [**12.1.3** 3 pages]
- 4. 181 2012 DAAM A Approved Plans [**12.1.4** 3 pages]
- 5. Car Parking Licence Arrangement [**12.1.5** 4 pages]
- 6. Parking Management Plan [12.1.6 6 pages]



12.1 Amendment to Approval to Increase Student and Staff numbers at Educational Establishment - Lot 2 (154) Epsom Avenue, Belmont

Voting Requirement : Simple Majority

Subject Index : 115/001

Location/Property Index : Lot 2 (154) Epsom Avenue, Belmont

Application Index : 181/2012/DAAM/B

Disclosure of any Interest : Nil

Previous Items : OCM 25 October 2022 – Item 12.2 Petition – Epsom

Avenue Shopping Precinct – Parking Issues

Applicant : Rowe Group

Owner : A.M. Wragg and D. Munrowd-Harris
Responsible Division : Development and Communities

Council role

When Council determines an application/matter that directly affect a person's right and interests. The judicial character arises from the obligation to abide by the principles of natural justice. Examples of quasi-judicial authority include local planning

Quasi-Judicial applications, building licences, applications for other

permits/licences (eg under Health Act, Dog Act or Local Laws) and other decisions that may be appealable to the State

Administrative Tribunal.

Purpose of report

For Council to consider an amendment to Development Approval 181/2012 at Lot 2 (154) Epsom Avenue, Belmont. The original approval allowed for an 'Educational Establishment' with five staff and 26 students. The proposed changes include increasing to nine staff and 48 students, along with a site plan update (Attachment 12.1.3) to represent the current parking layout.

Summary and key issues

- The 'Educational Establishment' was originally granted Development Approval in 2012 (181/2012). This was based on five staff and 26 students using 12 onsite parking bays (inclusive of one accessible bay).
- The current application seeks to amend the approval by inserting a condition to increase the number of staff to nine and students to 48, and to update the site plan to represent the current parking layout.

City of Belmont | Ordinary Council Meeting - 22 August 2023 | 33

- The proposal was advertised for public comment, with six submissions received.
- The officer assessment has found that the onsite parking does not cater for the current staff and student numbers. Accordingly, there is a high level of use of public bays in Epsom Avenue.
- It is considered that the Parking Management Plan (Attachment 12.1.2) would not effectively facilitate parking for additional students or staff.
- It is recommended that Council approve the updated site plan that reflects the current parking layout and apply a condition restricting the facility to a maximum of 26 students and five staff.

Officer Recommendation

That Council approve planning application 181/2012/DAAM/B as detailed in plans dated 2 May 2023 submitted by Rowe Group on behalf of the owner A M Wragg and D T W Munrowd-Harris for the amendment of Development Application 181/2012 at Lot 2 (No 154) Epsom Avenue, Belmont subject to the following conditions:

 All conditions of the development approval 181/2012 and 181/2012/DAAM/A dated 22 November 2012 and 25 January 2013 are to be satisfied, with the exception of amended Condition 1 and new Conditions 8, 9 and 10 as follows.

Condition 1 is amended as follows:

Development/land use shall be in accordance with the attached approved plan(s) dated 22 November 2012 and amended plans dated 25 January 2013 and 2 May 2023, and subject to any modifications required as a consequence of any condition(s) of this approval. The endorsed plans shall not be modified or altered without the prior written approval of the City.

The addition of the following new conditions:

- 8. There shall be no more than 26 students and five staff on the site at any given time.
- Prior to commencement of the use, the landowner shall modify the Parking Management Plan to reflect that there shall be no more than 26 students and five staff on the site at any given time.
- 10. Prior to commencement of the use, the landowner shall implement the approved Parking Management Plan (as well as any subsequently updated and approved versions of the Parking Management Plan) to the satisfaction of the City.

Note:

Cr Davis put forward the following Procedural Motion, in accordance with sections 11.1(g) and 18.1 of the *City of Belmont Standing Orders Local Law 2017*.

Procedural Motion

Davis moved, Sekulla seconded

That the item be referred back to a Council briefing as per sections 11.1(g) and 18.1 of the Standing Orders.

Carried 6 votes to 1

For: Davis, Rossi, Ryan, Sekulla, Sessions and Wolff

Against: Carter

Reason

For the applicant to have discussions with Council officers and other parties in relation to parking and then to further brief Council in due course.

Location

The subject site is located on the south-western side of Epsom Avenue, and forms part of the Epsom Avenue Commercial Centre. Figure 1 shows the subject site outlined in red. The site is bounded by commercial land to the north-west, and residential land to the south-west and south-east.



Figure 1: Aerial showing the site outlined in red

Consultation

The application was advertised for a period of 14 days commencing 17 July 2023 and concluding 31 July 2023. Figure 2 shows the extent of advertising. Both owners and occupiers were included in the consultation process.



Figure 2: Image showing extent of advertising.

During the advertising period a total of six submissions were received, all objecting to the application. The issues raised in the objections include:

- Parking restrictions
- Parking of vehicles blocking private driveways
- Students occupying public bays and the consequent lack of availability of public bays.

The comments made in the submissions, together with the officer response are summarised and provided in Attachment 12.1.1.

Strategic Community Plan implications

In accordance with the 2020 – 2040 Strategic Community Plan:

Goal 5: Responsible Belmont

Strategy: 5.5 Engage and consult the community in decision-making

Strategy: 5.6 Deliver effective, fair and transparent leadership and decision-making, reflective of community needs and aspirations

Policy implications

There are no policy implications associated with this report.

Statutory environment

Local Planning Scheme No. 15

The proposal seeks an amendment to the development approval for an 'Education Establishment'. Local Planning Scheme No. 15 (LPS 15) provides the following definition for 'Education Establishment':

"Education Establishment means premises used for the purposes of education and includes a school, tertiary institution, business college, academy, or other education centre".

'Education Establishment' is listed as a 'D' use within the 'Commercial' zone, which the subject site is zoned. A 'D' use means that the use is not permitted unless the local government has exercised its discretion by granting Development Approval.

Local Planning Scheme No. 15 states that the objective of the 'Commercial' Zone is:

"The Town Centre and Commercial Zone is intended to provide for the retail commercial function and entertainment."

Clause 4.16 of LPS 15 contains the car parking requirements for uses. Clause 4.16.4 (1) states:

"(1) The number of spaces to be provided in respect of any particular site shall be determined by the local government, having regard to the nature of the use and

the known or likely volume of goods, materials or people moving to and from the site. Subject to any provision of the Scheme to the contrary the number of car parking spaces shall be in accordance with the requirements of Table 2."

Table 2 of LPS 15 applies the following car parking rate for 'Educational Establishments':

"Education Establishment (Other) – 1 space for every 4 students the establishment is designed to accommodate."

Planning and Development (Local Planning Schemes) Regulations 2015

The ability to amend an approval granted is outlined in *Planning and Development (Local Planning Schemes) Regulations 2015* (the Regulations). Schedule 2, Part 9, Clause 77 of the Regulations allows an applicant to seek amendments to an approved development.

Clause 77 (1) states the following:

- (1) An owner of land in respect of which development approval has been granted by the local government may make an application to the local government requesting the local government to do any or all of the following:
 - (a) To amend the approval so as to extend the period within which any development approved must be substantially commenced;
 - (b) To amend or delete any condition to which the approval is subject;
 - (c) To amend an aspect of the development approved which, if amended, would not substantially change the development approved;
 - (d) To cancel the approval.

Clause 77 (2) states:

- (2) An application under subclause (1)-
 - (a) is to be made in accordance with the requirements in Part 8 and dealt with under this Part as if it were an application for development approval; and
 - (b) may be made during or after the period within which the development approved must be substantially commenced.

As the amendment is to be dealt with under Part 8 of the Regulations, the matters listed under Clause 67 (2) of the Regulations are to be considered during the assessment of this application.

Clause 77 (4) states:

- (4) The local government may determine an application made under subclause (1) by-
 - (a) Approving the application without conditions; or
 - (b) Approving the application with conditions; or
 - (c) Refusing the application.

Schedule 2 Part 9 Clause 67(2) of the Planning Regulations states the matters to be considered by local government in determining a development application. In summary, the following matters are of particular relevance to this application:

- (a) The aims and provisions of this Scheme and any other local planning scheme operating within the Scheme area.
- (b) The requirements of orderly and proper planning.
- (m) The compatibility of the development with its setting including the compatibility of the development with the desired future character of its setting.
- (s) The adequacy of
 - i. The proposed means of access to and egress from the site; and
 - ii. Arrangements for the loading, unloading, manoeuvring and parking of vehicles.
- (w) The history of the site where the development is to be located;
- (x) The impact of the development on the community as a whole notwithstanding the impact of the development on particular individuals.
- (y) Any submissions received on the application.

Deemed Refusal

Under Clause 75 of the deemed provisions of the *Planning and Development (Local Planning Schemes) Regulations 2015*, an application is 'deemed to be refused' if it is not determined within a 60-day period.

The only exception is where there is a written agreement for a further time between the applicant and the City of Belmont. In this case, there is no written agreement for the statutory time period to be extended.

The deemed refusal date for this application passed on 1 July 2023 and the applicant already has deemed refusal rights.

Right of Review	
Is there a right of review? ☐ Yes ☐	No
The applicant/owner may make an application refusal to the State Administrative Tribunal (Development Act 2005. Applications for reversely Further information can be obtained from the	SAT) subject to Part 14 of the <i>Planning and</i> ew must be lodged with SAT within 28 days.

Background

Lodgement	2 May 2023	Use	D – Educational
Date:		Class:	Establishment
Lot Area:	911m ²	TPS	Commercial
		Zoning:	
Estimated	Nil	MRS:	Urban
Cost of			
Development:			

Existing Development and Approval Background

Development Approval (181/2012) for the 'Education Establishment' was issued in November 2012. An amendment was approved in May 2013 which included minor modifications to the building. The original and modified approved plans can be found in Attachments 12.1.4 and 12.1.5.

The site currently operates as a 'Trainwest' training facility. The approved facility is two stories in height and contains two training rooms and amenities on the ground floor, with offices and a meeting room on the first floor. There are 12 existing on site car parking spaces inclusive of once accessible bay.

This 2012 approval was based on the attendance figures put forward by the applicant at that time, which was five staff and 26 students. These attendance figures complied with the LPS 15 parking requirements of one bay per four students on the basis that there was five staff bays and seven student bays.

In July 2022, the City notified the operators of evidence that there were more than 26 students attending the premises. This meant that there was insufficient onsite parking to comply with the LPS 15 parking requirements.

In response, the training centre operator took steps to manage student numbers in response to the concerns raised. Continued monitoring of the situation indicates that the training centre now generally operates with a maximum of 26 students.

Public Parking in the Epsom Avenue Commercial Centre

When assessing this proposal, it is necessary to consider the parking context of the Epsom Avenue Commercial Centre. There are currently 59 public car parking bays adjacent to the Commercial Centre, within the Epsom Avenue road reserve.

In July 2022 Council received a petition from the community raising concerns about public parking availability and length of stay in the Epsom Avenue public carpark.

At the October 2022 Ordinary Council Meeting (OCM), Council resolved to install parking sensors and enforce parking time restrictions in the public parking bays within Epsom Avenue. These sensors have now been installed.

The parking time restrictions are as follows:

- Area A (25 bays total) 2hr limit;
- Area B (14 bays total) 1hr limit;
- Area C (20 bays total) no time restriction.

These parking restrictions are shown in Figure 3 below:



Figure 3: Image showing the existing public bays along Epsom Avenue

As some of the commercial properties at this Epsom Avenue Centre were historically developed with no onsite parking bays, the unrestricted bays (Area C) are intended to cater for this.

As part of the motion proposed by Councilors at the 25 October 2022 OCM (Item 12.2) and subsequently amended at the 27 June 2023 OCM (Item 13.2.2), officers have been tasked with evaluating the impact of the new parking restrictions. This review will take place three months after the installation of the parking sensors.

Parking arrangements for other sites in the Epsom Avenue Commercial Centre

Table 1 below summarises the current approvals of the commercial properties along Epsom Avenue, including the parking requirements and availability for each site.

Table 1: Summary of current approvals and required/provided parking					
Address/Site	Approved Land Use	LPS 15 Parking Requirement	Parking Availability Onsite		
Lot 88 (142) Epsom Ave, Belmont (BWS)	Liquor Store	Shop – 11.82 (12 bays required)	5 informal parking to rear of building		
Lot 85 (146) Epsom Ave, Belmont (Jacaranda Community Centre)	Community Purpose	Office - 8 bays required	Nil parking onsite		
Lot 86 (148) Epsom Ave, Belmont (Pharmacy 777)	Shop	Shop - 12 bays required	Nil parking onsite		
Lot 87 (150) Epsom Ave, Belmont (Super Deli)	Shop	Shop – 9 bays required	Nil parking onsite		
Lot 1 (152) Unit 1 Epsom Ave, Belmont (Epsom Fish and Chip)		Restaurant/ take- away – 3.4 (4) bays required	Allocated 3 bays onsite		
Lot 1 (152) Unit 2 Epsom Ave, Belmont (Barber Shop)	Shop	Shop – 3.4 (4) bays required	Allocated 3 bays onsite		
Lot 1 (152) Unit 3 Epsom Ave, Belmont (Office)	Office	Office - 9 bays required	Allocated 5 bays onsite		

It is noted that development at 146 and 148 Epsom Avenue have no onsite parking and were dealt with as follows.

146 Epsom Avenue

- Council approved a change of use of this property at the 22 February 2011 OCM (Item 12.6).
- This change of use was for a Community Purpose land use (Jacaranda Community Centre).
- To calculate the parking requirement in this application the Scheme parking rate for 'office' was used.
- Following this approach, it was considered that eight bays were required for the use. A study of the public parking was done during the assessment.
- It was considered that there was no change in the required number of parking bays from the past and proposed use, and the off-site parking bays were sufficient to cater for the use.

148 Epsom Avenue

• Council approved additions to the existing Pharmacy at this property at the 20 May 2008 OCM (Item 12.1.1).

- Site inspections showed that the requirement for parking within the off-site reciprocal
 use bays was at approximately 48.81% capacity. It was considered that a minimal
 increase in retail floor area will not significantly impact on the availability of parking for
 other businesses within the Epsom Avenue Commercial Centre.
- It was considered that the off-site parking bays were sufficient to cater for the use.

Report

To determine the appropriateness of the proposed increase to staff and student numbers, it is necessary to consider the following:

- The LPS 15 onsite parking requirements
- The suitability of off-site parking
- The appropriateness of management measures.

These matters are discussed under the relevant headings below.

Local Planning Scheme No 15 Onsite Parking Requirements

While the applicant asserts compliance with the LPS 15 parking requirements in their proposal, a more comprehensive review is necessary. This review should not only focus on conformity to LPS 15 parking standards, but also assess the overall suitability of parking for the subject use in the context of the locality. This includes examining the site's history, specifically the existing operations based on the 2012 application, and the actual parking needs for the proposed use.

Table 2 of LPS 15 categorises the 'Education Establishment' land use into several subcategories. The current use falls into the 'Education Establishment – Other' category, which requires one bay per four students. It is noted that this rate does not have specific requirements for staff parking. The applicant submits that based on the existing 12 onsite bays, the proposed 48 students is compliant with the Scheme's standard. While this may be the case, it is necessary to consider the actual parking demands for this specific use and the adequacy of parking bays to cater for it. As an amendment application there is the benefit of assessing actual operations at the subject property.

The City undertook parking observations over a three week period (from 3 July 2023 – 24 July 2023). The following was observed:

- Officers attended the site on nine mornings over the three-week period at 8.00am.
- At 154 Epsom Avenue, all 11 onsite bays were occupied consistently, in addition to a couple of cars informally parking within the driveway.
- An average of two students parked within the 1 hour or 2 hour bays public bays.
- An average of 10 students parked within the 14 unrestricted public bays.

- Staff attending the education establishment also park to the rear of 152 Epsom Avenue.
- On eight out of the nine days of observation it was noted that all unrestricted bays were occupied before 8.18am.
- All unrestricted bays were occupied by 8.47am at the latest among the days officers attended the site.
- On average over the nine days, 26 parked vehicles per day were associated with people attending the education establishment at 154 Epsom Avenue.

Based on the above, it is considered that the Table 2 parking standards of LPS 15 do not reflect the parking needs for the land use at the subject property. It is considered that the observations form the appropriate basis for this assessment. It demonstrated that the onsite bays were fully used, and that there is an unreasonably high dependency on public parking bays. Accordingly, the onsite parking for the use is considered inadequate to cater for an increase in students.

Suitability of Off-Site Parking

It is acknowledged that the Epsom Avenue bays are public bays and can be used by students. As shown by the above observations, the current operation already relies heavily on the use of public bays to meet its parking needs.

When assessing the appropriateness of using public bays, it is necessary to consider how students use them. Unlike other short visit uses in the precinct (i.e. shop/retail type uses), students will typically use bays for an extended time. In the context of the Epsom Avenue bays, this is an issue, as there is only a small number of bays (14 of 59) that allow parking longer than two hours.

It is necessary to acknowledge that there are some uses in the Centre that have no onsite bays and also rely on public bays. However, the current student demand for unrestricted public bays consistently exceeds the reasonable use of these spaces compared to the other properties.

Based on the observations of parking, increasing student and staff numbers would exacerbate unreasonable use of public bays, and is not equitable in the context of the precinct. Accordingly, the off-site parking for the use is not considered adequate to cater for an increase in students or staff.

Parking Management Plan

Consideration needs to be given to whether parking demand can be managed to the extent that an increase in students and staff is acceptable.

The applicant has provided a Parking Management Plan as part of their application (Attachment 12.1.2). The Management Plan aims to encourage students to utilise public transport, carpooling and non-car transport options and will inform attendees to the site of the parking restrictions and options before they attend the site.

The continual changeover of students from course to course undermines the effective implementation of standing parking management measures. Moreover, the management plan lacks clear implementation strategies to require compliance by students and staff, which casts doubt over its effectiveness. While a Parking Management Plan may assist, it is doubted that the plan will reduce parking demand to an acceptable level to justify the requested increase in student and staff numbers.

However, given the findings in respect to parking availability and usage for the current student and staff numbers, it is considered necessary for the Parking Management Plan to be implemented, irrespective of any increase in numbers.

Amended Site Plan

The applicant has also applied to amend the approved site plan. This amendment seeks the following:

• To reflect the existing onsite parking layout. This does not change the overall number of bays onsite, but shifts the location of the accessible parking bay from the front of the site to its existing central location, and reflects the concrete finish of the bays. Figure 4 shows an extract of the amended plan with changes annotated in red.



Figure 4 Extract of the amended plan with changes annotated in red

• To remove the indicative seating plan from the floor plan. This appears to be on the basis that the indicative seating plan reflected the 26 students that formed the basis of the original application.

In respect to the parking plan amendment, this is considered acceptable as it results in no changes to the overall number of bays and aligns with the approved building permit.

The removal of the indicative seating arrangement can also be supported. This is on the basis that maximum student numbers are more appropriately dealt with through a condition which provides greater clarity.

Recommended Approach

Based on the above findings, the following is considered appropriate:

- The revised site plan reflecting the existing on-site parking arrangements be approved.
- The applicant has requested a condition to accommodate an increase to 48 students and nine staff while providing clarity regarding the maximum number of people at the site. However, considering the findings on parking availability and usage, it is deemed appropriate for the condition to reflect no more than 26 students and five staff at any one time which is consistent with the original approval.
- Given the findings with respect to parking availability and usage for the current numbers, it is considered appropriate for the submitted Parking Management Plan to be implemented. This will require modification to reflect the limit on student and staff numbers.
- It is acknowledged that a review of the parking controls implemented on the Epsom Avenue public bays is due three months after the sensor commencing operation. It is noted that further controls to ensure equitable use of the public bays may be necessary as a result of the review.

Conclusion

As outlined in this report, based on the parking assessment and observations of the current parking demand at the training facility, it is deemed appropriate to apply a condition to limit the use to 26 students and five staff.

The revised site plan with amended parking layout that is reflective of the existing parking arrangement onsite is supported.

On this basis, it is recommended to approve the amended Development Application subject to conditions.

Financial implications

There are no financial implications evident at this time.

Environmental implications

There are no environmental implications associated with this report.

Social implications

There are no social implications associated with this report.

Attachment details

Attachment No and title

- Submission Table [12.1.1 5 pages]
- Parking Management Plan [12.1.2 4 pages] 2.
- 3.
- Development Plans [12.1.3 1 page] 181/2012 Approved Plans [12.1.4 3 pages] 4.
- 5. 181/2012/DAAM/B Approved Plans [12.1.5 - 3 pages]

Attachment 12.1.1 Submission Table

CITY OF BELMONT SCHEDULE OF SUBMISSIONS

Application Number: 181/2012/DAAM/B
Development Description: Amendment to Approval

Address of Development: 154 Epsom Avenue BELMONT 6104 (Lot 2 PL 5283)

No.	Name and Address	Description of Affected Property, Lot No., Street, etc.	Resume of Submission	Council Recommendation
1.	B. Wilkinson – 13 Moreing Street, Ascot	130 Epsom Avenue, Belomnt	Objection - 1. As the owner of 130 Epsom Ave I am totally against this application gaining approval, due to parking issues in the precinct. 2. The City has tried to alleviate this problem by brining in sensored parking which has only shifted the problem elsewhere as they are now parking on peoples front verge. To approve this application it will only exasperate the parking issue	1. The current parking issues at the Epsom Avenue commercial centre public bays cannot be resolved as part of this development application. However, as per Clause 67 (2) (s) and (w) of the Deemed Provisions, the adequacy of parking and the history of the site where the development is to be located are relevant matters to be considered. It is noted that separately to this application At the October 2022 OCM Council resolved to install parking sensors and enforce parking time restrictions in the public parking bays within Epsom Avenue. These sensors have now been installed. As part of the motion put forward by Councillors at the June 2023 OCM, officers will be undertaking a review of the current parking controls and impact of the newly installed system three months after their install. 2. An assessment of this application against; the LPS 15 Car Parking provisions; the suitability of the current off-site public parking in the Epsom Ave commercial centre; and the parking management plan proposed; has been undertaken during the assessment of this application. Through the above assessment the City has determined that Conditioning a maximum of 26 students and 9 staff is appropriate for the site.
2.	M. Celin – 146 Epsom Ave, Belmont	146 Epsom Ave, Belmont	Objection – 1. Unable to park to stay long enough for interviews.	The issues with the availabilities of public bays at the Epsom Avenue commercial centre are subject to a separate investigation referred to above.

Attachment 12.1.2 Ordinary Council Meeting 22 August 2023 Minutes Confirmed

Attachment 12.1.1 Submission Table

3.	B. Campbell - Unit 5/5 Edwards	Unit 5/5 Edwards Crescent, Redcliff	Objection -	
3.	Crescent, Redcliff	Unit 5/5 Edwards Crescent, Redcini	One of the problems is the marked parking bays on Edwards crescent. People park over the driveway including trainswest very often. I am hoping that a no stopping line an notification letters 'no stopping or parking over the driveway' please. I continue to get stuck in or can't access the driveway to my unit 5 number 5 edwards crescent Redcliffe. I do attend many hospital an doctors appointments regularly. I am late because of people parking over the driveway would	 The issue with parking of vehicles blocking a private driveway is a matter that cannot be addressed within the proposed development application. Issues with parking are best directed to Rangers to investigate. As there will be a review of the public bays within the Epsom Avenue commercial centre area, including a revision of line markings and parking signage can be captured to reduce parking conflicts with private driveways.
			contribute some of the cost thankyou	

Attachment 12.1.1 Submission Table

_	I Fitnesseld DO DOV 140	44C France Ave Delmont	Objection
4.	L. Fitzgerald – PO BOX 142 Cloverdale 6985	146 Epsom Ave Belmont	Ne have had an issue with parking ever since the training centre had permission to build without community consultation. The original approval (181/2012) for the education establishment use and included 5 staff and 2 students.
			In an email from council I was originally told that at the time "the required number of bays for the training centre was denied from the City's Local Planning Scheme No 15 (LPS 15) "The proposal was assessed as being compliant and approved accordingly. However, this compliance with the requirements of LPS 15 was on the provision that the number of students at the facility was limited." At the time we were told they had adequate parking on their premises for 20 students. It seems they already have 26 + 5 staff. They were never assessed as using the car park across the road and telling their participants to get there close to 7.30am to ensure an all day park, nor was the community consulted. 2. Under your ruling I was told there would be more people per car than the 1 which is currently happening. I was also told there would be a review soon as it wasn't feasible to believe people share the car that was over 2 years ago. We have tried to work with them on ways of not having so many participants park. We suggest companies car pool, companies hire a taxi van. We also suggested some of the training could be done at the companies as many come from the same company. At one stage there was even a suggestion that they were moving to a more suitable place. However, now from the invitation to comment we find that potentially they could will need parking for 57 people. In fact you might as well allocate the whole car park and side street to them.
			 3. They are going to continually get there early to get the all day parks. We cant do that as my staff have children to get to school and so do clients. Even our work car which we share has to be continually moved as we need it for client home visits, meetings at child pick up, police, justice, health etc with clients. In the proposal "Availability of Public Parking" I am sure it should not be for training students to come early and use the unrestricted parking at the detriment of all other people being the area. 3. The availability of public parking formed part of the assessment of this application. The assessment of this application are parking counts and observations have bee taken into consideration to determine the suability of the proposed increase at the training facility.

Attachment 12.1.1 Submission Table

4. We have photo's to prove that most bays previously were used for more than 2 hours. Our Social Isolation free Belmont activities are for 2 hours and with times to start it is up to 2.5 hours. Some with free lunch are 3 hours. These are for the city of Selmont social isolated or low income as a free service and should not be seen as tittle significant with the training centre having first period point on the seen as tittle significant with the training centre having first period to the seen as tittle significant with the training centre having first period to the seen as tittle significant with the training centre having first period to the seen as tittle significant with the training centre student that was incorrect. 5. Public Transport Option Students still park and the link was open. Our clients often have limited mobility, children in the City of Belimont who have parents or granters or granters get them to school. The Train is not an option for Rivervale, Kewdale, Cloverdale and other Observation of a school first. We have yet to see a training centre student utilise a bike Therefore none of the public day were a special to a special on at a separate matter being delt was by council in the public parking bays within Epsom Aven These sensors have now been installed. As part the motion put forward by Councilions at the outside the public parking bays within Epsom Aven These sensors have now been installed. As part the motion put forward by a depart of the new the current parking controls and impact of the new installed system three months after their install. 5. R. Wilkinson – 2/112 Belgravia St, Belmont 5. R. Wilkinson – 2/112 Belgravia St, Belmont 6. Refer to point 3 and 4 of this submission. 6. Refer to point 3 and 4 of this submission. 7. Refer to the Council Report for the assessment the suitability for an increase of student and st or public array parking in the vicinity. 8. It is noted, that there will be a review of the public array parking in the vicinity. 9. It have talked to other sho
owners at a disadvantage, due to their customers not being able to find easily accessible parking, not to mention becoming a traffic hazard. 3. It is acknowledged that the Epsom Avenue bays a public bays and can be used by students. Duri observations of the current operation it acknowledged that the use already relies heavily the use of public bays to meet its parking demand. Refer to the Council Report for the assessment the suitability for an increase of student and strumbers.

Attachment 12.1.2 Ordinary Council Meeting 22 August 2023 Minutes Confirmed

Attachment 12.1.1 Submission Table

6.	D. Bui – 148 Epsom Ave, Belmont	148 Epsom Ave, Belmont	1	I would like to comment on the application for 154	1.	Noted, refer to the Officers recommendation
٥.	B. Bui - 140 Epsoin Ave, Beimont	140 Epsoni Ave, Beilliont	ļ '·	Epsom Avenue Belmont (LOT 2 PL 5283) to increase	٠.	where an assessment of the suitability of
				its maximum capacity and the impact it will therefore		applying the LPS 15 car parking requirements.
				have on the parking availability around the Epsom Ave		applying the LF3 13 car parking requirements.
				Shopping Precinct. I understand that there are 12	2.	Refer to the Council Report for the assessment
				parking bays on site reserved for their staff and	۷.	of the suitability for an increase of student and
				students only, and this according to the council's LPS		staff numbers.
				15, does allow the requested increase to 48 students		Stall Hullibers.
				to be present on site at any given time.		The parking restrictions of the public bays at
				to be present on site at any given time.		Epsom Avenue commercial centre do not form
				However, the reason for our comment on this		part of this application and are a separate
				application is that realistically, the increased allowable		matter being delt with by council.
				capacity means there will be less available parking		matter being deit with by council.
				bays around the precinct.	•	Noted, refer to the Officers recommendation
				bays around the precinct.	3.	
			2.	It is my understanding that students and staff are often		where an assessment of the suitability of applying the LPS 15 car parking requirements.
			۷.	required to stay on site for the training for longer than 2		applying the LFS 15 car parking requirements.
				hours. There are only 14 bays that currently do not		
				have any sensors installed or time restrictions in the		
				Epsom Ave shopping precinct (and 6 bays on Edwards		
				Cresent) so with an increased capacity of 48 students,		
				this means these unrestricted bays are taken up most of the time.		
				or the time.		
				The implications for this is my staff are unable to then		
				find parking in an unrestricted parking bay for the		
				duration of their 8-10 hour shifts. With the nature of the		
				work we do, it unfortunately disrupts our ability to		
				provide optimal patient care if we then need to move		
				our cars every 2 hours, particularly if we are in the		
				middle of a consult. Being a Pharmacist myself, The		
				Pharmacy Board of Australia legally requires me to be		
				present in the store at all times so I physically can not		
				leave to move my car on the days the unrestricted		
				parking bays are taken up. There is no access to		
				parking behind our building.		
1				parking borning our building.		
1			3.	While we are not looking to dispute the application per		
				se, we are hoping to bring to the council's attention the		
				current problems we are facing with the parking		
				availability and the flow on effect this application will		
				have in further compounding the parking issues we are		
				already facing.		
				alitauy lauliig.		

2023

Parking Management Plan



154 Epsom Ave, Belmont

CITY OF BELMONT RECEIVED 02/05/2023 Application No: 181/2012/DAAM/B

1. Introduction

This Parking Management Plan (PMP)has been prepared by the owners of No.154 Epsom Avenue, Belmont in support of the operation of Trainwest at the property.

2. Purpose

The purpose of this PMP is to detail how the owners and the tenants will manage vehicle parking associated with the operation of Trainwest from the site. It is prepared in support of an application seeking approval to a maximum of 48 students at the site.

3. Scope

The PMP applies to all staff, students and visitors of Trainwest (current tenant) that enter the building. The requirements of this PMP shall be complied with at all times.

4. Parking Management Objectives

- To the extent possible ensure staff, students and visitors use the allocated car parking bays onsite and limit the usage of public car parking bays.
- No parking in the bays adjacent commercial premises.
- > Provide a safe environment for all road users, pedestrians and cyclists.
- Minimise negative impacts to the local community.
- Provide details on how ongoing compliance will be achieved.

5. Responsibilities

The tenants will ensure that all staff, students and visitors are made aware of the PMP by providing sufficient information and instruction prior to attending the building.

6. Site Information

The site at No.154 Epsom Avenue is approved by the City of Belmont for use as an 'Educational Establishment'.

The property comprises of a two storey 580 square metre building on a site area of 911 square metres with building completed in April 2015.

7. Parking Availability

- No.154 Epsom Avenue incorporates parking for 12 vehicles plus one ambulant car bay;
- b) The Public Car park across the road from the building has unrestricted parking for 19 vehicles and soon to be introduced restricted (2 hour) parking for an additional 19 vehicles.
- c) Provision of over 500 parking bays within the Public Car Parking at Redcliffe Train Station (subject to a fee of \$2 per 24 hour period). Availability of Transperth bus services connecting the Train Station with Trainwest is detailed at Section 14 below.

8. Hours of Operation

- a) The Building currently operates Monday to Friday from 8:30am to 4pm. It is closed on weekends, public holidays and 2 weeks over the Christmas break.
- b) Training courses are held from 8:30am-4pm Monday to Friday

9. Number of people generally utilising the building

- Subject to approval being obtained from the City, a total of 48 students would attend the site for scheduled classes within the premises;
- Educational services are also provided to clients external to the building and via eLearning.

CITY OF BELMONT RECEIVED 02/05/2023 Application No: 181/2012/DAAM/B 1 | Page

10. Management of Parking

Prior to attendance at the building all students, staff and visitors will receive a confirmation letter/email and Student Information Handbook (as applicable) to ensure the following:

- > Staff and visitors are fully aware of parking arrangements and receive sufficient instruction to ensure parking compliance is maintained.
- > Students are fully informed of parking arrangements and restrictions at the building and across the road in the public car parking area.
- The promotion of carpooling and non-car-based travel modes including information on Public Transport, availability of bike racks and showering facilities. In respect to public transport this will include parking availability at the nearby Redcliffe Station as well as bus timetables travelling from Redcliffe Station to 154 Epsom Ave.
- Provision of a parking manager (trained staff member) to ensure parking compliance.

11. Disabled Parking

- a) One disabled parking bay is allocated on the site. This is clearly marked in accordance with the Australian Standards Use. Use of this bay is prohibited without a disability permit or without prior approval from the tenant under exceptional circumstances.
- Students are asked to nominate prior to enrolment any disabilities that will require them to use this parking bay.

12. Street and Free Parking

- a) There is restricted (1 hour) parking bays directly in front of other commercial buildings adjacent to the Trainwest building. Students and visitors will be advised prior to attendance at the building that these bays are strictly not to be used. The student confirmation letter and Student Information Handbook which is provided prior to attendance currently contains this information.
- b) Other City of Belmont free parking options in near vicinity, for example the carpark opposite the Tavern on Wright Street to also be included as part of the information.

13. Bicycle Parking

- a) Six bicycle racks will be provided on the site.
- b) Students will be advised of their availability and associated end of trip facilities within the Student Information Handbook.

14. Public Transport Access

- a) The building is located approximately 10 metres to a Transperth bus stop on Epsom Ave which is serviced by Bus Route 39 and Bus Route 935.
- Bus route 39 leaves approximately every 30 minutes from Elizabeth Quay with stops on Epsom Ave on route to Redcliffe Train Station;
- Bus Route 935 leaves approximately every 15 minutes from Kings Park with stops on Epsom Avenue on route to Redcliffe Train Station. Reverse journeys are also scheduled with both Bus Routes;
- d) In both instances, the journey by Transperth bus between Trainwest and the Train Station is approximately 6 minutes;
- e) Links to access these timetables will be provided to students, visitors, and staff prior to attending the building.
- f) Redcliffe Train Station is just over 2kms from the building and forms a bus/train interchange with timetables to optimise travel times. There are over 500 parking bays available with a charge of \$2.00 per 24-hour period.
- g) Students and staff will be encouraged and informed prior to attendance to utilise this parking.

CITY OF BELMONT RECEIVED 02/05/2023 Application No: 181/2012/DAAM/B 2 | Page

15. Parking Management personnel

The owners of the building will work with the Tenant to ensure all staff are aware of their responsibilities, appropriately trained and receive sufficient instruction to ensure the requirements of the PMP is undertaken and complied with.

16. Communicating with community

- a) The owners and tenants will provide the appropriate level of communication with the local commercial premises to ensure the PMP is implemented and share understanding of our commitment and support of their business by implementing a strong PMP to ensure no vehicles utilise the 2-hour parking bays within the Epsom Avenue public parking area.
- b) The local commercial businesses will be encouraged to communicate with the Tenants and Owners of any concerns they may have in relation to parking.

17. Monitoring, Measurement and Review

The owners and tenants will ensure the Parking Management Plan is implemented and evaluated for effectiveness. Consistent monitoring and review is required as part of a continuous improvement approach to ensure the PMPs continuing suitability, adequacy and effectiveness.

18. Feedback and Review

All comments and complaints regarding the management, implementation and operation of the PMP shall be recorded and will be used during the PMP review. All feedback will be reviewed and implemented as a variation to the PMP as required.

A review of the PMP will be undertaken by the owners within 6 months of implementation taking into consideration feedback from students, staff, local commercial businesses, neighbours, residents and the City of Belmont.

Contact Details

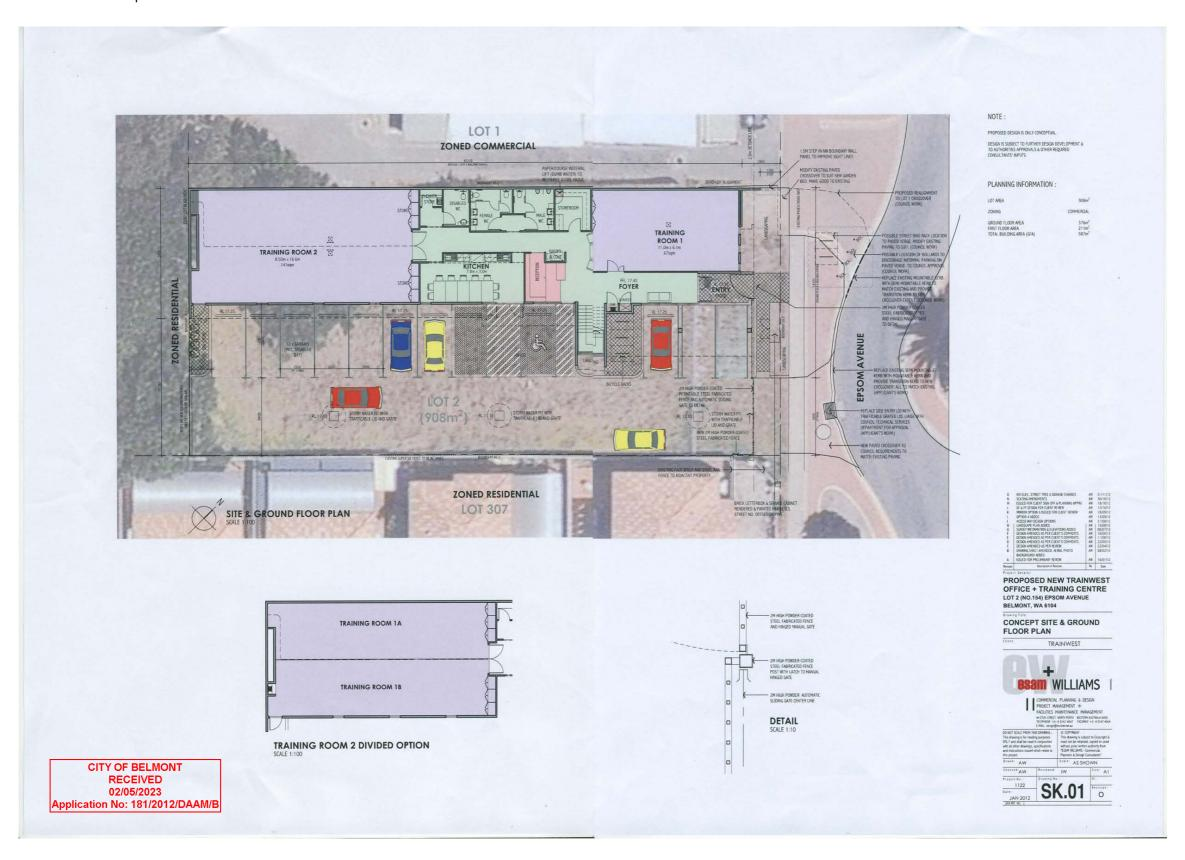
Ann Marie Wragg 0404002266 annmarie@wragg.com.au

David Munrowd-Harris 0439 991650 David.Munrowd-Harris@Perthairport.com.au

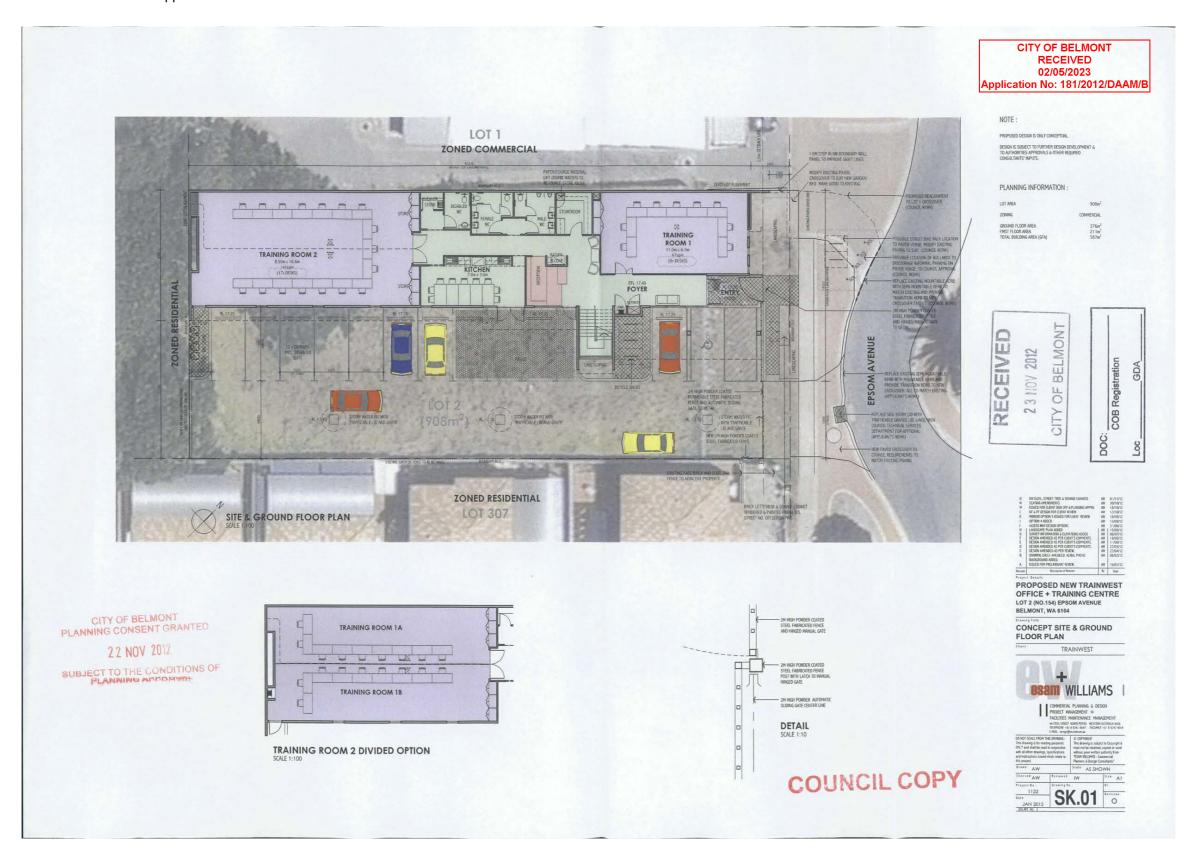
The owners will provide a copy of the PMP to all tenants and business owners in the precinct.

CITY OF BELMONT RECEIVED 02/05/2023 Application No: 181/2012/DAAM/B 3 | Page

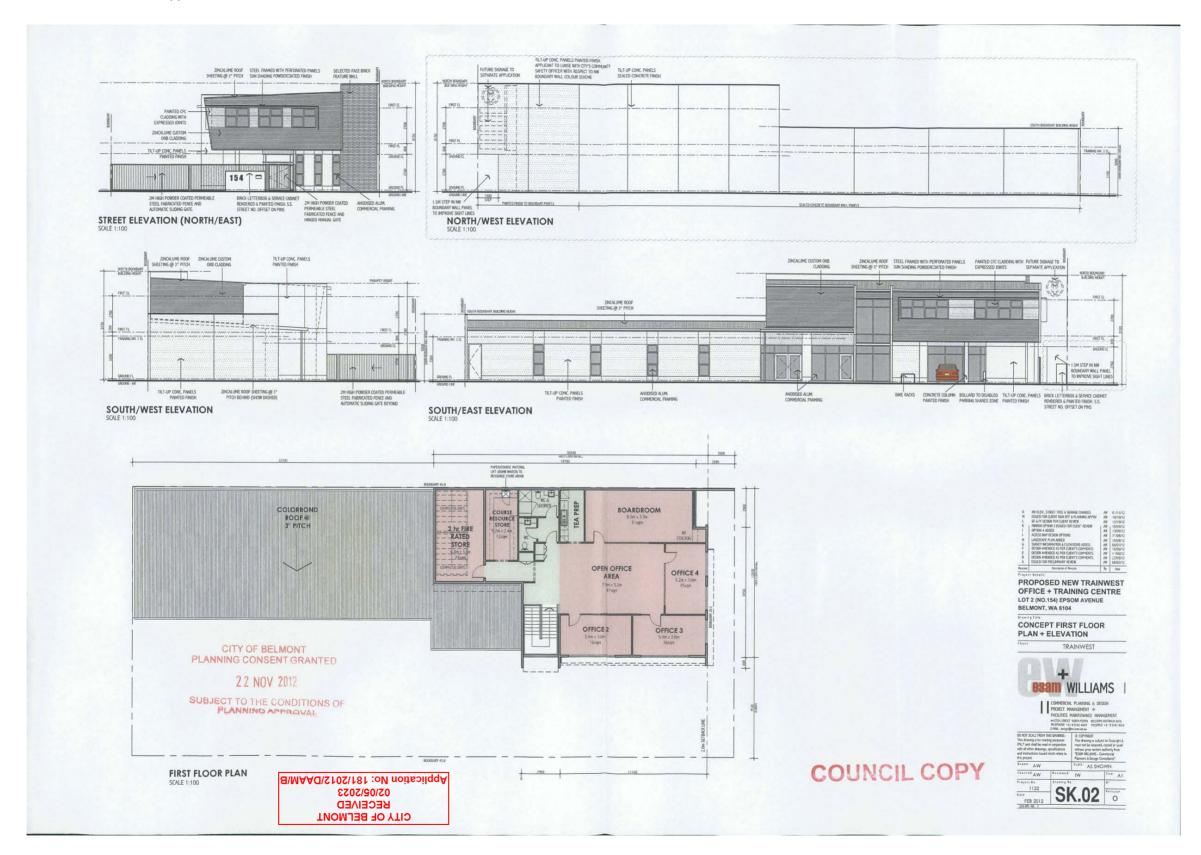
Attachment 12.1.3 Development Plans



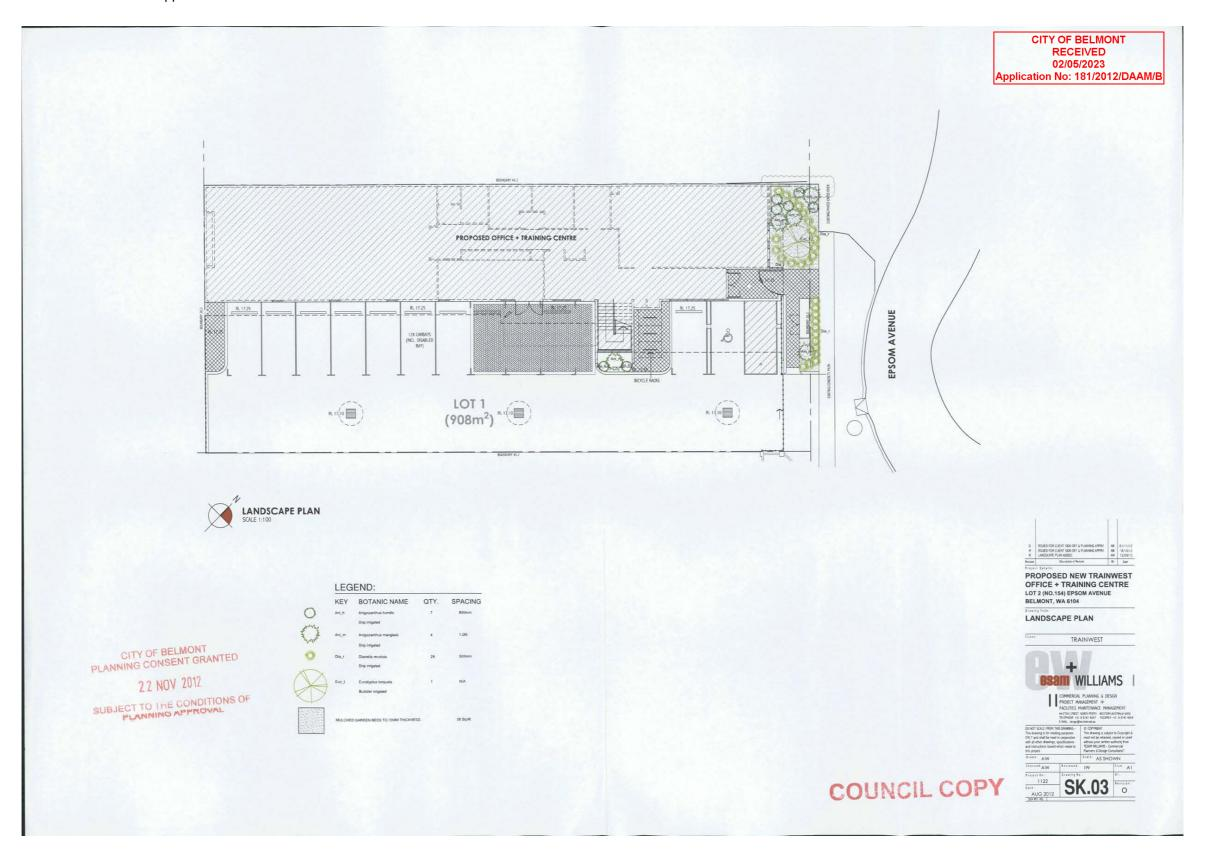
Attachment 12.1.4 181/2012 Approved Plans

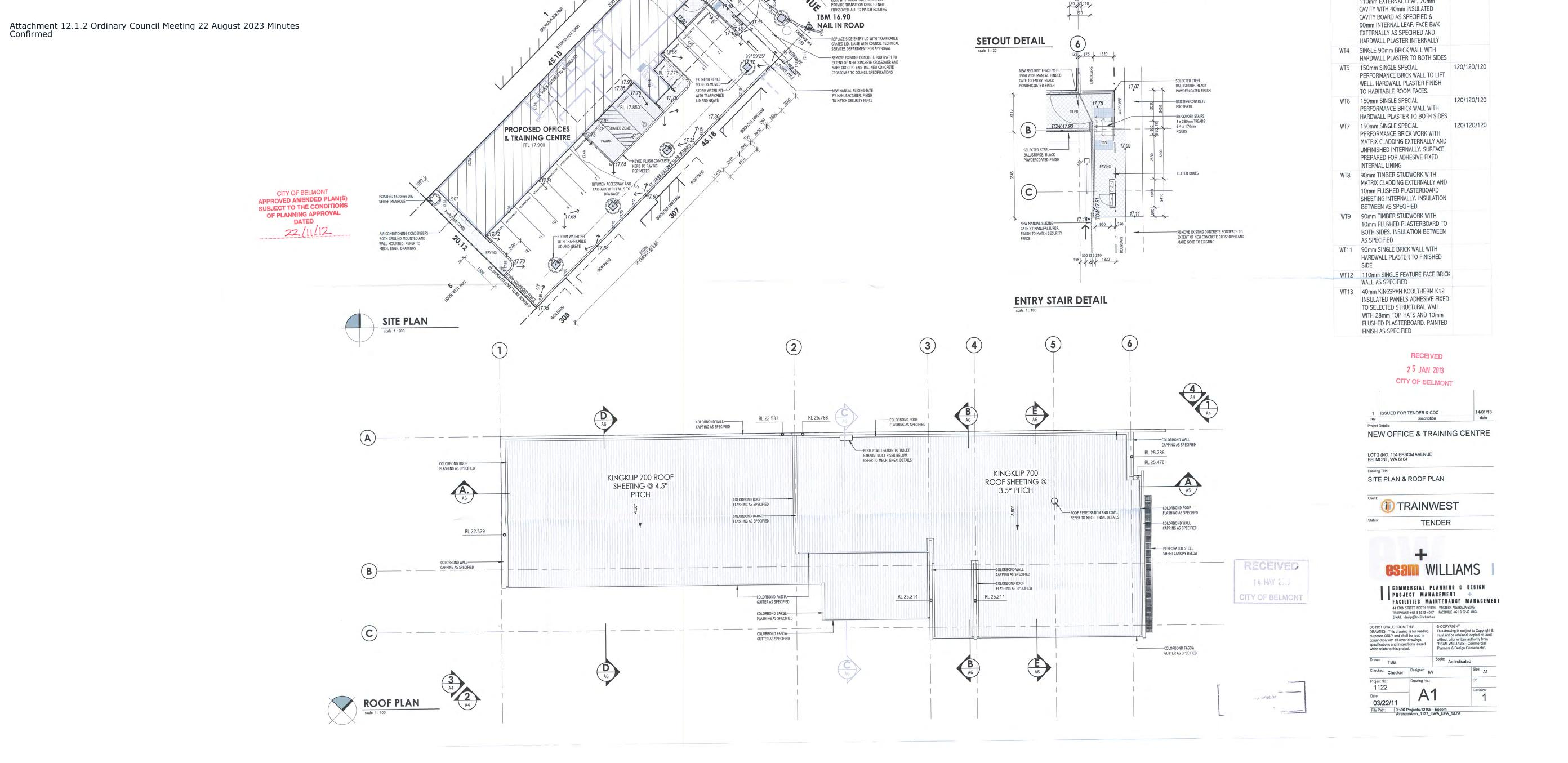


Attachment 12.1.4 181/2012 Approved Plans



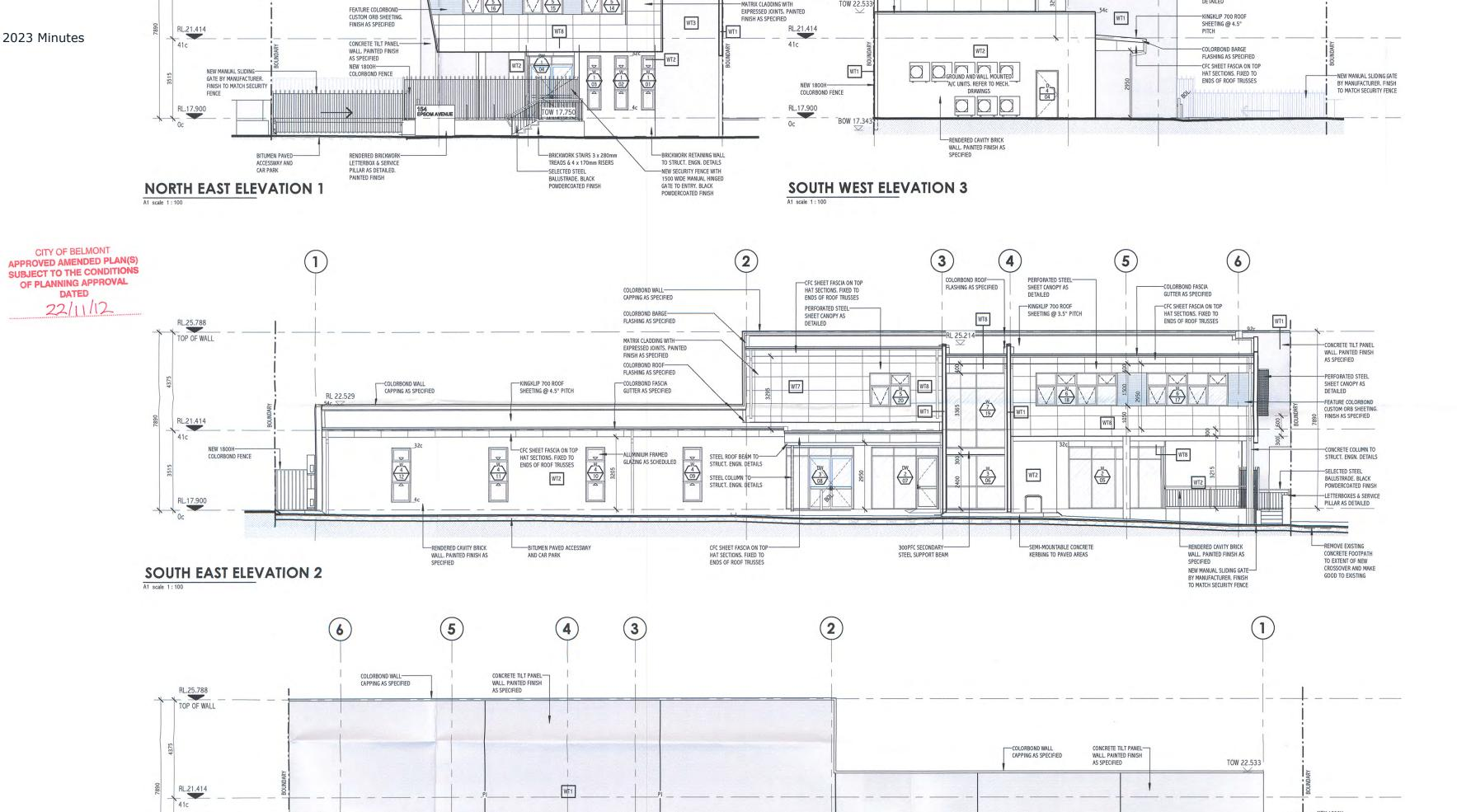
Attachment 12.1.4 181/2012 Approved Plans





Ordinary Council Meeting Tuesday 28 May 2024 SELECTED STEEL— BALUSTRADE, BLACK POWDERCOATED FINISH

NORTH WEST ELEVATION 4



Project Details:

NEW OFFICE & TRAINING CENTRE

LOT 2 (NO. 154 EPSOM AVENUE BELMONT, WA 6104

Drawing Title:
ELEVATIONS

Client:
TRAINWEST

Status:
TENDER

COMMERCIAL PLANNING & DESIGN PROJECT MANAGEMENT
44 ETON STREET NORTH PERTH
45 E-MAIL: design@ew.iinet.net.au

DO NOT SCALE FROM THIS
DRAWING - This drawing is for reading purposes ONLY and shall be read in conjunction with all other drawings, specifications and instructions issued which relate to this project.

Drawn:
TBB

Checked:
Checker
Designer:
IW
Size:
A1

Project No.:
1122
Date:

Drawing No.:
Crevision:
14/01/13
date
14/01/14
14/01/13
14/01/14
14/01/14
14/01/14
14/01/14
14/01/14
14/01/14
14/01/14
14/01/14
14/01/14
14/01/14
14/01/14
14/01/14
14/01/14
14/01/14
14/01/14
14/01/14
14/01/14
14/01/14
14/01/14
14/01/14
14/01/14
14/01/14
14/01/14
14/01/14
14/01/14
14/01/14
14/01/14
14/01/14
14/01/14
14/01/14
14/01/14
14/01/

10/05/11

110mm EXTERNAL LEAF, 70mm

CAVITY WITH 40mm INSULATED CAVITY BOARD AS SPECIFIED &

90mm INTERNAL LEAF. FACE BWK

EXTERNALLY AS SPECIFIED AND

HARDWALL PLASTER INTERNALLY

HARDWALL PLASTER TO BOTH SIDES

PERFORMANCE BRICK WALL TO LIFT WELL. HARDWALL PLASTER FINISH TO HABITABLE ROOM FACES.

PERFORMANCE BRICK WALL WITH

HARDWALL PLASTER TO BOTH SIDES

PERFORMANCE BRICK WORK WITH MATRIX CLADDING EXTERNALLY AND UNFINISHED INTERNALLY. SURFACE PREPARED FOR ADHESIVE FIXED

MATRIX CLADDING EXTERNALLY AND

10mm FLUSHED PLASTERBOARD

SHEETING INTERNALLY, INSULATION

10mm FLUSHED PLASTERBOARD TO BOTH SIDES. INSULATION BETWEEN

HARDWALL PLASTER TO FINISHED

INSULATED PANELS ADHESIVE FIXED

TO SELECTED STRUCTURAL WALL

WITH 28mm TOP HATS AND 10mm

FLUSHED PLASTERBOARD. PAINTED

RECEIVED 2 5 JAN 2013

CITY OF BELMONT

WT4 SINGLE 90mm BRICK WALL WITH

WT5 150mm SINGLE SPECIAL

WT6 150mm SINGLE SPECIAL

WT7 150mm SINGLE SPECIAL

INTERNAL LINING

WT8 90mm TIMBER STUDWORK WITH

BETWEEN AS SPECIFIED

WT9 90mm TIMBER STUDWORK WITH

WT11 90mm SINGLE BRICK WALL WITH

FINISH AS SPECIFIED

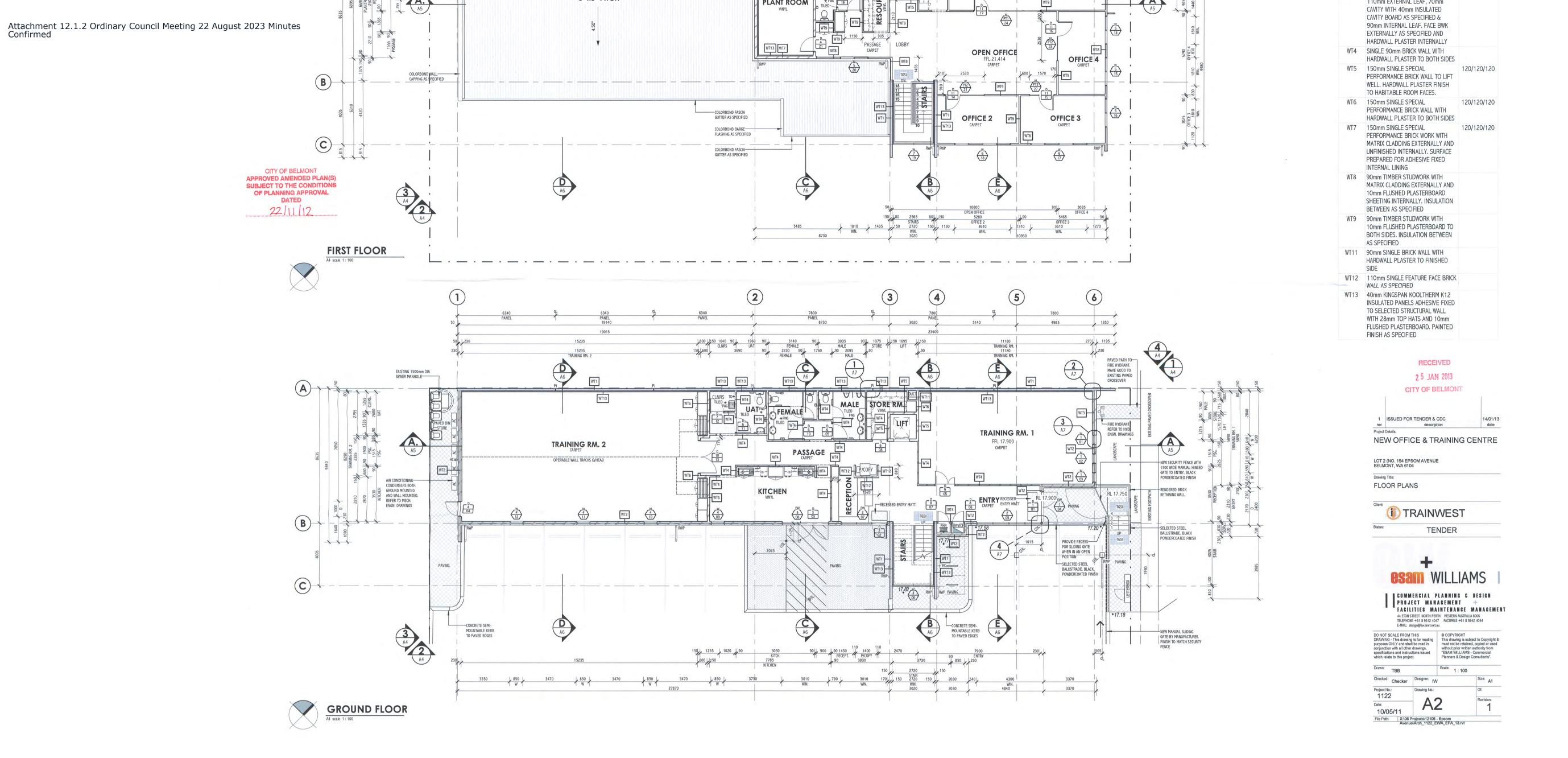
WT12 110mm SINGLE FEATURE FACE BRICK WALL AS SPECIFIED WT13 40mm KINGSPAN KOOLTHERM K12

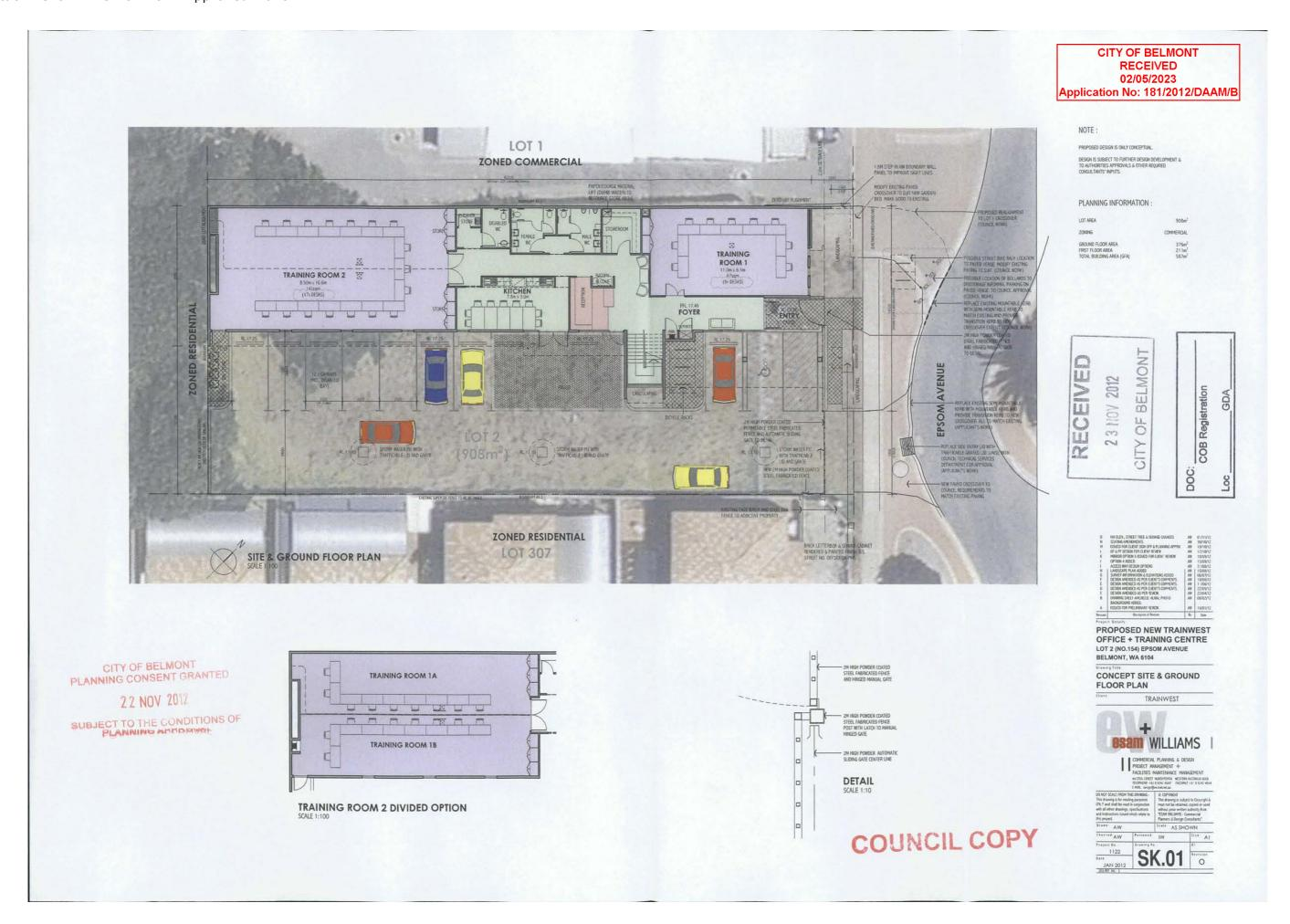
AS SPECIFIED

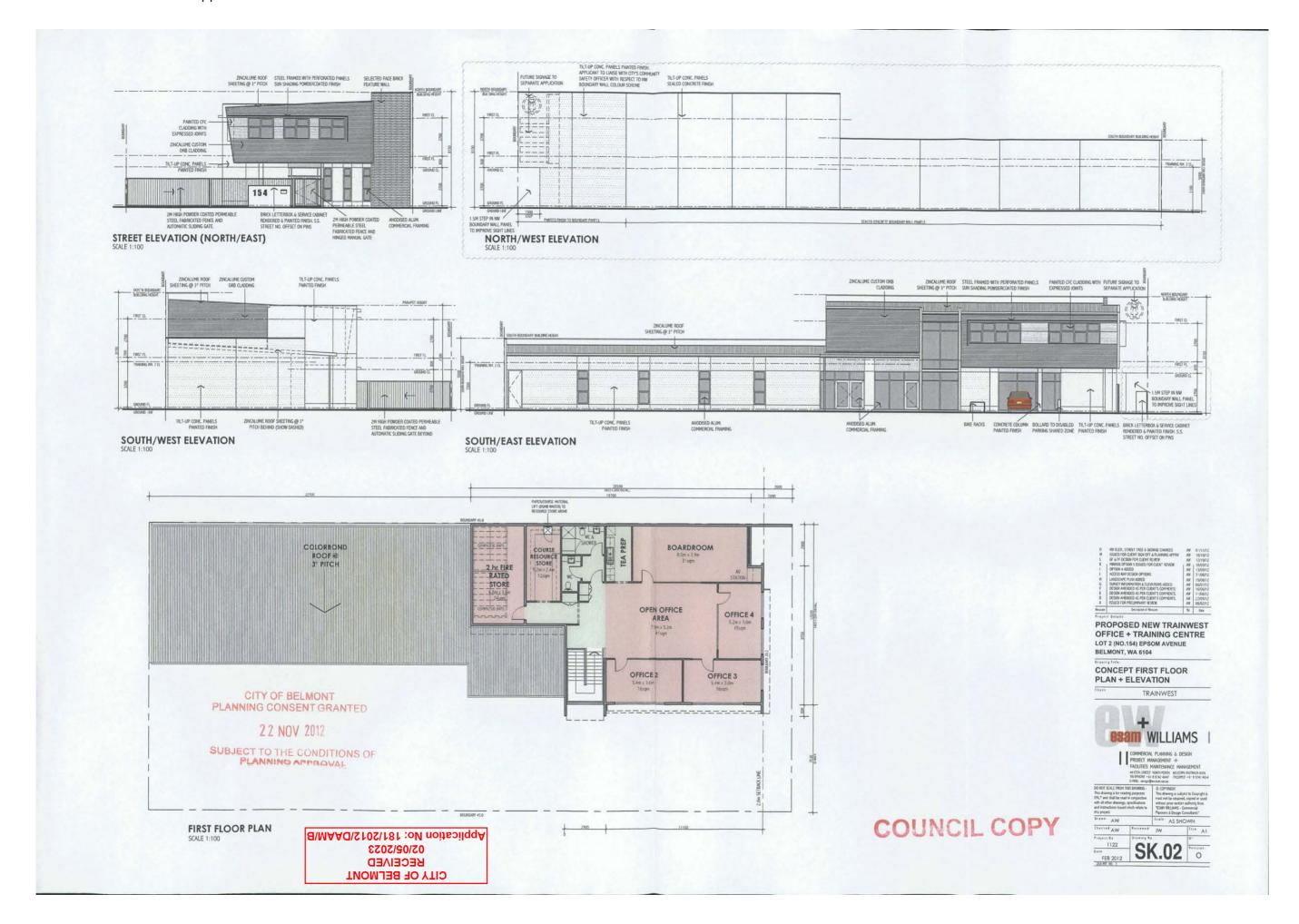
SIDE

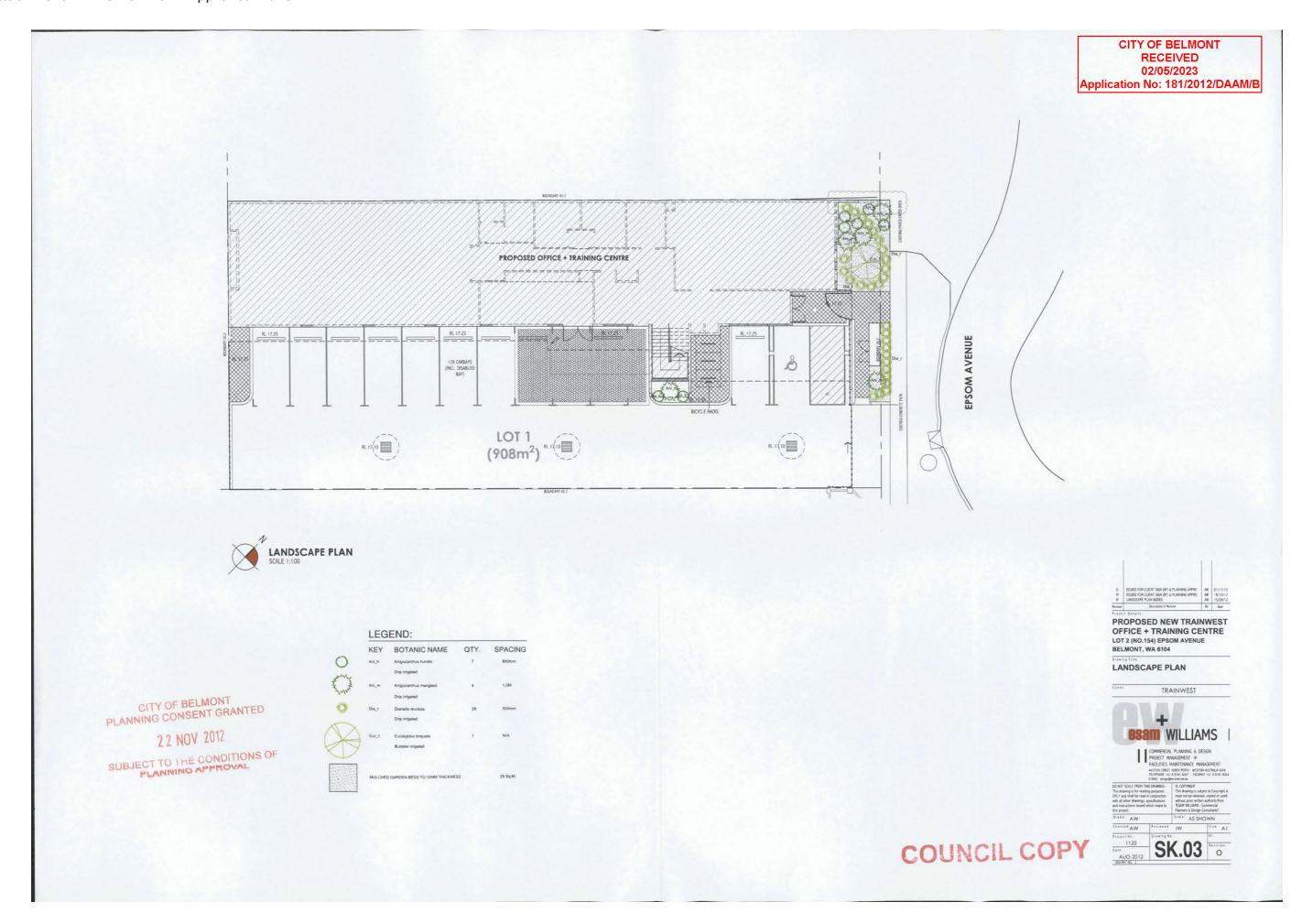
City of Belmont | Ordinary Council Meeting - 22 August 2023 | 62

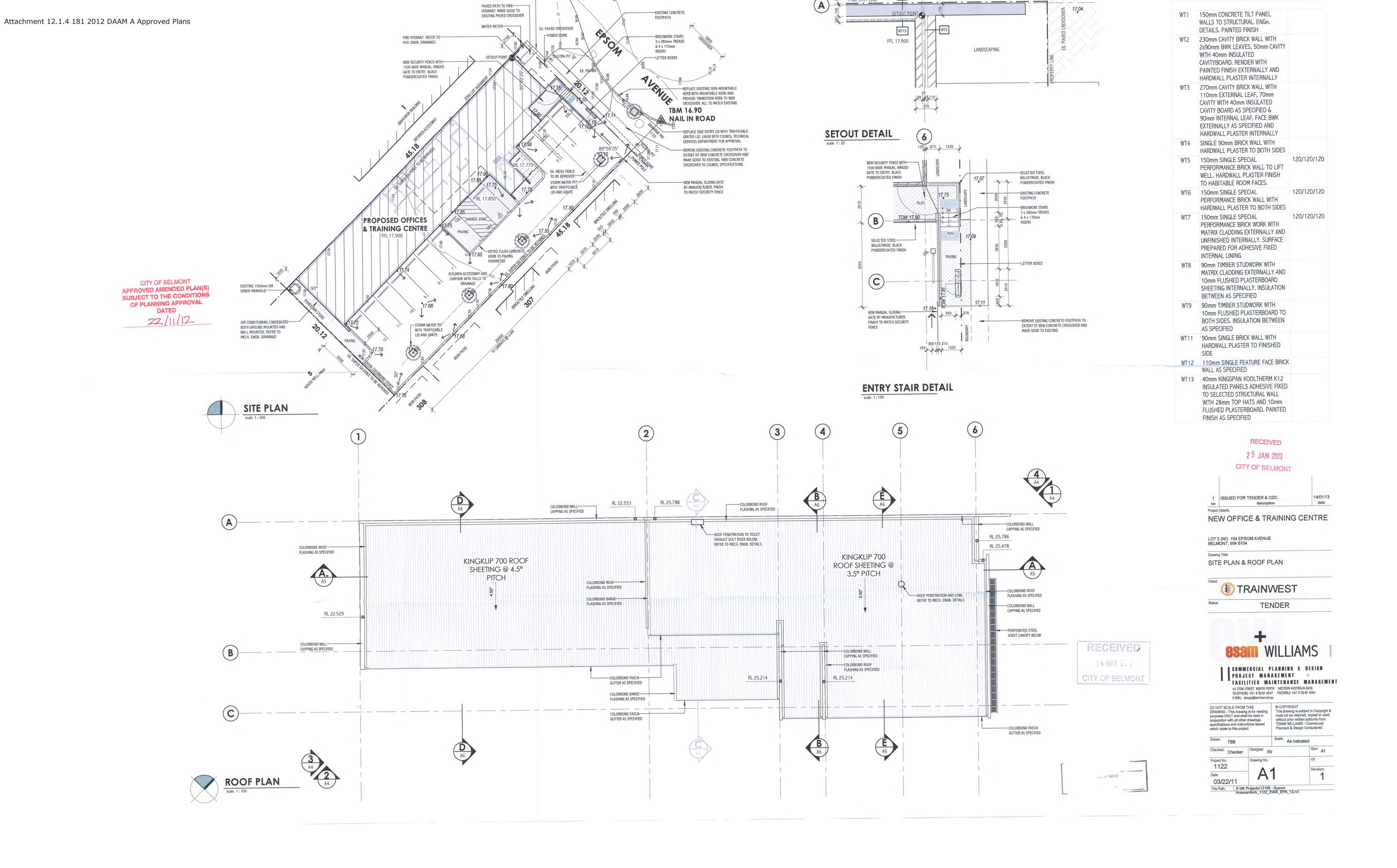
WT1

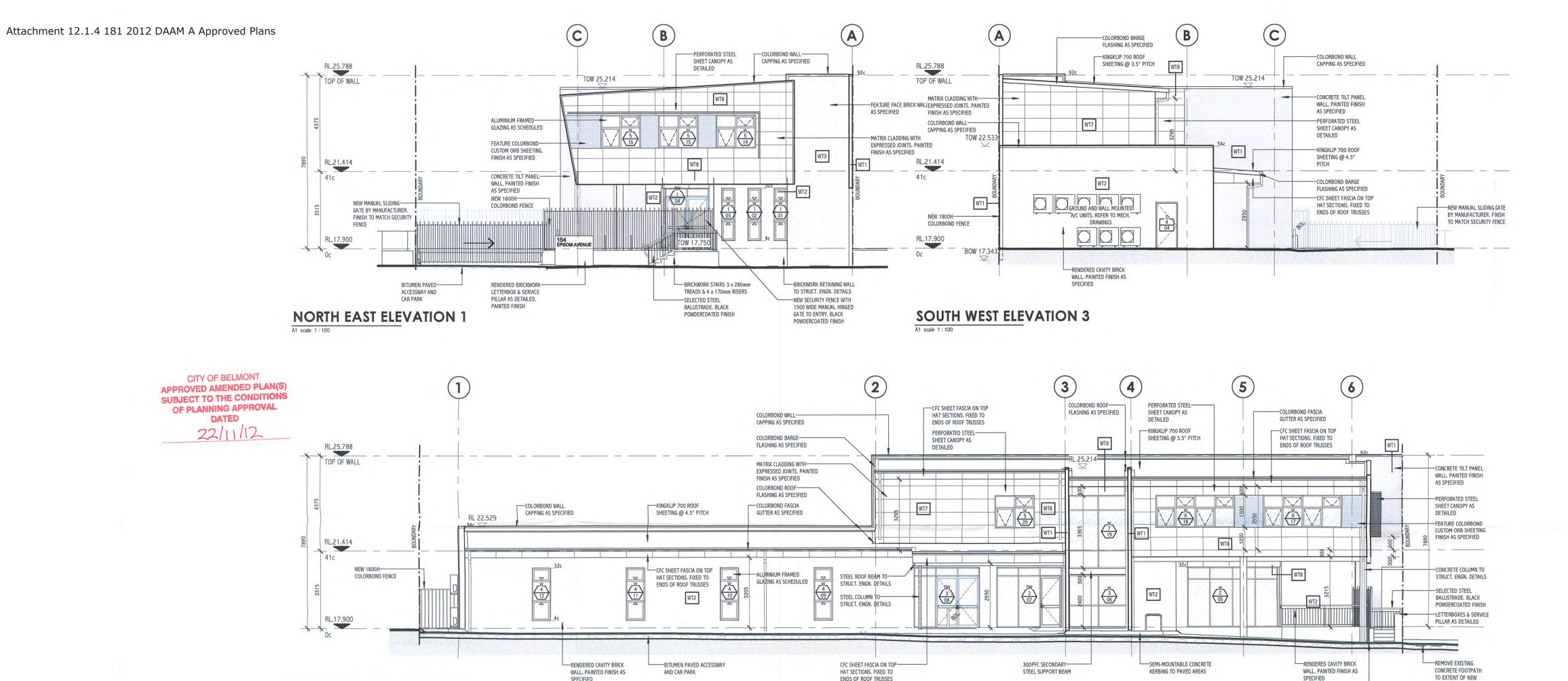




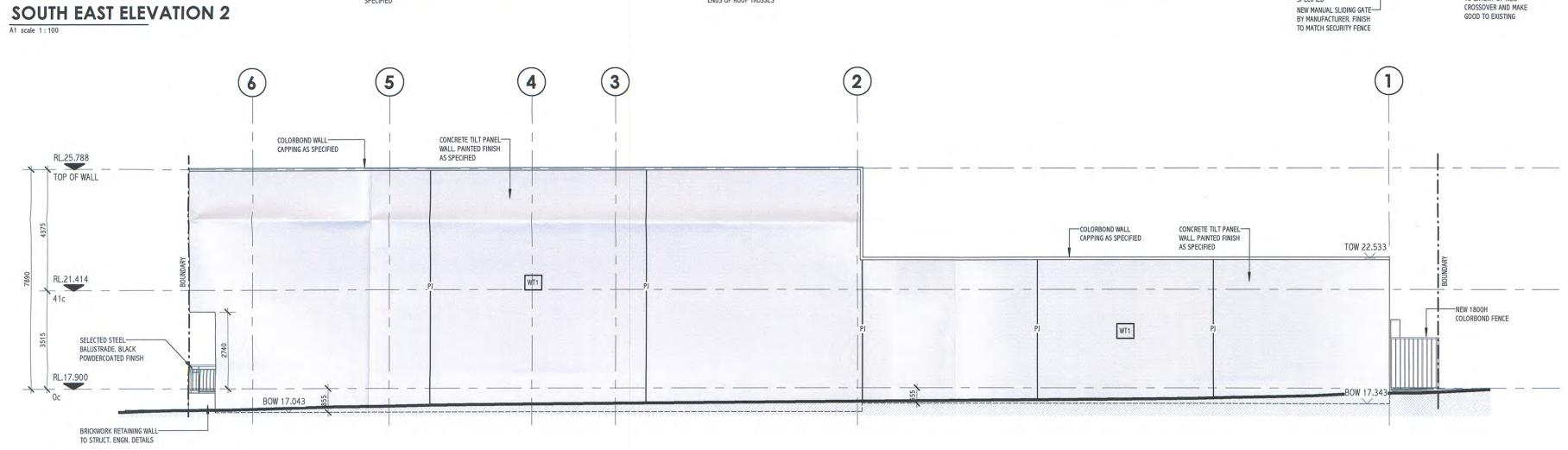








NORTH WEST ELEVATION 4

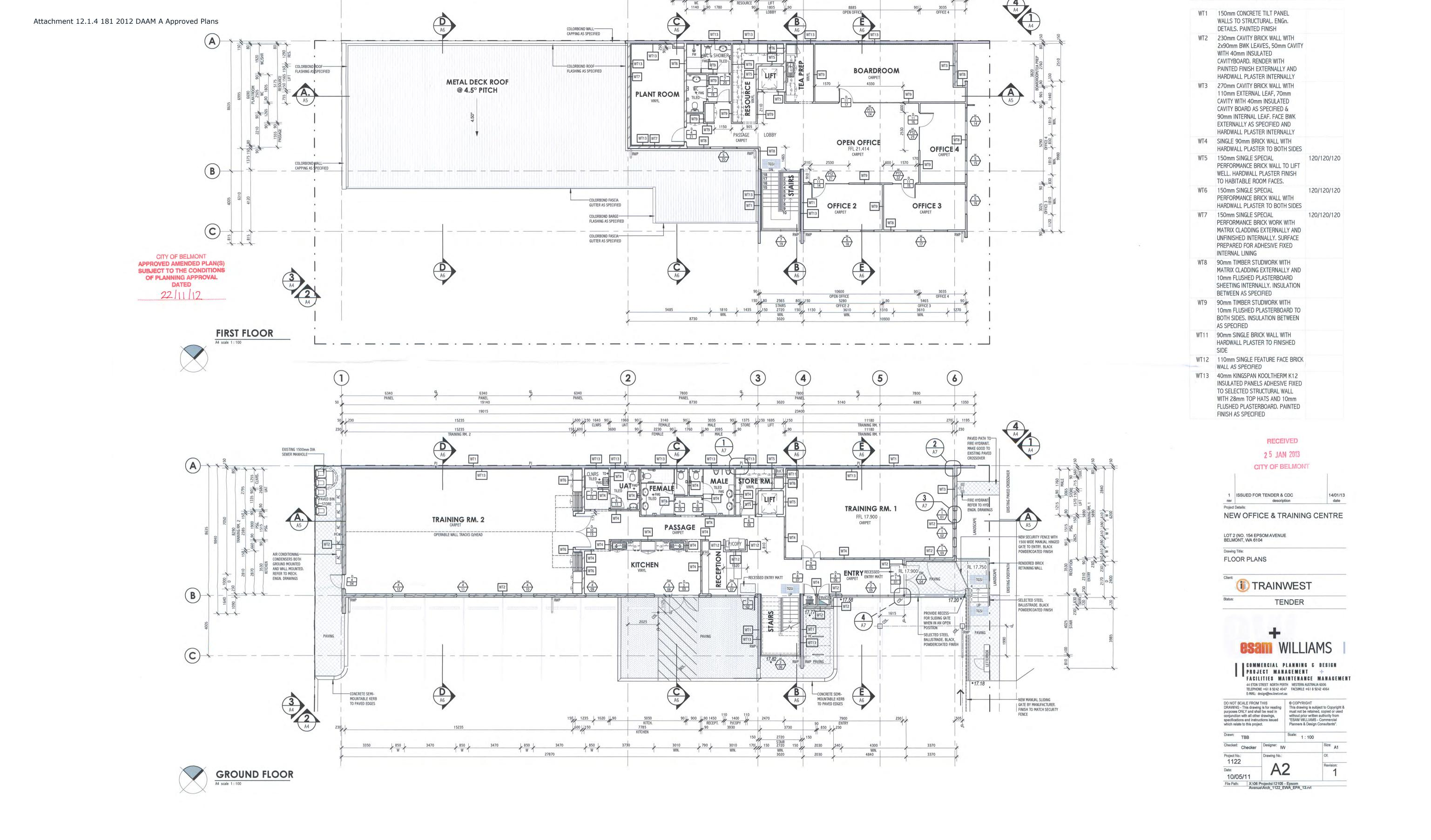


WT1 150mm CONCRETE TILT PANEL WALLS TO STRUCTURAL. ENGn. DETAILS. PAINTED FINISH WT2 230mm CAVITY BRICK WALL WITH 2x90mm BWK LEAVES, 50mm CAVITY WITH 40mm INSULATED CAVITYBOARD. RENDER WITH PAINTED FINISH EXTERNALLY AND HARDWALL PLASTER INTERNALLY WT3 270mm CAVITY BRICK WALL WITH 110mm EXTERNAL LEAF, 70mm CAVITY WITH 40mm INSULATED CAVITY BOARD AS SPECIFIED & 90mm INTERNAL LEAF. FACE BWK EXTERNALLY AS SPECIFIED AND HARDWALL PLASTER INTERNALLY WT4 SINGLE 90mm BRICK WALL WITH HARDWALL PLASTER TO BOTH SIDES WT5 150mm SINGLE SPECIAL 120/120/120 PERFORMANCE BRICK WALL TO LIFT WELL. HARDWALL PLASTER FINISH TO HABITABLE ROOM FACES. WT6 150mm SINGLE SPECIAL 120/120/120 PERFORMANCE BRICK WALL WITH HARDWALL PLASTER TO BOTH SIDES WT7 150mm SINGLE SPECIAL 120/120/120 PERFORMANCE BRICK WORK WITH MATRIX CLADDING EXTERNALLY AND UNFINISHED INTERNALLY, SURFACE PREPARED FOR ADHESIVE FIXED INTERNAL LINING WT8 90mm TIMBER STUDWORK WITH MATRIX CLADDING EXTERNALLY AND 10mm FLUSHED PLASTERBOARD SHEETING INTERNALLY. INSULATION BETWEEN AS SPECIFIED WT9 90mm TIMBER STUDWORK WITH 10mm FLUSHED PLASTERBOARD TO BOTH SIDES. INSULATION BETWEEN AS SPECIFIED WT11 90mm SINGLE BRICK WALL WITH HARDWALL PLASTER TO FINISHED WT12 110mm SINGLE FEATURE FACE BRICK WALL AS SPECIFIED WT13 40mm KINGSPAN KOOLTHERM K12 INSULATED PANELS ADHESIVE FIXED TO SELECTED STRUCTURAL WALL WITH 28mm TOP HATS AND 10mm FLUSHED PLASTERBOARD. PAINTED FINISH AS SPECIFIED

RECEIVED 2 5 JAN 2013 CITY OF BELMONT 1 ISSUED FOR TENDER & CDC Project Details: **NEW OFFICE & TRAINING CENTRE** LOT 2 (NO. 154 EPSOM AVENUE BELMONT, WA 6104 Drawing Title: **ELEVATIONS** (I) TRAINWEST **TENDER** esam WILLIAMS COMMERCIAL PLANNING & DESIGN Project management + FACILITIES MAINTENANCE MANAGEMENT 44 ETON STREET NORTH PERTH WESTERN AUSTRALIA 6006 TELEPHONE +61 8 9242 4047 FACSIMILE +61 8 9242 4064 E-MAIL: design@ew.iinet.net.au DO NOT SCALE FROM THIS DRAWING - This drawing is for reading purposes ONLY and shall be read in conjunction with all other drawings, specifications and instructions issued which relate to this project.

© COPYRIGHT
This drawing is subject to Copyright & must not be retained, copied or used without prior written authority from "ESAM WILLIAMS - Commercial Planners & Design Consultants". Scale: 1:100 TBB Project No.: 1122

10/05/11



CAR PARKING LICENCE AGREEMENT

BETWEEN:

DEPARTMENT OF FIRE AND EMERGENCY SERVICES of 20 Stockton Bend, Cockburn Central, Western Australia ("Licensor")

AND

DAVID THYS WILLIAM MUNROWD-HARRIS of 61 Paddington Street, North Perth, Western Australia and **ANN-MARIE WRAGG** of 1 Fourth Ave, Applecross, Western ("Licensee")

THE PARTIES AGREE AS FOLLOWS:

1. DEFINITIONS

In this Agreement unless the context requires otherwise:

"Agreement" means this car parking licence agreement and any schedules and/or annexures hereto;

"Car Parking Area" means the area on the corner of Durban Street and Leake Street, Belmont identified and marked in green in Annexure A;

"Licensee's Covenants" means all or any of the covenants and agreements contained in or implied by this Agreement and on the part of the Licensee to be observed and performed;

"Padlocks" means the Licensor's and the Licensee's padlocks which are linked together and used to secure the gate to the Car Parking Area; and

"Trainwest" means the tenant of the Licensee's premises located at 154 Epsom Avenue, Belmont who operates a training business from those premises.

2. GRANT OF LICENCE

In consideration of the Licensee's Covenants the Licensor grants to the Licensee and Trainwest, the non-exclusive right to use the Car Parking Area between 7:45am and 4:30pm Monday to Friday for no fee.

3. LICENSEE'S COVENANTS

The Licensee covenants with the Licensor:

(a) to ensure the Car Parking Area is secured with the Padlocks at the end of each day where the Licensee and Trainwest have used the Car Parking Area, unless the Car Parking Area is also being used by the Licensee at the time of departure;

City of Belmont
AMENDED PLANS
RECEIVED 27/02/2024
Application No: 181/2012/DAAM/B

1

- (b) to ensure Trainwest's staff and students are mindful of nearby neighbours when using the Car Parking Area and that they report any incidents within the Car Parking Area to the Licensor as soon as practicable;
- (b) that the Car Parking Area is used at the risk of the Licensee and Trainwest and except to the extent that any loss, damage or injury is caused by any act, omission or neglect of the Licensor or any of its employees agents and contractors, the Licensor shall not be liable for any loss damage or injury that may be sustained at any time in the Car Parking Area or in any of the access ways giving access to or egress from the Car Parking Area including but not limited to damage or theft to any motor vehicle or injury to any person.

4. TERMINATION

The Licensor shall be entitled to terminate or suspend this licence on 90 days' written notice to the Licensee, except in the case of an emergency in which case the Licensor must give as much notice as is reasonably practicable to the Licensee.

EXECXUTED BY THE PARTIES AS A DEED ON THE	16TH DAY OF FEBRUAR/2024
SIGNED for and on behalf of DEPARTMENT OF FIRE AND EMERGENCY SERVICES by its authorized officer:)	
Signature	Signature
Print name and Position Berry	Print name and Position
SIGNED by DAVID THYS WILLIAM MUNROWD-HARRIS	Maan
in the presence of:]
Signature of witness	
GJPRITCHARD.	
Full name of witness	
230 DALY ST BEMONT WA 6	104.
Address of witness	City of Belmont
Occupation of witness	AMENDED PLANS RECEIVED 27/02/2024 Application No: 181/2012/DAAM/B

Attachment 12.1.5 Car Parking Licence Arrangement

> City of Belmont AMENDED PLANS RECEIVED 27/02/2024 Application No: 181/2012/DAAM/B

3

ANNEXURE A – CAR PARKING AREA



City of Belmont AMENDED PLANS RECEIVED 27/02/2024 Application No: 181/2012/DAAM/B

4

2024

Parking Management Plan



154 Epsom Ave, Belmont

1. Introduction

This Parking Management Plan (PMP) has been prepared by the owners of No.154 Epsom Avenue, Belmont in support of the operation of Trainwest at the property.

2. Purpose

The purpose of this PMP is to detail how the owners and the tenants will manage vehicle parking associated with the operation of Trainwest from the site. It is prepared in support of an application seeking approval to a maximum of 48 students at the site.

3. Scope

The PMP applies to all staff, students and visitors of Trainwest (current tenant) that enter the building. The requirements of this PMP shall be complied with at all times.

4. Parking Management Objectives

- To the extent possible ensure staff, students and visitors use the allocated car parking bays onsite and limit the usage of public car parking bays.
- No parking in the bays adjacent commercial premises.
- Provide a safe environment for all road users, pedestrians and cyclists.
- Minimise negative impacts to the local community.
- > Provide details on how ongoing compliance will be achieved.

5. Responsibilities

The tenants will ensure that all staff, students and visitors are made aware of the PMP by providing sufficient information and instruction prior to attending the building.

6. Site Information

The site at No.154 Epsom Avenue is approved by the City of Belmont for use as an 'Educational Establishment'.

The property comprises of a two storey 580 square metre building on a site area of 911 square metres with building completed in April 2015.

7. Parking Availability

- a) No.154 Epsom Avenue incorporates parking for 12 vehicles plus one ambulant car bay.
- b) The Public Car park across the road from the building has unrestricted parking for 19 vehicles and restricted (4 hour) parking for an additional 19 vehicles.
- c) Ample parking available at the DFES Simulation Centre carpark located on the Corner of Leake Street and Durban Street. Trainwest staff will unlock the gates to the carpark at 7:45am, with the gates then being locked at 4:30pm.
- d) In the unlikely event that the DFES carpark is unavailable, students will be emailed prior to attending and advised of limited parking availability. They will be encouraged to look at other options such as public transport and carpooling.
- e) Provision of over 500 parking bays within the Public Car Parking at Redcliffe Train Station (subject to a fee of \$2 per 24-hour period). Availability of Transperth bus services connecting the Train Station with Trainwest is detailed at Section 14 below.
- f) A map showing the Trainwest premises, public parking and the location of the DFES Simulation Centre Carpark is included at Appendix A.

8. Hours of Operation

- a) The Building currently operates Monday to Friday from 8.30am to 4pm. It is closed on weekends, public holidays and 2 weeks over the Christmas break.
- b) Training courses are held from 8:30am-4pm Monday to Friday.

9. Number of people generally utilising the building

- a) A maximum of 48 students would attend the site for scheduled classes within the premises;
- Educational services are also provided to clients external to the building and via eLearning.

10. Management of Parking

Prior to attendance at the building all students, staff and visitors receive a confirmation letter/email and Student Information to ensure the following:

- > Staff and visitors are fully aware of parking arrangements and receive sufficient instruction to ensure parking compliance is maintained.
- > Students are fully informed of parking arrangements and restrictions at the building and across the road in the public car parking area.
- ➤ The promotion of carpooling and non-car-based travel modes including information on Public Transport, availability of bike racks and showering facilities. In respect to public transport this will include parking availability at the nearby Redcliffe Station as well as bus timetables travelling from Redcliffe Station to 154 Epsom Ave.
- Provision of a parking manager (trained staff member) to ensure parking compliance.

11. Disabled Parking

- a) One disabled parking bay is allocated on the site. This is clearly marked in accordance with the Australian Standards Use. Use of this bay is prohibited without a disability permit or without prior approval from the tenant under exceptional circumstances.
- b) Students are asked to nominate prior to enrolment any disabilities that will require them to use this parking bay.

12. Street and Free Parking

- a) There are restricted (1 hour) parking bays directly in front of other commercial buildings adjacent to the Trainwest building. Students and visitors are advised prior to attendance at the building that these bays are strictly not to be used. The student confirmation letter and Student Information Sheet which is provided prior to attendance currently contains this information.
- b) Other City of Belmont free parking options in near vicinity, for example the carpark opposite the Tavern on Wright Street to also be included as part of the information.

13. Bicycle Parking

- a) Six bicycle racks will be provided on the site.
- Students will be advised of their availability and associated end of trip facilities within the Student Information Sheet

2 | Page

14. Public Transport Access

- The building is located approximately 10 metres to a Transperth bus stop on Epsom Ave which is serviced by Bus Route 39 and Bus Route 935.
- Bus route 39 leaves approximately every 30 minutes from Elizabeth Quay with stops on Epsom Ave on route to Redcliffe Train Station.
- c) Bus Route 935 leaves approximately every 15 minutes from Kings Park with stops on Epsom Avenue on route to Redcliffe Train Station. Reverse journeys are also scheduled with both Bus Routes.
- d) In both instances, the journey by Transperth bus between Trainwest and the Train Station is approximately 6 minutes.
- e) Links to access these timetables will be provided to students, visitors, and staff prior to attending the building.
- f) Redcliffe Train Station is just over 2kms from the building and forms a bus/train interchange with timetables to optimise travel times. There are over 500 parking bays available with a charge of \$2.00 per 24-hour period.
- g) Students and staff will be encouraged and informed prior to attendance to utilise this parking.

15. Parking Management personnel

The owners of the building will work with the Tenant to ensure all staff are aware of their responsibilities, appropriately trained and receive sufficient instruction to ensure the requirements of the PMP is undertaken and complied with.

16. Communicating with community

- a) The owners and tenants will provide the appropriate level of communication with the local commercial premises to ensure the PMP is implemented and share understanding of our commitment and support of their business by implementing a strong PMP to ensure no vehicles utilise the 2-hour parking bays within the Epsom Avenue public parking area.
- b) The local commercial businesses will be encouraged to communicate with the Tenants and Owners of any concerns they may have in relation to parking.

17. Monitoring, Measurement and Review

The owners and tenants will ensure the Parking Management Plan is implemented and evaluated for effectiveness. Consistent monitoring and review is required as part of a continuous improvement approach to ensure the PMPs continuing suitability, adequacy and effectiveness.

18. Feedback and Review

All comments and complaints regarding the management, implementation and operation of the PMP shall be recorded and will be used during the PMP review. All feedback will be reviewed and implemented as a variation to the PMP as required.

A review of the PMP will be undertaken by the owners within 6 months of implementation taking into consideration feedback from students, staff, local commercial businesses, neighbours, residents and the City of Belmont.

3 | Page

Contact Details

Ann Marie Wragg 0404002266 annmarie@wragg.com.au

David Munrowd-Harris 0439 991650 David.Munrowd-Harris@Perthairport.com.au

The owners will provide a copy of the PMP to all tenants and business owners in the precinct once the application is approved.

APPENDIX A



12.2 Petition - Vehicle and Pedestrian Road Safety on Lyall Street, Redcliffe

Voting Requirement : Simple Majority
Subject Index : 11/010 - Petition
Location/Property Index : Lyall Street, Redcliffe

Application Index : N/A Disclosure of any Interest : Nil

Previous Items : Ordinary Council Meeting 21 November 2023 -

Item 12.3

Applicant : Mr M Cardozo

Owner : N/A

Responsible Division : Infrastructure Services

Council role

Executive The substantial direction setting and oversight

role of the Council eg, adopting plans and reports, accepting tenders, directing operations, setting

and amending budgets.

Purpose of report

To consider a petition request for Council to improve vehicle and pedestrian road safety on Lyall Street, Redcliffe.

This updated report is provided further to the Information Forum held on 6 February 2024 and also provides details on updated traffic data along Lyall Street.

Summary and key issues

On 29 August 2023, a petition conforming to the City's petition requirements bearing 29 elector signatures was received.

The petition was presented at the 21 November 2023 Ordinary Council Meeting where Council determined that the matter be referred to an Information Forum pursuant to sections 11.1(g) and 18.1 of the City of Belmont Standing Orders Local Law 2017.

A briefing has now been provided to elected members at an Information Forum, and Council may now further consider the petition.

The petition reads as follows:

We the undersigned electors of the City of Belmont request that Council:

- 1. To improve vehicle and pedestrian road safety, reduce rat running and maintain an even distribution of traffic on all roads, we request the City install 3 or 4 additional local area traffic management devices in the form of road humps (to the same standard as Moreing Street) on Lyall Street, Redcliffe within the 2023 calendar year.
- 2. To improve vehicle and pedestrian road safety, reduce rat running and alert drivers they are entering a driving environment that is different from Great Eastern highway, we request the City install a local area traffic management device in the form of a raised threshold entry statement in combination with 50 km/h signage on Lyall Street near the junction of Great Eastern Highway within the 2023 calendar year.

Petition - Request 1: the installation of additional Local Area Traffic Management devices in the form of road humps is not supported at this time, based on the traffic data collected in February 2024.

Petition - Request 2: the installation of a Local Area Traffic Management Device in the form of a Raised Threshold Entry Statement in combination with 50 km/h signage on Lyall Street near the junction of Great Eastern Highway is not supported at this time. This is based on crash analysis and not satisfying the warrant criteria for Black Spot funding, the potential hazards associated with this type of treatment at this location, and MRWA not supporting the installation of a 50 km/h sign where this is already the default speed on an urban road.

The City will continue to monitor traffic volumes and speeds following the completion of the Tonkin Gap Alliance and Stanton Road projects.

Point number 4 of the officer recommendation in the 21 November 2023 Ordinary Council Meeting agenda proposed that the Chief Executive Officer advise the lead petitioner that the City will continue monitoring traffic conditions on Lyall Street, following the completion of the Tonkin Gap Alliance. As the Tokin Gap Alliance project has now been completed, an amended officer recommendation with modifications to Point number 4 is presented for Council to consider with recommendations 1, 2 and 3 remaining unchanged.

Amended Officer Recommendation

That Council:

- 1. Receive the petition on behalf of the petitioners regarding traffic issues in Lyall Street, Redcliffe.
- 2. Direct the Chief Executive Officer to advise the Lead Petitioner that the installation of additional Local Area Traffic Management devices in the form of Road Humps is not supported at this time.
- 3. Direct the Chief Executive Officer to advise the Lead Petitioner that the installation of a Local Area Traffic Management Device in the form of a Raised Threshold Entry Statement in combination with 50 km/hr signage on Lyall Street near the junction of Great Eastern Highway is not supported at this time.
- 4. Direct the Chief Executive Officer to advise the Lead Petitioner that the City will develop a Traffic model for the broader Redcliffe Area (inclusive of Lyall Street), to test various network change scenarios, towards identifying a prioritised, optimal program of works, to improve road user safety and local living amenity.

Location

The petition refers specifically to Lyall Street, Redcliffe as highlighted in red below.



Figure 1: Location Plan of Lyall St

Consultation

There have been numerous and ongoing communications between the City, the lead petitioner and many other signatories to the petition in recent months on traffic related matters in Lyall Street, Redcliffe.

Strategic Community Plan implications

In accordance with the 2020-2040 Strategic Community Plan:

Goal 2: Connected Belmont

Strategy: 2.2 Make our City more enjoyable, connected and safe for walking and cycling.

Goal 5: Responsible Belmont

Strategy: 5.5 Engage and consult the community in decision-making.

Policy implications

There are no policy implications associated with this report.

Statutory environment

The City of Belmont Standing Orders Local Law 2017 stipulates:

6.8 Petitions

- 1. A petition is to
 - a. be addressed to the Mayor;
 - b. be made by electors of the district;
 - c. state the request on each page of the petition;
 - d. contain the name, address and signature of each elector making the request, and the date each elector signed;
 - e. contain a summary of the reasons for the request; and
 - f. state the name of the person to whom, and an address at which, notice to the petitioners can be given.
- 2. Upon receiving a petition, the local government is to submit the petition to the relevant employee to be included in his or her deliberations and report on the matter that is the subject of the petition, subject to subsection (3).

- 3. At any meeting, the Council is not to vote on any matter that is the subject of a petition presented to that meeting, unless
 - a. the matter is the subject of a report included in the agenda; and
 - b. the Council has considered the issues raised in the petition.

Background

On 12 October 2021, a petition was received on behalf of 8 valid electors regarding traffic volumes and speeds on Lyall Street.

A report was prepared and presented to Council at the February 2022 OCM at which the petition was received. A summary of the resolutions and an update on the resulting actions can be seen in Attachment 12.2.1.

Lyall Street is connected to Stanton Road, forming a T-intersection configuration. In February 2023, a Notice of Motion was raised to investigate measures that improve road user safety in response to community concerns around high traffic volumes, speeds, and safety for both Stanton Road and Second Street between Central Avenue and Epsom Avenue.

A report was considered at the 28 February 2023 OCM which included traffic (speed and volume), crash and routing analysis, along with reference to traffic conditions on Lyall Street.

The following resolutions were made:

- 1. Present investigation findings to Council on low-cost traffic calming options along Stanton Road and Second Street (that may qualify for funding under the Blackspot Program criteria) in May 2023 so Council may implement change.
- 2. Re-do the traffic count during next available time during the school term.
- 3. Review traffic counts and speeds once Tonkin Gap Alliance Project is complete and investigate permanent traffic solutions.
- 4. Investigate the temporary closure of the road at Central Avenue after the entrance to the train station and before Dunreath Drive, once Tonkin Gap Project is finalised.
- 5. Implement temporary calming devises to be installed in 2023 between Lyall Street and Epsom Avenue

This project will receive State funding via the MRWA Low-Cost Urban Roads Program (LCURS) and design is in progress with installation anticipated to occur in the first half of 2024 subject to statutory approvals, service relocations and street lighting installations.

Following completion of the Stanton Road and Tonkin Gap Alliance (TGA) projects, further data will be collected to assess their impact on Lyall Street.

A procedural motion was passed at the 21 November 2023 Ordinary Council Meeting for this report to be referred back to a future Information Forum.

The report was discussed at the Information Forum held on 6 February 2024 and this updated report provides further information on updated traffic data along Lyall Street.

Report

On 29 August 2023, a petition conforming to the City's petition requirements bearing 29 signatures was received. Whilst additional signatures were received, they did not conform on the basis that they were not electors of the district and were deemed invalid. It is relevant to note that this did not influence the process followed in considering the petition.

The petition reads as follows:

"We the undersigned electors of the City of Belmont request that Council:

- 1. To improve vehicle and pedestrian road safety, reduce rat running and maintain an even distribution of traffic on all roads, we request the City install 3 or 4 additional local area traffic management devices in the form of road humps (to the same standard as Moreing Street) on Lyall Street, Redcliffe within the 2023 calendar year.
- 2. To improve vehicle and pedestrian road safety, reduce rat running and alert drivers they are entering a driving environment that is different from Great Eastern highway, we request the City install a local area traffic management device in the form of a raised threshold entry statement in combination with 50 km/h signage on Lyall Street near the junction of Great Eastern Highway within the 2023 calendar year."

The City continues to monitor traffic conditions on Lyall Street with the most recent survey being completed in June 2023 (refer Attachment 12.2.2), details of which were included in the 25 July 2023 Ordinary Council Meeting Minutes for an answer to a question taken on notice and attached at Item 5.1.2.1.

The data showed a marginal change in both traffic volumes and speeds.

Petition - Request 1: Installation of Speed Humps.

The installation of speed humps on Lyall Street is not currently supported by the City, with reference to the traffic data from June 2023 confirming a

maximum traffic volume at 2839 vehicles per day and the average 85th percentile speed at 49.8 km/h which is below the urban speed limit of 50 km/hr.

The City scheduled further traffic surveys in November 2023 and February 2024.

Petition - Request 2: Threshold Entry Statement and 50 km/h Signs

The five-year MRWA crash records for the period 1 January 2018 until 31 December 2022 show three (3) crashes at the at the intersection of Great Eastern Highway (GEH) and Lyall Street. These have involved conflicts between through traffic on GEH and local traffic entering Lyall Street, resulting in two property damage only (PDO) and one medical. This pattern of incidents does not meet the warrant for either Federal or State Blackspot funding consideration.

The requested installation of a raised threshold entry statement in isolation of other measures is therefore not supported. There is a large differential of traffic volumes between through traffic on GEH (Primary Distributor Road) and those entering or exiting Lyall Street (Local Access Road). Under these conditions the introduction of a raised plateau treatment, whilst reducing entry speeds, is likely to result in an increased incident of nose to tail or rear end incidents. Any upgrade of this intersection would require the prior review and approval of MRWA.

MRWA will not support the installation of 50km/h speed signs as the default limit for urban roads is already 50km/h.

Petition to be considered by Council

Following the procedural motion passed at the Ordinary Council Meeting on 23 November 2023, officers delivered a presentation to Elected Members on 6 February 2024. The substantive matter may now be considered by Council, having regard for certain updates as outlined below.

Lyall Street Traffic Data Update

The City continues to monitor traffic conditions on Lyall Street with the most recent survey being completed in April 2024.

Table (1) below provides comparisons between traffic volumes (average weekly traffic, i.e. average vehicles per day) and speeds since 2018:

	Lyall Street: Great Eastern Highway to Miller Avenue				
Lyan					
Year	AWT (vehicles/day)	85%ile speed km/h	Commercial %	Date	
2024	3068	44.0	6.10	16/04/2024	
2024	2575	43.7	7.85	13/02/2024	
2023	3081	43.6	7.44	22/11/2023	
2023	2839	50.0	6.30	15/06/2023	
2022	2793	42.3	8.07	10/12/2022	
2022	2497	41.6	8.24	24/5/2022	
2021	2196	43.9	8.53	26/11/2021	
2020	1470	43.9	5.18	28/10/2020	
2019	1498	43.6	4.33	25/10/2019	
2018	1559	50.13	3.40	5/11/2018	
Lyall S	Street: Outside 3	5 & 42A			
2024	2847	55.0	5.30	16/04/2024	
2024	2356	55.1	4.88	13/02/2024	
2023	*	*	*	22/11/2023	
2023	2729	54	5.04	15/06/2023	
Lyall S	Street: Victoria S	treet to Smit	hs Avenue		
Year	AWT	85%ile	Commercial	Date	
	(vehicles/day)	speed	%		
2024	2615	km/h 52.0	4.70	16/04/2024	
2024	2130				
2023		52.6	1 4.99	1 1 3/02/2024	
	2686	52.6 53.1	4.99 4.97	13/02/2024 22/11/2023	
2023	2686 2094	52.6 53.1 53.1	4.97	22/11/2023	
2023	2094	53.1 53.1	4.97 7.40	22/11/2023 15/06/2023	
		53.1	4.97	22/11/2023	
2023 2022	2094 2418	53.1 53.1 53.5	4.97 7.40 4.76	22/11/2023 15/06/2023 10/12/2022	
2023 2022 2022	2094 2418 2264	53.1 53.1 53.5 53.5	4.97 7.40 4.76 5.74	22/11/2023 15/06/2023 10/12/2022 24/5/2022	
2023 2022 2022 2021	2094 2418 2264 1871	53.1 53.1 53.5 53.5 54.7	4.97 7.40 4.76 5.74 6.09	22/11/2023 15/06/2023 10/12/2022 24/5/2022 26/11/2021	
2023 2022 2022 2021 2020	2094 2418 2264 1871 1092	53.1 53.1 53.5 53.5 54.7 53.3	4.97 7.40 4.76 5.74 6.09 4.97	22/11/2023 15/06/2023 10/12/2022 24/5/2022 26/11/2021 28/10/2020	
2023 2022 2022 2021 2020 2019 2018	2094 2418 2264 1871 1092 1145	53.1 53.1 53.5 53.5 54.7 53.3 53.8 54.54	4.97 7.40 4.76 5.74 6.09 4.97 4.91	22/11/2023 15/06/2023 10/12/2022 24/5/2022 26/11/2021 28/10/2020 25/10/2019	
2023 2022 2022 2021 2020 2019 2018	2094 2418 2264 1871 1092 1145 1219	53.1 53.1 53.5 53.5 54.7 53.3 53.8 54.54	4.97 7.40 4.76 5.74 6.09 4.97 4.91	22/11/2023 15/06/2023 10/12/2022 24/5/2022 26/11/2021 28/10/2020 25/10/2019	
2023 2022 2022 2021 2020 2019 2018	2094 2418 2264 1871 1092 1145 1219 Street: Outside 6	53.1 53.5 53.5 53.5 54.7 53.3 53.8 54.54	4.97 7.40 4.76 5.74 6.09 4.97 4.91 4.00	22/11/2023 15/06/2023 10/12/2022 24/5/2022 26/11/2021 28/10/2020 25/10/2019 5/11/2018	
2023 2022 2022 2021 2020 2019 2018 Lyall S	2094 2418 2264 1871 1092 1145 1219 Street: Outside 6	53.1 53.5 53.5 53.5 54.7 53.3 53.8 54.54 1A & 62 52.0	4.97 7.40 4.76 5.74 6.09 4.97 4.91 4.00	22/11/2023 15/06/2023 10/12/2022 24/5/2022 26/11/2021 28/10/2020 25/10/2019 5/11/2018	
2023 2022 2022 2021 2020 2019 2018 Lyall S 2024 2024	2094 2418 2264 1871 1092 1145 1219 Street: Outside 6 2540 2097	53.1 53.1 53.5 53.5 54.7 53.3 53.8 54.54 1A & 62 52.0 52.2	4.97 7.40 4.76 5.74 6.09 4.97 4.91 4.00	22/11/2023 15/06/2023 10/12/2022 24/5/2022 26/11/2021 28/10/2020 25/10/2019 5/11/2018 16/04/2024 13/02/2024	
2023 2022 2022 2021 2020 2019 2018 Lyall S 2024 2024 2023 2023	2094 2418 2264 1871 1092 1145 1219 Street: Outside 6 2540 2097 2658 2457	53.1 53.1 53.5 53.5 54.7 53.3 53.8 54.54 1A & 62 52.0 52.2 52.9 51.7	4.97 7.40 4.76 5.74 6.09 4.97 4.91 4.00 5.50 4.95 5.41 6.16	22/11/2023 15/06/2023 10/12/2022 24/5/2022 26/11/2021 28/10/2020 25/10/2019 5/11/2018 16/04/2024 13/02/2024 22/11/2023	
2023 2022 2022 2021 2020 2019 2018 Lyall S 2024 2024 2023 2023 Lyall S	2094 2418 2264 1871 1092 1145 1219 Street: Outside 6 2540 2097 2658 2457 Street: Drummon	53.1 53.5 53.5 53.5 54.7 53.3 53.8 54.54 1A & 62 52.0 52.2 52.9 51.7 d Street to S	4.97 7.40 4.76 5.74 6.09 4.97 4.91 4.00 5.50 4.95 5.41 6.16 tanton Road	22/11/2023 15/06/2023 10/12/2022 24/5/2022 26/11/2021 28/10/2020 25/10/2019 5/11/2018 16/04/2024 13/02/2024 22/11/2023 15/06/2023	
2023 2022 2022 2021 2020 2019 2018 Lyall S 2024 2024 2023 2023	2094 2418 2264 1871 1092 1145 1219 Street: Outside 6 2540 2097 2658 2457	53.1 53.1 53.5 53.5 54.7 53.3 53.8 54.54 1A & 62 52.0 52.2 52.9 51.7	4.97 7.40 4.76 5.74 6.09 4.97 4.91 4.00 5.50 4.95 5.41 6.16	22/11/2023 15/06/2023 10/12/2022 24/5/2022 26/11/2021 28/10/2020 25/10/2019 5/11/2018 16/04/2024 13/02/2024 22/11/2023 15/06/2023	

2024	2198	40.0	4.74	13/02/2024
2023	2772	40.1	4.64	22/11/2023
2023	2571	40.1	6.05	15/06/2023
2022	2473	40.5	5.61	10/12/2022
2022	2322	40.1	5.31	24/5/2022
2021	1913	40.9	4.89	26/11/2021
2020	1085	41	5.13	28/10/2020
2019	1178	40.7	5.33	25/10/2019
2018	1232	40.68	3.50	5/11/2018

Table 1 - Lyall Street

Note

- 1. Count data from the Lyall Street location on 22/11/2023 outside 35 and 42A unreliable on account of loop damage.
- 2. Count data for 15/04/2024 (over three days only) Tuesday 16th to Thursday 18th April 2024.

A significant reduction in the average daily traffic volumes was recorded in the mid-February 2024 survey, of between 16% and 20% across all count locations. This can be attributed to the substantial completion of the Tonkin Gap Alliance (TGA) project works with removal of temporary traffic control measures and reopening of the Tonkin Highway section from 80 km/hr to 100 km/hr. The desired and sign-posted route for access to and from Perth Airport and Business Precinct (Great Eastern Highway and Tonkin Highway) has become more favoured over the alternative route of the Stanton Rd and Second St route, and ultimately, traffic volumes on Lyall Street have reduced. It should be noted that there are still ongoing works at the Great Eastern Highway and Tonkin Highway interchange since the mid – February traffic survey with partial lane closures for median island, kerbing, asphalt and line marking works.

While the most recent, mid-April 2024 traffic survey, shows increased traffic volumes, towards the peak volumes recorded in November 2023, the survey period was only three days over the working week, and is therefore not considered representative or comparable of the previous seven-day counts.

The average traffic speeds recorded across all the Lyall Street sites have been consistent over the years.

In summary, based on traffic count data, the implementation of additional traffic engineering devices is not warranted at this time.

The City will continue to monitor traffic conditions and complete surveys at least once per annum over a seven-day period, at the same locations and timing for benchmarking and comparison purposes.

Redcliffe Area Modelling

The City has recently appointed an independent specialist traffic engineering consultant to undertake modelling of the Redcliffe Area local road network which includes Lyall Street.

The traffic model outcome will identify optimal, prioritised short, medium and long-term measures that will improve road user safety and living amenity for Redcliffe residents.

Financial implications

There are no financial implications evident at this time.

Environmental implications

There are no environmental implications associated with this report.

Social implications

There are no social implications associated with this report.

Attachment details

Attachment No and title

- 1. Petition Lyall Street OCM 22 February 2022 Recommendations and Updates [12.2.1 3 pages]
- 2. Petition Lyall Street June 2023 Traffic Data [12.2.2 2 pages]

Petition – Vehicle and Pedestrian Road Safety on Lyall Street, Redcliffe

The following resolutions were passed by Council at the 22 February 2022 Ordinary Council Meeting, with updates provided below:

1. Receive the petition on behalf of the petitioners regarding concerns with traffic volumes and speeds on Lyall Street, Redcliffe, along with various suggestions to improve the situation.

Petition received.

 Direct the Chief Executive Officer advise the lead petitioner that based on the results of the November 2021 traffic survey and analysis of crash data, no traffic engineering works on Lyall Street are warranted at this time.

Letter sent to the lead petitioner on 23 February 2022.

 Direct the Chief Executive Officer to advise the lead petitioner that ongoing monitoring of traffic behaviour and reassessment following receipt of the 2022 traffic survey data will be undertaken to determine whether the implementation of any additional measures is justified.

Letter sent to the lead petitioner on 23 February 2022.

4. Direct the Chief Executive Officer to liaise with WA Police Services to provide resident feedback regarding speeding cars in Lyall Street.

A speed camera was mobilised by the WA Police Traffic Enforcement Group from 1-7 August 2022 and WA Police also promoted their increased presence in the area via social media. The City requested information from WA Police in relation to any outcomes associated with these initiatives, however this information has not been provided to date. Initial contact was made with the Local Officer in Charge at the Belmont Police Station on 4 March 2022.

5. Direct the Chief Executive Officer to liaise with Main Roads WA regarding the installation of a Local Traffic Only sign at the Great Eastern Highway entrance to Lyall Street.

Initial contact made with Main Roads WA Traffic Services Officer - South East on 15 March 2022.

The Traffic Services Officer – South East has now advised that in relation to the request for the installation of Local Traffic Only signs, Main Roads WA has reservations about the efficacy of such signs. They are not enforceable and there is no evidence that they change driver behaviour. Lyall Street is a public road with no traffic restrictions.

Additionally, Main Roads WA considers that an over proliferation of signs creates not only visual pollution but can also lead to a general ambivalence to road signage and its inherent message which reduces the efficacy of more important signs such as regulatory signs that are essential for maintaining road safety.

Therefore, Main Roads do not support the installation of a Local Traffic Only sign at this location.

6. Direct the Chief Executive Officer to carry out two additional traffic counts, in three and nine-months' time

The additional traffic volume and speed surveys were completed in May 2022 and December 2022, three and ten months respectively, following the 22 February OCM report. Comparisons between the traffic volumes and average weekly traffic (AWT) since 2018 are provided below:

Lyall S	Lyall Street: Great Eastern Highway to Miller Avenue					
Year	AWT (vehicles/day)	Date				
2022	2793	42.3	8.07	10/12/2022		
2022	2497	41.6	8.24	24/5/2022		
2021	2196	43.9	8.53	26/11/2021		
2020	1470	43.9	5.18	28/10/2020		
2019	1498	43.6	4.33	25/10/2019		
2018	1559	50.13	3.40	5/11/2018		

Lyall S	Lyall Street: Victoria Street to Smiths Avenue				
Year	AWT (vehicles/day)	Date			
2022	2418	53.5	4.76	10/12/2022	
2022	2264	53.5	5.74	24/5/2022	
2021	1871	54.7	6.09	26/11/2021	
2020	1092	53.3	4.97	28/10/2020	
2019	1145	53.8	4.91	25/10/2019	
2018	1219	54.54	4.00	5/11/2018	

Lyall Street: Drummond Street to Stanton Road				
Year	ar AWT 85%ile speed commercial% km/h		Date	
2022	2473	40.5	5.61	10/12/2022
2022	2322	40.1	5.31	24/5/2022
2021	1913	40.9	4.89	26/11/2021
2020	1085	41	5.13	28/10/2020
2019	1178	40.7	5.33	25/10/2019
2018	1232	40.68	3.50	5/11/2018

In summary, the data from the December 2022 traffic counts indicates that speeds are consistent with those previously recorded in November 2021, while the traffic volumes have increased between 27% and 29%. It is relevant to note that the current volumes are still within the maximum desirable criteria of 3,000 vehicles per day for an Access Road (as per the Main Roads WA Road hierarchy classification). The increased traffic volumes can be attributed to relaxed COVID-19 restrictions, increased mobility, Redcliffe Rail and Perth Airport operations.

Based on the most recent traffic counts, the data still indicates that the implementation of additional speed limiting traffic engineering devices are not warranted at this time.

The City will continue to monitor traffic conditions and complete surveys at least once per annum at the same locations and timing for benchmarking purposes.

7. Direct the Chief Executive Officer to place the speed trailer in Lyall Street after the traffic count is undertaken in three months' time.

The City's speed trailer was mobilised in August 2022, with the results presented below:

East to West Direction of travel 19 - 24 August 2022

Number of Vehicles	Speed Recorded km/h	Percentile
3051	0-50	90.9
241	51-55	7.2
50	56-59	1.5
15	60-79	0.4

West to East Direction of travel 24 - 29 August 2022

Number of Vehicles	Speed Recorded km/h	Percentile
2835	0-50	91.7
199	51-55	6.4
42	56-59	1.3
17	60-79	0.6

The results indicate a high order of speed compliance with only 2% of traffic exceeding 55 km/hr.

Petition – Vehicle and Pedestrian Road Safety on Lyall Street, Redcliffe

June 2023 Traffic Data

The City continues to monitor traffic conditions on Lyall Street with the most recent survey being completed in June 2023, details of which were included in the 25 July 2023 Ordinary Council Meeting Minutes at Item 5.1.2.

Lyall St	yall Street: Great Eastern Highway to Miller Avenue			
Year	AWT (vehicles/day)	85%ile speed km/h	Commercial%	Date
2023	2839	50.0	6.30	15/06/2023
2022	2793	42.3	8.07	10/12/2022
2022	2497	41.6	8.24	24/5/2022
2021	2196	43.9	8.53	26/11/2021
2020	1470	43.9	5.18	28/10/2020
2019	1498	43.6	4.33	25/10/2019
2018	1559	50.13	3.40	5/11/2018
Lyall S	treet: Outside 35 &	42A		
2023	2729	54	5.04	15/06/2023
Lyall S	treet: Victoria Stree	t to Smiths Ave	nue	
Year	AWT	85%ile speed	Commercial%	Date
	(vehicles/day)	km/h		
2023	2094	53.1	7.40	15/06/2023
2022	2418	53.5	4.76	10/12/2022
2022	2264	53.5	5.74	24/5/2022
2021	1871	54.7	6.09	26/11/2021
2020	1092	53.3	4.97	28/10/2020
2019	1145	53.8	4.91	25/10/2019
2018	1219	54.54	4.00	5/11/2018
Lyall St	treet: Outside 61A 8	k 62		
2023	2457	51.7	6.16	15/06/2023
Lyall St	treet: Drummond St	reet to Stanton	Road	
Year	AWT (vehicles/day)	85%ile speed km/h	Commercial%	Date
2023	2571	40.1	6.05	15/06/2023
2022	2473	40.5	5.61	10/12/2022
2022	2322	40.1	5.31	24/5/2022
2021	1913	40.9	4.89	26/11/2021
2020	1085	41	5.13	28/10/2020
2019	1178	40.7	5.33	25/10/2019
2018	1232	40.68	3.50	5/11/2018

Table 1 – Lyall Street

Analysis Summary:

Date	Average Volume	Maximum Volume	Average Speed	Maximum Speed
December 2022 (3 locations)	2561	2793	45.4 km/hr	53.5 km/hr
June 2023 (5 locations)	2538	2839 plus 1.7%	49.8 km/hr plus 9.7%	54.0 km/hr

12.3 Special Electors' Meeting Minutes - 29 April 2024

Voting Requirement : Simple Majority

Subject Index : 32/012 - Special Electors' Meeting

Location/Property : N/A

Index

Application Index : N/A Disclosure of any : Nil

Interest

Previous Items : N/A
Applicant : N/A
Owner : N/A

Responsible Division : Corporate and Governance

Council role

Executive The substantial direction setting and oversight role of the

Council e.g. adopting plans and reports, accepting tenders,

directing operations, setting and amending budgets.

Purpose of report

For Council to consider the outcomes and confirm the Minutes of the Special Electors' Meeting held on Monday 29 April 2024 (refer Attachment 12.3.1).

Summary and key issues

In accordance with section 5.33 of the *Local Government Act 1995 (WA)*, decisions made at an electors' meeting, such as that held on Monday 29 April 2024, are to be considered at the next Ordinary Council Meeting. Where Council makes a decision in response to a decision made at an electors' meeting, the reasons for the decision are to be recorded in the minutes of the Council Meeting.

Officer Recommendation

That Council:

1. Affirms that consideration has been given to all motions carried at the Special Electors' Meeting held on Monday 29 April 2024 and provide the below responses pertaining to each motion:

a) Motion 1

- i) Council endorses the installation of traffic calming in accordance with the Main Roads WA approved design associated with the Low Cost Urban Road Safety (LCURS) program on Stanton Road Central Ave to Epsom Ave, as consistent with the budget of \$354,407 adopted in the 2023-24 October Budget Review (WR2420) at the 31 October 2023 Ordinary Council Meeting.
- ii) Council determines that a temporary modal filter at 142 Central Avenue be considered as part of the Redcliffe Area local traffic study.

b) Motion 2

- i) Council determines that Part a) of the electors' decision has already been addressed and no further action of Council is required.
- ii) Council affirms that community engagement in relation to Parts b), c), and d) of Motion 2 will be conducted to inform the Redcliffe local area traffic study.

c) Motion 3

i) Council confirms that the City has already engaged an independent specialist traffic engineering consultant to undertake modelling of the Redcliffe Area local road network.

d) Motion 4

- i) Council affirms that the City's approach to traffic management is to adopt strategic transportation planning using traffic modelling as a primary planning method, and use of the City's warrant system as a local traffic management support tool.
- 2. Direct the Chief Executive Officer to advise the Lead Submitters of the Form 1 of Council's decision under resolution 1 above.

Location

The Special Electors' Meeting decisions relate to traffic studies and management in the locality of Redcliffe.

Consultation

This item is presented for Council to consider the decisions made at the 29 April 2024 Special Electors' Meeting and no consultation is required on the matter.

Strategic Community Plan implications

In accordance with the 2020-2040 Strategic Community Plan:

Goal 2: Connected Belmont

Strategy: 2.1 Design our City so that it is accessible by people of all ages and abilities

Strategy: 2.2 Make our City more enjoyable, connected and safe for walking and cycling

Strategy: 2.3 Facilitate a safe, efficient and reliable transport network

Strategy: 2.4 Promote alternative forms of transport

Goal 5: Responsible Belmont

Strategy: 5.5 Engage and consult the community in decision-making.

Strategy: 5.6 Deliver effective, fair and transparent leadership and decision-

making, reflective of community needs and aspirations.

Policy implications

There are no policy implications associated with this report.

Statutory environment

Local Government Act 1995 (WA)

The Act sets out provisions for Special Electors' Meetings. Section 5.32 of the Local Government Act 1995 (WA) requires that the minutes of the electors' meeting be kept and made available for public inspection before the Council Meeting at which decisions made at the electors' meeting are first considered.

Section 5.33 of the *Local Government Act 1995 (WA)* requires all decisions made at electors' meetings be considered at the next available ordinary council meeting, or, if not possible at a special council meeting called for that purpose,

whichever happens first. The reasons for a decision made at a council meeting in response to a decision made at an electors' meeting are to be recorded in the minutes of the council meeting.

Section 3.50 of the Act sets out provisions for closing a thoroughfare for more than 4 weeks. The requirements include:

- a) Giving local public notice of the proposed closure and inviting submissions
- b) Giving written notice to adjacent properties/landowners
- c) Providing the Commissioner of Main Roads a copy of the notice
- d) Allowing a reasonable time for submissions to be made and consider any submissions made

Section 3.50(6) provides that the Minister may revoke the decision to close a thoroughfare.

City of Belmont Standing Orders Local Law 2017

Part 15 of the Standing Orders Local Law 2017 outlines provisions for making, revoking or changing decisions. In particular, part 15.1(1)(a) specifies limitations on powers to revoke or change decisions where action has been taken to implement a decision.

Part 15.1(2) provides that council may contemplate a motion to revoke or change a decision after it has considered a report by the CEO on the legal and financial consequences of the proposed revocation or change.

Background

A Special Electors' Meeting was held on Monday 29 April 2024 at the City of Belmont Civic Centre, 215 Wright Street, Cloverdale. There were 44 electors and one member of the public in attendance.

The following four motions were passed at the Special Electors' Meeting:

Motion 1:

That the City pause the implementation of permanent traffic calming on Stanton and replace it with a temporary modal filter (e.g. in the form of inexpensive water filled bollards) on Central – at 142 Central, adjacent to the border of Airport land to temporarily restrict airport outbound traffic on Dunreath drive for a 12-month period.

Carried 41 votes to 0

Motion 2:

That prior to the installation of the permanent traffic calming on Stanton, the City convene a community consultation meeting for the purpose of identifying and addressing local Redcliffe resident, school & general community issues and concerns, particularly:

- a) the need to identify safety treatments for school drop off and pick ups and permanent safe pedestrian road crossings.
- b) the need to deter (non-local & rat run) traffic Airport in & out bound from using Epsom Avenue, Durban Street & Hardey Road
- c) the need to stop through (non-local & rat run) traffic problems on Stanton Road, DA6 (particularly Boulder & Bulong) and the West Redcliffe Block*(particularly Morrison, Lyall, Moreing & Victoria)* the West Redcliffe Block being the area bound by Stanton, Tonkin, Great Eastern and Epsom.
- d) the need to temporarily close Bulong at Boorn until an application for multi-storey development approval is progressed on Bulong.

Carried 41 votes to 0

Motion 3:

That prior to the installation of the permanent traffic calming on Stanton, the City engages an independent traffic engineering consultant firm to provide traffic management calming options and recommendations that address the issues and concerns raised, that a supplementary community meeting be convened for presentation of the recommendations and public comment on the recommendations.

Carried 42 votes to 0

Motion 4:

That Council instruct the City to create a formal traffic management policy that for governance and transparency is publicly available on the city's website, that the policy reflects the current 2020 Aust Roads City of Stirling guideline version of the warrant system point scoring that establishes an orderly method to assess priority and need for traffic calming.

Carried 41 votes to 0

Under Section 5.33 of the *Local Government Act 1995 (WA)*, council is required to:

- 1. Consider and determine a response to each of the above decisions of the electors; and
- 2. Provide reasons for each of council's responses.

Each decision from the Special Electors' Meeting has been assessed and corresponding recommendations are provided below for council to consider.

Report

Motion 1

Motion 1 reads as follows:

"That the City pause the implementation of permanent traffic calming on Stanton and replace it with a temporary modal filter (e.g. in the form of inexpensive water filled bollards) on Central – at 142 Central, adjacent to the border of Airport land to temporarily restrict airport outbound traffic on Dunreath drive for a 12-month period."

There are two aspects of this motion for Council to consider:

- 1. Pausing the implementation of permanent traffic calming on Stanton Road; and
- 2. Installing a modal filter at 142 Central Avenue to restrict the flow of traffic through the precinct for a 12-month period.

Each of these are discussed in further detail below.

Pausing the implementation of permanent traffic calming on Stanton Road

In relation to the first aspect, pausing the implementation of permanent traffic calming on Stanton Road would require revocation or a change to a previous decision of Council.

Part 15 of the City's Standing Orders Local Law 2017 outline provisions for making, revoking or changing decisions:

- `15.1 Limitations on powers to revoke or change decisions
- (1) Subject to subsection (2), the Council or a committee is not to consider a motion to revoke or change a decision –

- (a) where, at the time the motion is moved or notice is given, any action has been taken under section 15.2 to implement the decision;'
- (2) The Council or a committee may consider a motion to revoke or change a decision of the kind described in subclause (1)(a) if it has considered a statement of impact prepared by or at the direction of the CEO of legal and financial consequences of the proposed revocation or change.

It is important to consider the reasons for Council's resolutions at the 28 February 2023 Ordinary Council Meeting. The resolutions and reasons are as follows:

Alternative Councilor Motion:

- Present investigation findings to Council on low-cost traffic calming options in May 2023 (as per point 3 on Officer recommendations, page 188 on OCM agenda 28February 2023) so Council may implement change.
- 2. Re-do the traffic count during next available time during the school term.
- 3. Review traffic counts and speeds once Tonkin Gap Project is complete and investigate permanent traffic solutions.
- 4. Investigate the temporary closure of the road at Central Ave after the entrance to the train station and before Dunreath Drive, once Tonkin Gap Project is finalised.
- 5. Implement temporary calming devices to be installed in 2023 between Lyall St and Epsom Ave

Carried Unanimously 8 votes to 0

Reasons:

- 1. The impact of the popular DFO and Costco along with the imminent opening of the train station has resulted in increased traffic on Stanton Road & connecting Second Street which needs to be addressed.
- 2. Two schools and two nursing homes are on these roads and safety should be a priority.
- 3. The traffic count is very high but was conducted from 10-17 December 2022 when both local schools were on holiday.
- 4. Until the Tonkin Gap project is complete in 2024, we cannot tell the accurate impact of traffic on Stanton Rd/Second Street.

The two matters that Council's resolutions address are:

A. Traffic safety

This is evident in Resolution number 1 – to investigate low-cost traffic calming options; and Reason number 2 – prioritising safety having regard for the two schools and two nursing homes in the area.

Council subsequently considered the Low Cost Urban Road Safety (LCURS) proposal and the LCURS project budget of \$354,407 was adopted in the 2023-24 October Budget Review (WR2420) at the 31 October 2023 Ordinary Council Meeting.

B. Amenity for residents

This is evident in Resolution numbers 2, 3, 4 and 5 – to review traffic counts and investigate temporary road closures and temporary calming devices. Reason numbers 1, 3, and 4 indicate increasing traffic is a concern and acknowledges evolving circumstances in the potential patronage increases associated with DFO, Costco and train station. Importantly, Council acknowledged that until the Tonkin Gap project is completed, it is not possible to ascertain long term traffic impacts on amenity for residents.

In light of traffic safety concerns as outlined above, the City has substantially commenced implementation of Council's 28 February 2023 resolutions and has incurred costs of \$88,341 to date on civil design work with a further \$68,756 committed to Western Power for lighting upgrades.

The City has received 40% (\$141,762) of the LCURS funding from Main Roads WA, and has submitted a second 40% claim (\$141,762) with funds to be received in May. Western Power have scheduled to carry out their works in the second week of July 2024 with the City's works scheduled to follow immediately after.

In accordance with Part 15.1(2) of the Standing Orders Local Law 2017 this aspect of the electors' decision may only be contemplated if Council directs the CEO to prepare a report outlining the legal and financial consequences of the proposed revocation or change. At this point, the Standing Orders do not allow for Council to act on this aspect of the electors' decision. More crucially, the LCURS permanent treatment deals with traffic safety concerns that have been verified with traffic data for Stanton Road; as reflected in the reasons for Council's resolutions at the 28 February 2023 Ordinary Council Meeting.

Installing a modal filter at 142 Central Avenue adjacent to the border of Perth Airport land temporarily restrict airport outbound traffic for a 12-month period

In relation to the second aspect of the electors' decision, installing a modal filter at 142 Central Avenue for a 12-month period requires adherence to requirements under Section 3.50 of the *Local Government Act 1995 (WA)* which specifies provisions for closing thoroughfares to vehicles for more than four weeks. The process to provide public notice under Section 3.50(4) of the *Local Government Act 1995 (WA)* for a road closure at 142 Central Ave, and the subsequent consideration of public and stakeholder submissions, would take

several months. If, further to this process, Council resolved to close the road at 142 Central Ave, it is relevant to note that under Section 3.50(6) of the *Local Government Act 1995 (WA)* the Minister could revoke such a decision.

It is noted that this decision of the electors has some alignment to Council's resolution at the 28 February 2023 Ordinary Council Meeting Council to deal with amenity for residents in the area, specifically:

'Investigate the temporary closure of the road at Central Ave after the entrance to the train station and before Dunreath Drive, once Tonkin Gap Project is finalised'.

It is prudent to complete a traffic study to investigate if the rationale for road closure at 142 Central Avenue is sound. The City has recently appointed an independent specialist traffic engineering consultant to undertake modelling of the Redcliffe area local road network which includes Central Avenue to Dunreath Drive. Key stakeholders including Perth Airport, Public Transport Authority, Department of Planning, Lands and Heritage and local businesses will be engaged as part of the consultation as their future developments will be inputs to the model. The temporary closure of Central Ave at 142 Central Avenue is one scenario that will be modelled as part of the study and it is appropriate that this is discussed with the key stakeholders during the traffic study consultation period. The City has therefore commenced implementation of Council's resolution, the traffic study being the initial step in investigating the temporary closure of the road at 142 Central Avenue.

It is anticipated that the Redcliffe Area local traffic study will be completed in October 2024.

Having regard for the above, it is recommended that:

- Council endorses the installation of traffic calming in accordance with the Main Roads WA approved design associated with the Low Cost Urban Road Safety (LCURS) program on Stanton Road – Central Ave to Epsom Ave, as consistent with the budget of \$354,407 adopted in the 2023-24 October Budget Review (WR2420) at the 31 October 2023 Ordinary Council Meeting.
- Council determine that a temporary modal filter at 142 Central Avenue be considered as part of the Redcliffe Area local traffic study.

Motion 2

Motion 2 reads as follows:

"That prior to the installation of the permanent traffic calming on Stanton, the City convene a community consultation meeting for the purpose of identifying

and addressing local Redcliffe resident, school & general community issues and concerns, particularly:

- a) the need to identify safety treatments for school drop off and pick ups and permanent safe pedestrian road crossings.
- b) the need to deter (non-local & rat run) traffic Airport in & out bound from using Epsom Avenue, Durban Street & Hardey Road
- c) the need to stop through (non-local & rat run) traffic problems on Stanton Road, DA6 (particularly Boulder & Bulong) and the West Redcliffe Block*(particularly Morrison, Lyall, Moreing & Victoria)* the West Redcliffe Block being the area bound by Stanton, Tonkin, Great Eastern and Epsom.
- d) the need to temporarily close Bulong at Boorn until an application for multi-storey development approval is progressed on Bulong."

The 28 February 2023 Ordinary Council Meeting resolutions pertaining to Stanton Road traffic were as a response to significant complaints from the community regarding traffic volumes and safety on the road.

Following investigations into low-cost traffic calming options, the City engaged with the community on the proposed Stanton Road/ Second Street Low Cost Urban Road Safety (LCURS) works. Engagement methods included:

- Direct letter drops 138 delivered
- Belmont Connect 585 page views, 254 visitors
- Website news item 126 page views, 90 visitors
- Belmont Bulletin distributed to 21,500 households in the City of Belmont

In relation to Part a) of Motion 2 where electors have determined the need to identify safety treatments for school drop off and pick ups and permanent safe pedestrian road crossings, the City engaged directly with St Maria Goretti School who are supportive of the City's LCURS project. The school has already modified their on-site car parking and introduced a circulating flow regime with one way, left turn access from Morrison St and left turn exit onto Stanton Rd. This system is working well. Further to this, the Principal of St Maria Goretti School is also considering an application to the Department of Transport for a signalised pedestrian crossing on Stanton Road.

The City has also engaged Redcliffe Primary School in relation to a Kiss-and-Ride drop off proposal.

It is considered that Part a) of the electors' decision on Motion 2 has been addressed and no further action is required.

Parts b), c), and d) of Motion 2 relate to the traffic movement and access network for the area.

The City has already engaged a specialist traffic engineering consultant and commenced the traffic modelling for the Redcliffe Area local traffic study. City officers are currently preparing the Stakeholder Engagement Plan for this study. Community engagement for the study will include initial consultation to identify any other traffic concerns in the area, followed by opportunity to comment on the findings of the report upon completion. The community concerns identified in items b), c) and d) of this motion will be addressed in the community consultation for the modelling study.

The indicative timings for the Redcliffe Area local traffic study are as follows:

1. Base Model preparation April – June 2024

2. Option Scenario testing July – September 2024

3. Final Report October 2024

It is intended that community engagement for the Redcliffe Area local traffic study will be conducted in parallel with the Stanton Road/Second Street LCURS works, which are scheduled to commence in mid-July following the completion of Western Power's lighting upgrade works. It is anticipated the works will be completed by the end of August 2024. Following this, the City will undertake further traffic counts in the Redcliffe area to inform the traffic model.

It is recommended that Council affirm that community engagement in relation to Parts b), c), and d) of Motion 2 be conducted to inform the Redcliffe local area traffic study.

Motion 3

Motion 3 reads as follows:

"That prior to the installation of the permanent traffic calming on Stanton, the City engages an independent traffic engineering consultant firm to provide traffic management calming options and recommendations that address the issues and concerns raised, that a supplementary community meeting be convened for presentation of the recommendations and public comment on the recommendations."

As noted earlier in this report, the City has already appointed an independent traffic engineering consultant to undertake the Redcliffe Area local traffic study, and City officers are currently preparing the Stakeholder Engagement Plan associated with the study.

It is recommended that Council confirm that the City has already engaged an independent specialist traffic engineering consultant to undertake modelling of the Redcliffe Area local road network.

Motion 4

Motion 4 reads as follows:

"That Council instruct the City to create a formal traffic management policy that for governance and transparency is publicly available on the City's website, that the policy reflects the current 2020 Aust Roads City of Stirling guideline version of the warrant system point scoring that establishes an orderly method to assess priority and need for traffic calming."

The City's approach to traffic management is to adopt strategic transportation planning using traffic modelling as a primary planning method, and use of the City's warrant system as a local traffic management support tool. In addition, the City will develop a Road Safety Management Plan adopting the template provided by Main Roads WA. These are identified as key actions under the proposed Corporate Business Plan 2024 - 2028.

There are numerous benefits of adopting a strategic transportation planning approach:

- Ability to model broader areas of the transportation network
- Ability to look ahead, identify trends and plan to meet future demands
- Ability to model various traffic management scenarios and their impact on the broader network
- Informs and enhances stakeholder and community engagement
- Informs planning for potential developer contributions towards infrastructure upgrades
- Supports external grant funding applications
- Informs the Long-Term Financial Plan for future projects

The Local Area Traffic Management Warrant System (LATM-WS) is not a strategic planning tool. It is a tool that is used in response to traffic issues that have already been identified. The LATM-WS has a limited focus and does not consider wider area influences – this is acknowledged in the Austroads Guide to Traffic Management Part 8, Local Street Management, 'LATM can be seen as a tool of traffic calming at the local level'. It also does not consider the wider area consequences of implementing local traffic calming measures.

It is recognised that road networks are unique in different localities, and it is difficult to develop a uniform appraisal system that would apply to all areas. It may not therefore be appropriate to apply a warrant system adopted in another local government area. This is acknowledged in the Austroads Guide which states that 'there is no best practice or standard for warrants or setting priorities for LATM'.

The Austroads Guide also provides advice that:

"...warrants for LATM can never be treated as absolute, because judgement about what are desirable and deficient levels of operation of local streets, places and land systems are unavoidably subjective... as wider traffic engineering experience has taught, the use of warrants and other level of service criteria as the sole basis for deciding or not can lead to misunderstandings and criticism in the community'.

The use of the LATM-WS is therefore only recommended to deal with discrete, local problem areas and as an operational tool to support traffic engineering professionals.

There are only three metropolitan WA local governments that have a policy specifying the details of their LATM-WS. It is noted that these policies do not have a consistent approach to the application of the warrant system. They also have specific restrictions on the use of their warrant systems. For example, the City of Fremantle's policy 'Traffic calming priority' limits the use of their warrant system to road lengths less than 500m - this would rule out the use of this warrant system for most of the local roads in Redcliffe.

The wide variance of approach adopted by Perth metropolitan councils to traffic management is reflective of the differing dynamics and circumstances existing across the Perth area. This emphasises that expert traffic engineering discretion in determining suitable traffic management treatments is the appropriate approach towards balanced outcomes.

It is recommended that Council affirms that the City's approach to traffic management is to adopt strategic transportation planning using traffic modelling as a primary planning method, and use of the City's warrant system as a local traffic management support tool.

Financial implications

There are no financial implications evident at this time.

Environmental implications

There are no environmental implications associated with this report.

Social implications

There are no social implications associated with this report.

Attachment details

Attachment No and title

1. Special Electors Meeting 29 April 2024 Minutes [12.3.1 - 8 pages]



Special Electors' Meeting Minutes

Monday 29 April 2024



CITY OF BELMONT

Special Electors' Meeting

Minutes

Table of Contents

Monday 29 April 2024

Item Subject Heading	Page
1 Welcome	5
2 Purpose of Meeting	5
2.1 Request for a Special Meeting of Electors - Stanton Road	5
3 Motions	6
3.1 Motion 1	6
3.2 Motion 2	7
3.3 Motion 3	
3.4 Motion 4	8
4 Closure	8

Alternative Formats

This document is available on the City of Belmont website and can be requested in alternative formats including electronic format by email, in hardcopy both in large and standard print and in other formats as requested. For further information please contact the Community Development team on (08) 9477 7219. For language assistance please contact TIS (Translating and Interpreting Service) on 131 450.

Special Electors' Meeting Monday 29 April 2024

Minutes from the Special Electors' Meeting held in the Function Room, City of Belmont Civic Centre, 215 Wright Street, Cloverdale on Monday 29 April 2024 commencing at 6.30pm.

Minutes

Present

Mayor R Rossi, JP (Presiding Member)
Cr G Sekulla, JP
Cr B Ryan
Cr P Marks
Cr J Davis
Cr C Kulczycki

Mayor
Central Ward
East Ward
East Ward
South Ward
West Ward

In attendance

Mr J Christie Chief Executive Officer

Mr S Downing Director Corporate and Governance

Mr W Loh Director Development and

Communities

Ms M Murphy Director Infrastructure Services
Ms D Dabala Manager Governance and Legal

Mrs J Cherry-Murphy Senior Governance Officer

Ms M Phillips Governance Officer

Ms E Whiteley (dep.7.15pm) Compliance Administrator

Electors

Mr G Acton Ms L McKeiver Ms M McKinnon Mr N Arber Ms T Artie Ms D Mossenson Mr A Bell Mr D Mossenson Ms J Cardozo Mr B O'Hara Mr M Cardozo Ms C Padua Ms T Cardozo Mr R Padua Ms N Celenza Mr G Paull Ms B Dawson Ms K Pumphrey Mr B Due Mr C Rebello Ms M Due Mr M Russell Ms J Gee Ms B Scharfenstein

> Special Electors' Meeting Monday 29 April 2024

Mr M Gillman Mr L Spagnolo Mr J Harris Mr T Teasdale Ms R Heal Mr T Whiting Ms J Hoskin Ms R Williams Mr A Hunt Mr M Williamson Mr N Kingston Mr S Wills Ms P Kingston Ms S Wright Mr J Macri Mr J Yarrow

Mr J Macri Mr J Yarrov
Ms J Macri Mr A York
Ms S Macri Ms D York

Members of the Public (Non-Elector)

Ms L Hollands

Special Electors' Meeting Monday 29 April 2024

1 Welcome

6.30pm The Presiding Member welcomed all those in attendance and declared the meeting open.

The Presiding Member read aloud the Acknowledgement of Country.

Acknowledgement of Country

Before I begin, I would like to acknowledge the Whadjuk Noongar people as the Traditional Owners of this land and pay my respects to Elders past, present and emerging.

I further acknowledge their cultural heritage, beliefs, connection and relationship with this land which continues today.

In accordance with Section 17.2 of the City of Belmont *Standing Orders Local Law 2017*, the Presiding Member informed the meeting, that should any person in attendance wish to participate in the discussions, who is not an elector or a ratepayer, an elector can move a motion in order for this to occur.

No one indicated that they would like the opportunity to participate in the discussion.

2 Purpose of Meeting

2.1 Request for a Special Meeting of Electors - Stanton Road

This Special Electors' Meeting has been called in accordance with Section 5.28 of the *Local Government Act 1995 (WA)* and the matters to be discussed are as follows:

"The City has decided to go into the Stanton roadworks with no traffic modelling, no temporary trial, inadequate community consultation and without Council approval for permanent roadworks. That the City consider an alternative solution, convene a public meeting and create a traffic calming policy. At a Community Meeting held Sunday 10th December 2023, the following 4 motions received overwhelming support for a Special Electors Meeting."

Special Electors' Meeting Monday 29 April 2024

3 Motions

3.1 Motion 1

Officer Recommendation

Mr J Harris moved, Ms N Celenza seconded

That the City pause the implementation of permanent traffic calming on Stanton and replace it with a temporary modal filter (e.g. in the form of inexpensive water filled bollards) on Central – at 142 Central, adjacent to the border of Airport land to temporarily restrict airport outbound traffic on Dunreath drive for a 12-month period.

Carried 41 votes to 0

3.2 Motion 2

Officer Recommendation

Mr B O'Hara moved, Mr M Cardozo seconded

That prior to the installation of the permanent traffic calming on Stanton, the City convene a community consultation meeting for the purpose of identifying and addressing local Redcliffe resident, school & general community issues and concerns, particularly:

- a) the need to identify safety treatments for school drop off and pick ups and permanent safe pedestrian road crossings.
- b) the need to deter (non-local & rat run) traffic Airport in & out bound from using Epsom Avenue, Durban Street & Hardey Road
- c) the need to stop through (non-local & rat run) traffic problems on Stanton Road, DA6 (particularly Boulder & Bulong) and the West Redcliffe Block*(particularly Morrison, Lyall, Moreing & Victoria)* the West Redcliffe Block being the area bound by Stanton, Tonkin, Great Eastern and Epsom.
- d) the need to temporarily close Bulong at Boorn until an application for multi-storey development approval is progressed on Bulong.

Carried 41 votes to 0

3.3 Motion 3

Officer Recommendation

Ms B Scharfenstein moved, Mr R Padua seconded

That prior to the installation of the permanent traffic calming on Stanton, the City engages an independent traffic engineering consultant firm to provide traffic management calming options and recommendations that address the issues and concerns raised, that a supplementary community meeting be convened for presentation of the recommendations and public comment on the recommendations.

Carried 42 votes to 0

7.15pm The Compliance Administrator departed the meeting and did not return.

3.4 Motion 4

Officer Recommendation

Mr B O'Hara moved, Mr J Harris seconded

That Council instruct the City to create a formal traffic management policy that for governance and transparency is publicly available on the city's website, that the policy reflects the current 2020 Aust Roads City of Stirling guideline version of the warrant system point scoring that establishes an orderly method to assess priority and need for traffic calming.

Carried 41 votes to 0

4 Closure

There being no further business, the Presiding Member thanked everyone for their attendance and closed the meeting at 7.49pm.

Special Electors' Meeting Monday 29 April 2024

12.4 Accounts for Payment April 2024

Voting Requirement : Simple Majority

Subject Index : 54/007-Creditors-Payment Authorisations

Location/Property : N/A

Index

Application Index : N/A Disclosure of any : Nil

Interest

Previous Items : N/A Applicant : N/A Owner : N/A

Responsible Division : Corporate and Governance

Council role

Executive The substantial direction setting and oversight role of the

Council e.g. adopting plans and reports, accepting tenders,

directing operations, setting and amending budgets.

Purpose of report

To present to Council the list of expenditure paid for the period 01 April 2024 to 30 April 2024 under delegated authority.

Summary and key issues

A list of payments is presented to the Council each month for confirmation and endorsement in accordance with the *Local Government (Financial Management)* Regulations 1996 (WA).

Officer Recommendation

That the Authorised Payment Listing for April 2024 as provided under Attachment 12.4.1 be received.

Location

Not applicable.

Consultation

There has been no specific consultation undertaken in respect to this matter.

Strategic Community Plan implications

In accordance with the 2020–2040 Strategic Community Plan:

Goal 5: Responsible Belmont

Strategy: 5.2 Manage the City's assets and financial resources in a responsible

manner and provide the best possible services for the community.

Strategy: 5.6 Deliver effective, fair and transparent leadership and decision-

making, reflective of community needs and aspirations.

Policy implications

There are no policy implications associated with this report.

Statutory environment

Regulation 13(1) of the Local Government (Financial Management) Regulations 1996 (WA) states:

"If the local government has delegated to the CEO the exercise of its power to make payments from the municipal fund or the trust fund, a list of accounts paid by the CEO is to be prepared each month showing for each account paid since the last such list was prepared:

- (a) the payee's name;
- (b) the amount of the payment;
- (c) the date of the payment; and
- (d) sufficient information to identify the transaction."
- (3) A list prepared under sub regulation (1) is to be presented to Council at the next ordinary meeting of Council after the list is prepared; and recorded in the minutes of that meeting.

Regulation 13A of the *Local Government (Financial Management) Regulations* 1996 (WA) effective from 1 September 2023 states:

- (1) If a local government has authorised an employee to use a credit, debit or other purchasing card, a list of payments made using the card must be prepared each month showing the following for each payment made since the last such list was prepared
 - (a) the payee's name;
 - (b) the amount of the payment;
 - (c) the date of the payment;
 - (d) sufficient information to identify the payment.
- (2) A list prepared under subregulation (1) must be
 - (a) presented to the council at the next ordinary meeting of the council after the list is prepared; and
 - (b) recorded in the minutes of that meeting.

Background

Council has delegated to the Chief Executive Officer under Delegation 1.1.18 to make payment from the Municipal and Trust Fund account. In accordance with Regulation 13(1) of the *Local Government (Financial Management) Regulations* 1996 (WA), where this power has been delegated, a list of payments each month is to be compiled and presented to Council.

Report

The following summary of payments are recommended for confirmation and endorsement.

Payment type	Payment reference	\$
Municipal Fund Cheques	NIL	0
Municipal Fund EFTs	EF089647-EF090097	6,068,288.85
Municipal Fund Payroll	April 2024	2,019,671.99
Trust Fund EFT	EF089697-EF089861	39,918.70

Total Payments for April 2024		8,127,879.54
-------------------------------	--	--------------

A copy of the Authorised Payment Listing is included as Attachment 12.4.1.

Financial implications

All expenditure included in the Authorised Payment Listing is in accordance with Council's Annual budget.

Environmental implications

There are no environmental implications associated with this report.

Social implications

There are no social implications associated with this report.

Attachment details

Attachment No and title

1. April 2024 payments [**12.4.1** - 8 pages]

6			City of Belmont		
Mary cary on off the Cary on off the Cary on off the Cary on off the Cary on t			Accounts for Payment - April 2024		Compiled : 03/05/24 08:
Pmnt Ref	Date	CR Code	Supplier	Pmnt Amnt	Description
Contractors	Date	OK Code	<u> Зиррне</u>	T mint Amint	Description
F089647	05/04/24	00491	Fujifilm Business Innovation Australia	50.90	Photocopy Expenses
F089648	05/04/24	00707	LoGo Appointments		Labour/Personnel Hire
F089652	05/04/24	01500	Sambanistas Incorporated		Music/Entertainment Expenses - Harmony Week
F089654 F089656	05/04/24 05/04/24	01604 01731	Akwaaba African Drumming Charter Plumbing and Gas		Workshop - Harmony Week Plumbing Maintenance/Supplies
F089659	05/04/24	02411	Allsports Linemarking		Line Marking - Gerry Archer
F089660	05/04/24	02568	Freiberg Office Solutions Pty Ltd		Op Centre - Security Office Fit out
F089661	05/04/24	02844	Chandler Macleod Group Ltd	5,481.78	Labour/Personnel Hire
F089662	05/04/24	03031	Retech Rubber		Belmont Oasis Childcare - Softball Rubber
F089664	05/04/24	03593	Philip Swain	853.33	
F089667 F089668	05/04/24 05/04/24	04529 04579	Southern Cross Care (WA) Inc Mills Recruitment		Independent Living Units - Management Fees Labour/Personnel Hire
F089671	05/04/24	05283	IRP Pty Ltd		Labour/Personnel Hire
F089672	05/04/24	05339	Elliotts Filtration Pty Ltd		Reticulation Parts & Repairs
F089673	05/04/24	05352	Eco Faeries	1,480.00	Music/Entertainment Expenses - Activi-tea
F089675	05/04/24	05840	Commercial Aquatics Australia Pty Ltd		Oasis Expenses - Monthly Maintenance
F089677	05/04/24	06104	Flick Anticimex Pty Ltd		Pest Control
F089678 F089679	05/04/24 05/04/24	06130 06203	Amalgam Recruitment Ngala Boodja Aboriginal Land Care		Labour/Personnel Hire Maintenance of Natural Areas COB
F089680	05/04/24	06528	Diplomatik Pty Ltd		Professional Fees - Recruitment Services
F089681	05/04/24	06541	Tania Ferrier		Art Awards/Exhibition - Artist Workshop
F089682	05/04/24	06554	Made To Be Messy		Community Art Classes - Messy Play Sessions
F089683	05/04/24	06592	Grosvenor Engineering Group		Electrical Contractor - Various Locations
F089684	05/04/24	06608	Robert Walters Pty Ltd		Labour/Personnel Hire
F089685	05/04/24	06635	West to West Group		Building Maintenance - Boardwalk and Retirement Unit
F089686 F089687	05/04/24 05/04/24	06756 06773	Propel Youth Arts WA Incorporated Evolve Talent		Public Art Work Commission Labour/Personnel Hire
F089688	05/04/24	06774	Employment Group		Labour/Personnel Hire
F089690	05/04/24	06795	AMPAC Debt Recovery(WA) Pty Ltd		Professional Fees - Debt Collection
F089700	12/04/24	00118	Australia Post	10,122.64	Postage
F089703	12/04/24	00350	Veolia Environmental Services	534,868.26	Rubbish Removals
F089705	12/04/24	00665	Kennards Hire Pty Ltd		Plant/Equipment Hire
F089706	12/04/24	00707	LoGo Appointments		Labour/Personnel Hire
F089708	12/04/24	01002	RAC Businesswise Vehicle Breakdowns		Plant Parts & Repairs
F089715 F089717	12/04/24 12/04/24	01507 01908	The Pressure King Urban Development Institute of Australia WA		Graffiti Removal - Various Location Professional Fees - UDIA Registration
F089718	12/04/24	02086	Pro AV Solutions (WA)		Audio Visual Upgrade and Care Subscription
F089719	12/04/24	02172	Miss Maud		Catering - Seniors Event
F089721	12/04/24	02410	System Maintenance T/A Systems By Ballantyne	470.69	Plumbing Maintenance/Supplies
F089723	12/04/24	02614	Monsterball Amusements & Hire	890.00	Plant/Equipment Hire - Wiggles n Giggles Inflatables
F089725	12/04/24	02844	Chandler Macleod Group Ltd		Labour/Personnel Hire
F089729	12/04/24 12/04/24	03419	Gott Health		Community Exercise Classes Electrical Contractor - Foster Park
F089732 F089735	12/04/24	03794 04259	Testel Australia Pty Ltd Urbis Pty Ltd	66,000.00	Professional Fees - Strategic Advice - Abernethy Rd Zone 2
F089737	12/04/24	04400	The Freedom Fairies		Music/Entertainment Expenses - Harmony Week
F089739	12/04/24	04484	Yogazoo		Community Exercise Classes
F089741	12/04/24	04693	Allwest Plant Hire Australia Pty Ltd	495.47	Plant/Equipment Hire
F089742	12/04/24	04723	Future Logic	3,740.00	Computer Software Maintenance - Subscription
F089743	12/04/24	04779	One 20 Productions		Plant/Equipment Hire - Harmony Day and Citizenship
F089744	12/04/24	04917	Environmental Industries Pty Ltd		Landscape Maintenance - Ascot Waters
F089745 F089746	12/04/24 12/04/24	05016 05127	Cyclus Pty Ltd Champion Music		Labour/Personnel Hire Music/Entertainment Expenses - Activi-tea
F089747	12/04/24	05127	All4cycling Pty Ltd		Plant Parts & Repairs
F089748	12/04/24	05154	Tanks for Hire		Plant/Equipment Hire
F089749	12/04/24	05427	Horizon West Landscape & Irrigation Pty Ltd		Gardening Maintenance - Various Locations
F089751	12/04/24	05493	Dapth		Computer Software Maintenance - Website Support
F089753	12/04/24	05809	Specialized Cleaning Group t/as Clean Sweep		Weekly Service - Belmont Carparks
F089754	12/04/24	05819	Ritz Drycleaners	•	Cleaning Services
F089755 F089758	12/04/24 12/04/24	05945 06094	Motorola Solutions Australia Pty Ltd Boyan Electrical Services	225.72	Two Way Radio Expenses - Harmony Week Electrical Contractor
F089759	12/04/24	06143	Bravo Marine Services		Plant Parts & Repairs
F089760	12/04/24	06272	Medic Aid WA		First Aid Service
F089763	12/04/24	06368	Grandstand Agency		Music/Entertainment Expenses - Harmony Week
F089765	12/04/24	06429	Jamestown Music Pty Ltd T/As World Class Music		Library - Entertainment Expense - Harmony Week
F089766	12/04/24	06445	Bippity Boppity Brush		Music/Entertainment Expenses - Harmony Week
F089767	12/04/24	06468	Perth Bouncy Castle Hire		Plant/Equipment Hire - Jobs Expo
F089769 F089770	12/04/24 12/04/24	06561 06591	Pinyo Fordham Rlue Tang (WA) T/A The Reef Unit Trust		Professional Fees - Marketing Professional Fees - Faulkner Park Precinct
F089770 F089771	12/04/24	06591	Blue Tang (WA) T/A The Reef Unit Trust Grosvenor Engineering Group		Electrical Contractor - Various Locations
F089771	12/04/24	06608	Robert Walters Pty Ltd		Labour/Personnel Hire
F089773	12/04/24	06623	Glen Flood Group Pty Ltd T/as GFG Consulting		FOGO Customer Service Officer
F089774	12/04/24	06654	Billi Australia Pty Ltd	448.41	Office Equipment Maintenance
F089775	12/04/24	06687	SJC Building Group	8,363.60	Building Maintenance - COB
F089777	12/04/24	06691	Wood Recruitment Pty Ltd		Labour/Personnel Hire
F089778	12/04/24	06699	All G Investments - Total Tint Solutions		Building Maintenance
F089779	12/04/24	06712	Ozipond Solutions		Gardening Maintenance

Pmnt Ref	Date	CR Code	Supplier	Pmnt Amnt	Description
EF089781 EF089782	12/04/24 12/04/24	06765 06773	Vietnamese Community in Australia WA Chapter Inc		Music/Entertainment Expenses - Harmony Week Labour/Personnel Hire
EF089783	12/04/24	06778	Evolve Talent Bilya Booladarlung		Library - Entertainment Expense - Indigenous Dance
EF089784	12/04/24	06815	Deborah Anne Eldridge		Music/Entertainment Expenses - 125 Anniversary
EF089790	19/04/24	00083	Ascot Veterinary Hospital		Pound Expenses
EF089794	19/04/24	00390	Landgate	430.73	GRV'S Metro & Fesa
EF089795	19/04/24	00394	Child & Adolescent Health Service - Dept of Health WA	721.86	Immunisation Expenses
EF089796	19/04/24	00412	Dowsing Group Pty Ltd		Concrete Contractor - Profiling and Concrete Various Locations
EF089798	19/04/24	00613	Qualcon Laboratories Pty Ltd		Core Analysis and Asphalt Testing - Various Location
EF089799	19/04/24	00707	LoGo Appointments		Labour/Personnel Hire
EF089800	19/04/24	00738	Lloyd George Acoustics Pty Ltd		Professional Fees - Consulting
EF089803 EF089806	19/04/24 19/04/24	01002 01712	RAC Businesswise Vehicle Breakdowns Donegan Enterprises Pty Ltd		Plant Parts & Repairs Various Parks Repairs and Maintenance
EF089807	19/04/24	01712	M P Rogers and Associates	1	Professional Fees - Garvey Park Foreshore
EF089810	19/04/24	02411	Allsports Linemarking		Line Marking - Gerry Archer
EF089812	19/04/24	02568	Freiberg Office Solutions Pty Ltd		Op Centre - Security Office Fit out
EF089813	19/04/24	02844	Chandler Macleod Group Ltd	7,061.38	Labour/Personnel Hire
EF089814	19/04/24	02958	Yoshino Sushi	748.61	Catering/Catering Supplies
EF089815	19/04/24	03020	Leighton O'Brien Field Services Pty Ltd	3,316.50	Professional Fees - Testing
EF089816	19/04/24	03142	Redfish Technologies Pty Ltd		Electrical Contractor - Chamber Screen Replacement
EF089817	19/04/24	03543	Labyrinth Constructions		Building Construction - Property Maintenance
EF089819	19/04/24	04120	Randstad Pty Ltd		Labour/Personnel Hire
EF089820 EF089821	19/04/24	04391 04454	Lifeskills Australia FM Contract Solutions Pty Ltd		Professional Fees - Analysis Auditing of Client Sites - February 2024
EF089821 EF089822	19/04/24 19/04/24	04454	FM Contract Solutions Pty Ltd Mills Recruitment		Labour/Personnel Hire
EF089823	19/04/24	04967	Cockburn Party Hire		Plant/Equipment Hire - Harmony Week & Activi-tea
EF089824	19/04/24	05016	Cyclus Pty Ltd		Labour/Personnel Hire
EF089825	19/04/24	05074	Brook & Marsh Pty Ltd		Survey Expenses - Middleton Park
EF089826	19/04/24	05235	Ben Sgherza, Independent Disability Consultant		Professional Fees - Disability Awareness Workshop
EF089827	19/04/24	05283	IRP Pty Ltd	9,725.76	Labour/Personnel Hire
EF089828	19/04/24	05322	Nutrition Nation	467.50	Community Nutrition Classes
EF089829	19/04/24	05346	Kevin Fitzgerald	1,000.00	Music/Entertainment Expenses - Citizenship Ceremony
EF089830	19/04/24	05386	Ballroom Fit		Community Exercise Classes
EF089831	19/04/24	05427	Horizon West Landscape & Irrigation Pty Ltd	648.23	
EF089832	19/04/24	05594	Bamboozled Quizmasters - PBSK Management		Music/Entertainment Expenses
EF089833 EF089834	19/04/24	05855 05985	Rock - n Boptots - Candice Watson		Library - Entertainment Expense
EF089836	19/04/24 19/04/24	06129	Wairua Tipuna Indigenous Performing Arts AKJC Hospitality Group - 8 Yolks Cafe		Music/Entertainment Expenses - Harmony Week Catering/Catering Supplies - Various Events
EF089837	19/04/24	06130	Amalgam Recruitment	4,059.96	
EF089838	19/04/24	06211	Urbii Consulting Pty Ltd		Professional Fees - Traffic Modelling Abernethy Rd
EF089839	19/04/24	06259	Enchanted Characters - Enchanted Stiltwalking		Music/Entertainment Expenses - Harmony Week
EF089841	19/04/24	06528	Diplomatik Pty Ltd	9,583.39	Professional Fees - Recruitment Services
EF089842	19/04/24	06564	Jessica Taylor	681.00	Library - Entertainment Expense - Citizenship Ceremony
EF089843	19/04/24	06674	LG Solutions Pty Ltd	6,435.00	Financial Reporting Templates
EF089844	19/04/24	06691	Wood Recruitment Pty Ltd	1,227.77	Labour/Personnel Hire
EF089845	19/04/24	06751	HFM Asset Management		Building Maintenance - Monthly Licensing Fee
EF089847	19/04/24	06773	Evolve Talent		Labour/Personnel Hire
EF089848	19/04/24	06776	Easy Access Lifts	1	Plant Parts & Repairs - Belmont Oasis
EF089849 EF089851	19/04/24 19/04/24	06789 06807	TC & Sons Enterprise T/A ME Fire Solutions Play in the Past		Fire Equipment/Service - Oasis Fire Hydrant Upgrade Library - Entertainment Expense - Rewind
EF089870	24/04/24	00413	Drive Straight Alignment & Brake Services		Plant Parts & Repairs
EF089871	24/04/24		Hydroquip Pumps		Pump Maintenance - Various Parks
EF089873	24/04/24	01074	Shred - X Pty Ltd		Rubbish Removals
EF089877	24/04/24	01289	Wayne's Windscreens Pty Ltd		Plant Parts & Repairs
EF089878	24/04/24	01411	Award Irrigation Pty Ltd - Award Contracting	1,650.00	Reticulation Installation - Tomatoed Lake - Harmony Event Ground
EF089879	24/04/24	01533	WC Convenience Management	5,462.61	Building Maintenance
EF089882	24/04/24	02234	Blackwell and Associates Pty Ltd	720.00	Professional Fees - Planning
EF089885	24/04/24	03197	West Coast Turf		Turf Maintenance - Faulkner Park
EF089886	24/04/24	03400	Chung Wah Association Inc		Music/Entertainment Expenses - Harmony Week
EF089887	24/04/24	04320	ABM Landscaping		Bricks/Bricklaying - COB
EF089888 EF089889	24/04/24 24/04/24	04529 05016	Southern Cross Care (WA) Inc Cyclus Pty Ltd		Independent Living Units - Management Fees Labour/Personnel Hire
EF089889 EF089890	24/04/24	05016	Rinske Car, Denmark River Textile Conservation Studio	2,859.40	Textile Conservation
EF089891	24/04/24	05703	Vital Interpreting Personnel - Auslan (WA) Pty Ltd		Professional Fees - Auslan Workshop
EF089892	24/04/24	05726	Pool Robotics Perth		Plant Parts & Repairs - Oasis Pool Maintenance
EF089893	24/04/24	05819	Ritz Drycleaners		Cleaning Services
EF089895	24/04/24	06094	Boyan Electrical Services		Electrical Contractor
EF089896	24/04/24	06104	Flick Anticimex Pty Ltd	11,314.60	Pest Control
EF089897	24/04/24	06160	SEEK Limited		Advertising
EF089899	24/04/24	06203	Ngala Boodja Aboriginal Land Care		Maintenance of Natural Areas COB
EF089900	24/04/24	06337	MowScape Pty Ltd		Gardening Contractor - Turf Maintenance
EF089901	24/04/24	06362	Marjan Partitions Pty Ltd t/as M & M Interiors		Building Construction - Gabriel Gardens - Refurbishment
EF089903	24/04/24	06608	Robert Walters Pty Ltd		Labour/Personnel Hire
EF089904	24/04/24	06619	Baaz Security Services Pty Ltd		Security Services
EF089905 EF089906	24/04/24 24/04/24	06623	Glen Flood Group Pty Ltd T/as GFG Consulting Waterlink Elements		FOGO Customer Service Officer Paticulation Parts & Panairs - Filters Maintenance
EF089906 EF089907	24/04/24	06672 06698	Live History		Reticulation Parts & Repairs - Filters Maintenance Historic Magic Workshop
EF089907 EF089910	24/04/24	06795	AMPAC Debt Recovery(WA) Pty Ltd		Professional Fees - Debt Collection
	30/04/24	00795	Bin Bath Australia Pty Ltd		Cleaning Services
EF089914		-0.00	•		-
EF089914 EF089915	30/04/24	00210	Littergrabber - Seaview Orthotics	1,067.99	Tools/Tool Repairs
	30/04/24 30/04/24	00210 00221	Littergrabber - Seaview Orthotics John Hughes Group		Plant Parts & Repairs

Pmnt Ref	Date	CR Code	Supplier	Pmnt Amnt	Description
EF089920 EF089924	30/04/24 30/04/24	00247 00294	CAI Fences City of Canning		Fencing Rubbish Removals
EF089925	30/04/24	00294	Capital Recycling		Rubbish Removals
EF089926	30/04/24	00350	Veolia Environmental Services		Rubbish Removals
EF089927	30/04/24	00358	Hoseco (WA) Pty Ltd	140.41	Plant Parts & Repairs
EF089928	30/04/24	00412	Dowsing Group Pty Ltd	119,133.67	Concrete Contractor - Profiling and Concrete Various Locations
EF089931	30/04/24	00501	Infor Global Solutions (ANZ) Pty Ltd	2,332.00	Computer Software Maintenance - Consultation Fee
EF089933	30/04/24	00613	Qualcon Laboratories Pty Ltd		Core Analysis and Asphalt Testing - Various Location
EF089936	30/04/24	00699	Marketforce Pty Ltd		Advertising & Printing
EF089938	30/04/24	00726	T - Quip	· ·	Plant Parts & Repairs
EF089939	30/04/24	00736	McLeods		Legal Expenses
EF089940 EF089941	30/04/24	00784	Bucher Municipal	·	Plant Parts & Repairs Plant Parts & Repairs
EF089941	30/04/24	00815 00830	New Town Toyota Canon Production Printing Australia Pty Ltd		Photocopy Expenses
EF089944	30/04/24	00859	Cannington Mazda(Prev Parkland Mazda)		Plant Parts & Repairs
EF089945	30/04/24	00931	Sonic HealthPlus Pty Ltd	·	Pre Employment Medicals
EF089946	30/04/24	00972	Repco Auto Parts		Plant Parts & Repairs
EF089947	30/04/24	00988	Reece Australia Pty Ltd	899.25	Plumbing Maintenance/Supplies
EF089948	30/04/24	00989	PAV Perth Audiovisual - Royal Pride Pty Ltd	650.10	Plant Parts & Repairs - Rivervale Room
EF089949	30/04/24	01059	Sledgehammer Concrete Cutting Service	457.29	Concrete Contractor - Profiling and Concrete
EF089951	30/04/24	01082	Sparks Refrigeration and Airconditioning		Airconditioning/Refrigeration Maintenance
EF089952	30/04/24	01088	Sports Turf Technology Pty Ltd	·	Turf Renovation Report
EF089953	30/04/24	01090	St John Ambulance Australia Inc		First Aid Service
EF089954	30/04/24	01110	Downer EDI Works Pty Ltd		Road Building Contractor - FBS Bitumen Towie Street
EF089955 EF089956	30/04/24 30/04/24	01112 01138	Sunny Industrial Brushware E & M J Rosher Pty Ltd		Plant Parts & Repairs Plant Parts & Repairs
EF089957	30/04/24	01186	ZircoDATA Pty Ltd		Records Storage
EF089958	30/04/24	01192	Martins Trailer Parts Pty Ltd		Plant Parts & Repairs
EF089959	30/04/24	01201	Truckline		Plant Parts & Repairs
EF089961	30/04/24	01233	Stihl Shop Redcliffe		Tools/Tool Repairs
EF089963	30/04/24	01237	Wren Oil		Rubbish Removals
EF089964	30/04/24	01243	WARP Pty Ltd	101,141.57	Traffic Control - Various Locations
EF089968	30/04/24	01317	WA Hino Sales & Service	1,179.00	Plant Parts & Repairs
EF089970	30/04/24	01409	BCA Consultants Pty Ltd		Refrigeration Maintenance - Civic Centre Chiller Unit
EF089971	30/04/24	01507	The Pressure King		Graffiti Removal - Various Location
EF089976	30/04/24	01712	Donegan Enterprises Pty Ltd	454.92	Various Parks Repairs and Maintenance
EF089977 EF089978	30/04/24 30/04/24	01713 01714	M P Rogers and Associates Total Eden Pty Ltd - Nutrien Water		Professional Fees - Garvey Park Foreshore Reticulation Parts & Repairs
EF089979	30/04/24	01714	Charter Plumbing and Gas		Plumbing Maintenance/Supplies
EF089980	30/04/24	01772	Data3 Limited		Computer Software Maintenance - Cisco ISE
EF089981	30/04/24	02023	YMCA of Perth Youth and Community Services Inc		Provision of Youth Services - March 2023
EF089982	30/04/24	02049	NVMS - Noise and Vibration Measurement Systems		Plant Parts & Repairs - Licence
EF089983	30/04/24	02050	Austraffic WA		Traffic Control - Surveys
EF089985	30/04/24	02161	Supercrane Service Parts & Training Pty Ltd	684.75	Plant Parts & Repairs
EF089986	30/04/24	02207	Wilson Security	134,227.83	Security Services
EF089987	30/04/24	02303	Ultimo Catering and Events	3,653.90	Catering - Council Dinner
EF089991	30/04/24	02387	Triton Electrical Contractors Pty Ltd		Electrical Contractor
EF089992	30/04/24	02410	System Maintenance T/A Systems By Ballantyne	· ·	Plumbing Maintenance/Supplies
EF089993	30/04/24	02425	Prestige Alarms	7,426.10	Security Services
EF089995 EF089996	30/04/24 30/04/24	02458 02589	Technology One Ltd Zenien		Computer Software Maintenance - Complete BPA's Security Services
EF089997	30/04/24	02589	Dunbar Services WA Pty Ltd		Cleaning Services
EF089997 EF089998	30/04/24	02672	Ruah Community Services		Preventive Domestic Violence Services
EF089999	30/04/24	02779	Natural Area Holdings Pty Ltd	·	Gardening Maintenance
EF090000	30/04/24	02837	GLG Greenlife Group		Verge Mowing - Various Parks
EF090001	30/04/24	02958	Yoshino Sushi		Catering/Catering Supplies
EF090003	30/04/24	03366	Daimler Trucks Perth	3,422.54	Plant Parts & Repairs
EF090004	30/04/24	03464	Bridgestone Australia Ltd	1,479.86	Plant Parts & Repairs
EF090005	30/04/24	03498	Talis Consultants Pty Ltd		Professional Fees - Design
EF090006	30/04/24		Classic Tree Services	10001701	Tree Pruning Within CoB
EF090008		03504			
	30/04/24	03707	Access Unlimited International Pty Ltd	856.46	Plant Parts & Repairs
EF090010	30/04/24 30/04/24	03707 03824	Access Unlimited International Pty Ltd Konica Minolta	856.46 7,221.08	Plant Parts & Repairs Photocopy Expenses
EF090010 EF090011	30/04/24 30/04/24 30/04/24	03707 03824 03941	Access Unlimited International Pty Ltd Konica Minolta Metro Bee Services	856.46 7,221.08 415.00	Plant Parts & Repairs Photocopy Expenses Bee Removal
EF090010 EF090011 EF090014	30/04/24 30/04/24 30/04/24 30/04/24	03707 03824 03941 04105	Access Unlimited International Pty Ltd Konica Minolta Metro Bee Services Cleanflow Environmental Solutions	856.46 7,221.08 415.00 15,536.54	Plant Parts & Repairs Photocopy Expenses Bee Removal Drainage Maintenance
EF090010 EF090011 EF090014 EF090015	30/04/24 30/04/24 30/04/24 30/04/24 30/04/24	03707 03824 03941 04105 04115	Access Unlimited International Pty Ltd Konica Minolta Metro Bee Services Cleanflow Environmental Solutions Denada Surveys Pty Ltd	856.46 7,221.08 415.00 15,536.54 1,259.50	Plant Parts & Repairs Photocopy Expenses Bee Removal Drainage Maintenance Survey Expenses - Tree Survey
EF090010 EF090011 EF090014	30/04/24 30/04/24 30/04/24 30/04/24	03707 03824 03941 04105	Access Unlimited International Pty Ltd Konica Minolta Metro Bee Services Cleanflow Environmental Solutions Denada Surveys Pty Ltd Total Green Recycling Pty Ltd	856.46 7,221.08 415.00 15,536.54 1,259.50 1,372.96	Plant Parts & Repairs Photocopy Expenses Bee Removal Drainage Maintenance Survey Expenses - Tree Survey Rubbish Removals
EF090010 EF090011 EF090014 EF090015 EF090016	30/04/24 30/04/24 30/04/24 30/04/24 30/04/24 30/04/24	03707 03824 03941 04105 04115 04131	Access Unlimited International Pty Ltd Konica Minolta Metro Bee Services Cleanflow Environmental Solutions Denada Surveys Pty Ltd	856.46 7,221.08 415.00 15,536.54 1,259.50 1,372.96 726.00	Plant Parts & Repairs Photocopy Expenses Bee Removal Drainage Maintenance Survey Expenses - Tree Survey
EF090010 EF090011 EF090014 EF090015 EF090016 EF090017	30/04/24 30/04/24 30/04/24 30/04/24 30/04/24 30/04/24 30/04/24	03707 03824 03941 04105 04115 04131 04211	Access Unlimited International Pty Ltd Konica Minolta Metro Bee Services Cleanflow Environmental Solutions Denada Surveys Pty Ltd Total Green Recycling Pty Ltd Triodia Scanning Services	856.46 7,221.08 415.00 15,536.54 1,259.50 1,372.96 726.00 7,297.37	Plant Parts & Repairs Photocopy Expenses Bee Removal Drainage Maintenance Survey Expenses - Tree Survey Rubbish Removals Survey Expenses
EF090010 EF090011 EF090014 EF090015 EF090016 EF090017 EF090018	30/04/24 30/04/24 30/04/24 30/04/24 30/04/24 30/04/24 30/04/24 30/04/24	03707 03824 03941 04105 04115 04131 04211 04302	Access Unlimited International Pty Ltd Konica Minolta Metro Bee Services Cleanflow Environmental Solutions Denada Surveys Pty Ltd Total Green Recycling Pty Ltd Triodia Scanning Services Southern Cross Housing Ltd	856.46 7,221.08 415.00 15,536.54 1,259.50 1,372.96 726.00 7,297.37	Plant Parts & Repairs Photocopy Expenses Bee Removal Drainage Maintenance Survey Expenses - Tree Survey Rubbish Removals Survey Expenses Independent Living Units - Management Fess
EF090010 EF090011 EF090014 EF090015 EF090016 EF090017 EF090018 EF090019	30/04/24 30/04/24 30/04/24 30/04/24 30/04/24 30/04/24 30/04/24 30/04/24 30/04/24	03707 03824 03941 04105 04115 04131 04211 04302 04391	Access Unlimited International Pty Ltd Konica Minolta Metro Bee Services Cleanflow Environmental Solutions Denada Surveys Pty Ltd Total Green Recycling Pty Ltd Triodia Scanning Services Southern Cross Housing Ltd Lifeskills Australia	856.46 7,221.08 415.00 15,536.54 1,259.50 1,372.96 726.00 7,297.37 209.00 5,747.50	Plant Parts & Repairs Photocopy Expenses Bee Removal Drainage Maintenance Survey Expenses - Tree Survey Rubbish Removals Survey Expenses Independent Living Units - Management Fess Professional Fees - Analysis
EF090010 EF090011 EF090014 EF090015 EF090016 EF090016 EF090017 EF090018 EF090019 EF090020 EF090023 EF090024	30/04/24 30/04/24 30/04/24 30/04/24 30/04/24 30/04/24 30/04/24 30/04/24 30/04/24 30/04/24 30/04/24 30/04/24	03707 03824 03941 04105 04115 04131 04211 04302 04391 04400 04496	Access Unlimited International Pty Ltd Konica Minolta Metro Bee Services Cleanflow Environmental Solutions Denada Surveys Pty Ltd Total Green Recycling Pty Ltd Triodia Scanning Services Southern Cross Housing Ltd Lifeskills Australia The Freedom Fairies Azure Painting Pty Ltd Brenda Greenfield	856.46 7,221.08 415.00 15,536.54 1,259.50 726.00 7,297.37 209.00 5,747.50 4,840.00	Plant Parts & Repairs Photocopy Expenses Bee Removal Drainage Maintenance Survey Expenses - Tree Survey Rubbish Removals Survey Expenses Independent Living Units - Management Fess Professional Fees - Analysis Music/Entertainment Expenses - Harmony Week Painting Contractor - Various Parks Music/Entertainment Expenses - 125th Anniversary
EF090010 EF090011 EF090014 EF090015 EF090016 EF090017 EF090018 EF090020 EF090020 EF090020 EF090023 EF090024 EF090025	30/04/24 30/04/24 30/04/24 30/04/24 30/04/24 30/04/24 30/04/24 30/04/24 30/04/24 30/04/24 30/04/24 30/04/24 30/04/24	03707 03824 03941 04105 04115 04131 04211 04302 04391 04400 04496 04580 04594	Access Unlimited International Pty Ltd Konica Minolta Metro Bee Services Cleanflow Environmental Solutions Denada Surveys Pty Ltd Total Green Recycling Pty Ltd Triodia Scanning Services Southern Cross Housing Ltd Lifeskills Australia The Freedom Fairies Azure Painting Pty Ltd Brenda Greenfield Website Weed and Pest W A Pty Ltd	856.46 7,221.08 415.00 15,536.54 1,259.50 726.00 7,297.37 209.00 5,747.50 4,840.00 500.00	Plant Parts & Repairs Photocopy Expenses Bee Removal Drainage Maintenance Survey Expenses - Tree Survey Rubbish Removals Survey Expenses Independent Living Units - Management Fess Professional Fees - Analysis Music/Entertainment Expenses - Harmony Week Painting Contractor - Various Parks Music/Entertainment Expenses - 125th Anniversary Weed Control - COB
EF090010 EF090011 EF090014 EF090015 EF090016 EF090017 EF090018 EF090019 EF090020 EF090020 EF090020 EF090023 EF090024 EF090026	30/04/24 30/04/24 30/04/24 30/04/24 30/04/24 30/04/24 30/04/24 30/04/24 30/04/24 30/04/24 30/04/24 30/04/24 30/04/24 30/04/24	03707 03824 03941 04105 04115 04131 04211 04302 04391 04400 04496 04580 04594	Access Unlimited International Pty Ltd Konica Minolta Metro Bee Services Cleanflow Environmental Solutions Denada Surveys Pty Ltd Total Green Recycling Pty Ltd Triodia Scanning Services Southern Cross Housing Ltd Lifeskills Australia The Freedom Fairies Azure Painting Pty Ltd Brenda Greenfield Website Weed and Pest W A Pty Ltd Skate Sculpture	856.46 7,221.08 415.00 15,536.54 1,259.50 726.00 7,297.37 209.00 5,747.50 4,840.00 500.00 21,214.56	Plant Parts & Repairs Photocopy Expenses Bee Removal Drainage Maintenance Survey Expenses - Tree Survey Rubbish Removals Survey Expenses Independent Living Units - Management Fess Professional Fees - Analysis Music/Entertainment Expenses - Harmony Week Painting Contractor - Various Parks Music/Entertainment Expenses - 125th Anniversary Weed Control - COB Professional Fees - Audit - Belmont Skate Park
EF090010 EF090011 EF090014 EF090015 EF090016 EF090017 EF090018 EF090019 EF090020 EF090020 EF090023 EF090024 EF090026 EF090026 EF090026 EF090027	30/04/24 30/04/24 30/04/24 30/04/24 30/04/24 30/04/24 30/04/24 30/04/24 30/04/24 30/04/24 30/04/24 30/04/24 30/04/24 30/04/24 30/04/24	03707 03824 03941 04105 04115 04131 04211 04302 04391 04400 04594 04594	Access Unlimited International Pty Ltd Konica Minolta Metro Bee Services Cleanflow Environmental Solutions Denada Surveys Pty Ltd Total Green Recycling Pty Ltd Triodia Scanning Services Southern Cross Housing Ltd Lifeskills Australia The Freedom Fairies Azure Painting Pty Ltd Brenda Greenfield Website Weed and Pest W A Pty Ltd Skate Sculpture Instant Products Hire	856.46 7,221.08 415.00 15,536.54 1,259.50 726.00 7,297.37 209.00 5,747.50 4,840.00 500.00 21,214.56 4,224.00 4,106.30	Plant Parts & Repairs Photocopy Expenses Bee Removal Drainage Maintenance Survey Expenses - Tree Survey Rubbish Removals Survey Expenses Independent Living Units - Management Fess Professional Fees - Analysis Music/Entertainment Expenses - Harmony Week Painting Contractor - Various Parks Music/Entertainment Expenses - 125th Anniversary Weed Control - COB Professional Fees - Audit - Belmont Skate Park Plant/Equipment Hire - Event Portable Toilets
EF090010 EF090011 EF090014 EF090015 EF090016 EF090017 EF090018 EF090019 EF090020 EF090023 EF090024 EF090024 EF090025 EF090026 EF090027 EF090027	30/04/24 30/04/24 30/04/24 30/04/24 30/04/24 30/04/24 30/04/24 30/04/24 30/04/24 30/04/24 30/04/24 30/04/24 30/04/24 30/04/24 30/04/24 30/04/24	03707 03824 03941 04105 04115 04131 04211 04302 04391 04400 04496 04580 04594 04634	Access Unlimited International Pty Ltd Konica Minolta Metro Bee Services Cleanflow Environmental Solutions Denada Surveys Pty Ltd Total Green Recycling Pty Ltd Triodia Scanning Services Southern Cross Housing Ltd Lifeskills Australia The Freedom Fairies Azure Painting Pty Ltd Brenda Greenfield Website Weed and Pest W A Pty Ltd Skate Sculpture Instant Products Hire 3 Monkeys Audiovisual	856.46 7,221.08 415.00 15,536.54 1,259.50 7,26.00 7,297.37 209.00 5,747.50 4,840.00 500.00 21,214.56 4,224.00 4,106.30 148,280.00	Plant Parts & Repairs Photocopy Expenses Bee Removal Drainage Maintenance Survey Expenses - Tree Survey Rubbish Removals Survey Expenses Independent Living Units - Management Fess Professional Fees - Analysis Music/Entertainment Expenses - Harmony Week Painting Contractor - Various Parks Music/Entertainment Expenses - 125th Anniversary Weed Control - COB Professional Fees - Audit - Belmont Skate Park Plant/Equipment Hire - Event Portable Toilets Belmont Glasshouse - AV Fit Out
EF090010 EF090011 EF090011 EF090015 EF090015 EF090016 EF090017 EF090018 EF090020 EF090020 EF090023 EF090024 EF090025 EF090026 EF090026 EF090027 EF090028 EF090028	30/04/24 30/04/24 30/04/24 30/04/24 30/04/24 30/04/24 30/04/24 30/04/24 30/04/24 30/04/24 30/04/24 30/04/24 30/04/24 30/04/24 30/04/24 30/04/24 30/04/24	03707 03824 03941 04105 04115 04131 04211 04302 04391 04400 04496 04580 04594 04634 04634 04637 04693	Access Unlimited International Pty Ltd Konica Minolta Metro Bee Services Cleanflow Environmental Solutions Denada Surveys Pty Ltd Total Green Recycling Pty Ltd Triodia Scanning Services Southern Cross Housing Ltd Lifeskills Australia The Freedom Fairies Azure Painting Pty Ltd Brenda Greenfield Website Weed and Pest W A Pty Ltd Skate Sculpture Instant Products Hire 3 Monkeys Audiovisual Allwest Plant Hire Australia Pty Ltd	856.46 7,221.08 415.00 15,536.54 1,259.50 7,26.00 7,297.37 209.00 5,747.50 4,840.00 500.00 21,214.56 4,224.00 4,106.30 148,280.00 5,225.00	Plant Parts & Repairs Photocopy Expenses Bee Removal Drainage Maintenance Survey Expenses - Tree Survey Rubbish Removals Survey Expenses Independent Living Units - Management Fess Professional Fees - Analysis Music/Entertainment Expenses - Harmony Week Painting Contractor - Various Parks Music/Entertainment Expenses - 125th Anniversary Weed Control - COB Professional Fees - Audit - Belmont Skate Park Plant/Equipment Hire - Event Portable Toilets Belmont Glasshouse - AV Fit Out Plant/Equipment Hire - March 2024
EF090010 EF090011 EF090011 EF090014 EF090015 EF090016 EF090017 EF090018 EF0900019 EF090020 EF090020 EF090024 EF090025 EF090026 EF090026 EF090026 EF090027 EF090027 EF090028 EF090029 EF090029	30/04/24 30/04/24 30/04/24 30/04/24 30/04/24 30/04/24 30/04/24 30/04/24 30/04/24 30/04/24 30/04/24 30/04/24 30/04/24 30/04/24 30/04/24 30/04/24 30/04/24 30/04/24 30/04/24	03707 03824 03941 04105 04115 04131 04211 04302 04391 04409 04580 04594 04634 04645 04677 04693 04729	Access Unlimited International Pty Ltd Konica Minolta Metro Bee Services Cleanflow Environmental Solutions Denada Surveys Pty Ltd Total Green Recycling Pty Ltd Triodia Scanning Services Southern Cross Housing Ltd Lifeskills Australia The Freedom Fairies Azure Painting Pty Ltd Brenda Greenfield Website Weed and Pest W A Pty Ltd Skate Sculpture Instant Products Hire 3 Monkeys Audiovisual Allwest Plant Hire Australia Pty Ltd Fremantle Commercial Diving Pty Ltd	856.46 7,221.08 415.00 15,536.54 1,259.50 726.00 7,297.37 209.00 5,747.50 4,840.00 500.00 21,214.56 4,224.00 4,106.30 148,280.00 5,225.00 26,024.24	Plant Parts & Repairs Photocopy Expenses Bee Removal Drainage Maintenance Survey Expenses - Tree Survey Rubbish Removals Survey Expenses Independent Living Units - Management Fess Professional Fees - Analysis Music/Entertainment Expenses - Harmony Week Painting Contractor - Various Parks Music/Entertainment Expenses - 125th Anniversary Weed Control - COB Professional Fees - Audit - Belmont Skate Park Plant/Equipment Hire - Event Portable Toilets Belmont Glasshouse - AV Fit Out Plant/Equipment Hire - March 2024 Annual Maintenance - Oasis Pool
EF090010 EF090011 EF090014 EF090015 EF090016 EF090018 EF090019 EF090020 EF090020 EF090023 EF090024 EF090025 EF090027 EF090027 EF090027 EF090028 EF090028 EF090028 EF090028 EF090028 EF090030 EF090030	30/04/24 30/04/24 30/04/24 30/04/24 30/04/24 30/04/24 30/04/24 30/04/24 30/04/24 30/04/24 30/04/24 30/04/24 30/04/24 30/04/24 30/04/24 30/04/24 30/04/24 30/04/24 30/04/24 30/04/24	03707 03824 03941 04105 04115 04131 04211 04302 04391 04406 04580 04594 04634 04645 04673 04729 04794	Access Unlimited International Pty Ltd Konica Minolta Metro Bee Services Cleanflow Environmental Solutions Denada Surveys Pty Ltd Total Green Recycling Pty Ltd Triodia Scanning Services Southern Cross Housing Ltd Lifeskills Australia The Freedom Fairies Azure Painting Pty Ltd Brenda Greenfield Website Weed and Pest W A Pty Ltd Skate Sculpture Instant Products Hire 3 Monkeys Audiovisual Allwest Plant Hire Australia Pty Ltd Fremantle Commercial Diving Pty Ltd Stiles Electrical Services Pty Ltd	856.46 7,221.08 415.00 15,536.54 1,259.50 726.00 7,297.37 209.00 5,747.50 4,840.00 500.00 21,214.56 4,224.00 4,106.30 148,280.00 5,225.00 26,024.24 63,046.69	Plant Parts & Repairs Photocopy Expenses Bee Removal Drainage Maintenance Survey Expenses - Tree Survey Rubbish Removals Survey Expenses Independent Living Units - Management Fess Professional Fees - Analysis Music/Entertainment Expenses - Harmony Week Painting Contractor - Various Parks Music/Entertainment Expenses - 125th Anniversary Weed Control - COB Professional Fees - Audit - Belmont Skate Park Plant/Equipment Hire - Event Portable Toilets Belmont Glasshouse - AV Fit Out Plant/Equipment Hire - March 2024 Annual Maintenance - Oasis Pool Electrical Contractor - Sports Lighting Miles Park
EF090010 EF090011 EF090011 EF090015 EF090015 EF090016 EF090018 EF090019 EF090020 EF090020 EF090023 EF090024 EF090025 EF090026 EF090026 EF090027 EF090027 EF090028 EF090029 EF090029	30/04/24 30/04/24 30/04/24 30/04/24 30/04/24 30/04/24 30/04/24 30/04/24 30/04/24 30/04/24 30/04/24 30/04/24 30/04/24 30/04/24 30/04/24 30/04/24 30/04/24 30/04/24 30/04/24	03707 03824 03941 04105 04115 04131 04211 04302 04391 04409 04580 04594 04634 04645 04677 04693 04729	Access Unlimited International Pty Ltd Konica Minolta Metro Bee Services Cleanflow Environmental Solutions Denada Surveys Pty Ltd Total Green Recycling Pty Ltd Triodia Scanning Services Southern Cross Housing Ltd Lifeskills Australia The Freedom Fairies Azure Painting Pty Ltd Brenda Greenfield Website Weed and Pest W A Pty Ltd Skate Sculpture Instant Products Hire 3 Monkeys Audiovisual Allwest Plant Hire Australia Pty Ltd Fremantle Commercial Diving Pty Ltd	856.46 7,221.08 415.00 15,536.54 1,259.50 726.00 7,297.37 209.00 5,747.50 4,840.00 500.00 21,214.56 4,224.00 4,106.30 148,280.00 5,225.00 26,024.24 63,046.69 18,945.85	Plant Parts & Repairs Photocopy Expenses Bee Removal Drainage Maintenance Survey Expenses - Tree Survey Rubbish Removals Survey Expenses Independent Living Units - Management Fess Professional Fees - Analysis Music/Entertainment Expenses - Harmony Week Painting Contractor - Various Parks Music/Entertainment Expenses - 125th Anniversary Weed Control - COB Professional Fees - Audit - Belmont Skate Park Plant/Equipment Hire - Event Portable Toilets Belmont Glasshouse - AV Fit Out Plant/Equipment Hire - March 2024 Annual Maintenance - Oasis Pool

Pmnt Ref	Date	CR Code	Supplier	Pmnt Amnt	Description
EF090038	30/04/24	05090	Elan Energy Matrix Pty Ltd		Rubbish Removals
EF090040	30/04/24	05283	IRP Pty Ltd		Labour/Personnel Hire
EF090041	30/04/24	05308	Modern Motor Trimmers		Plant Parts & Repairs
EF090042	30/04/24	05339	Elliotts Filtration Pty Ltd		Reticulation Parts & Repairs
EF090044	30/04/24	05427	Horizon West Landscape & Irrigation Pty Ltd		Gardening Maintenance - Various Locations
EF090046	30/04/24	05523	Go Doors Pty Ltd		Building Maintenance - Various Locations
EF090047	30/04/24	05568	Allstate Kerbing and Concrete		Kerbing Contractor - Various Locations
EF090048	30/04/24	05642	Steve's Sand Sifting for Playground Services	4,528.70	Sand Sifting - Various Parks
EF090049	30/04/24	05692	Newground Water Services Pty Ltd		Turf Maintenance - Belmont Oval
EF090050	30/04/24	05738	Double G (WA) Pty Ltd t/as Think Water Perth		Irrigation Maintenance
EF090051	30/04/24	05771	Alsco Pty Ltd		Cleaning Services
EF090052	30/04/24	05776	Level 5 Design Pty Ltd		Professional Fees - Planning
EF090053	30/04/24	05809	Specialized Cleaning Group t/as Clean Sweep		Weekly Service - Belmont Carparks
EF090054	30/04/24 30/04/24	05840	Commercial Aquatics Australia Pty Ltd	8,438.82	Oasis Expenses - Monthly Maintenance
EF090056		05897	HopgoodGanim Lawyers	2,750.00	Legal Expenses - Hub Lease Template
EF090057	30/04/24	05920	Boults Black and White Light		Electrical Contractor - Harmony Week
EF090058	30/04/24	05944	Delron Cleaning Pty Ltd - Ventia	1,479.51	Cleaning Services - Various Locations
EF090060	30/04/24 30/04/24	06067 06094	TK Elevator Australia Pty Ltd		Building Maintenance Electrical Contractor
EF090062 EF090063			Boyan Electrical Services		
	30/04/24	06104	Flick Anticimex Pty Ltd		Pest Control
EF090064	30/04/24	06130	Amalgam Recruitment	2,029.98	
EF090065	30/04/24	06146	SpacetoCo Pty Ltd		Bespoke Marketing Materials Maintenance of Natural Areas COB
EF090067 EF090068	30/04/24	06203	Ngala Boodja Aboriginal Land Care 366 Solutions Ptv Ltd		
		06210	•		Computer Software Maintenance - Workflows & Automation Systems
EF090069	30/04/24	06276	Efficient Site Services (WA)		Building Maintenance Plant/Equipment Hire - April 2024
EF090070		06282	Dell Financial Services Pty Ltd		
EF090071	30/04/24 30/04/24	06293	Free Fire Maintenance Services Pty Ltd		Fire Equipment/Service
EF090072			Prestige Property Maintenance		Building Maintenance - Netball Court
EF090073	30/04/24	06345	SoCo Studios - Travis Hayto Photography Chaiceana Phylad		Photography/Framing Expenses
EF090074 EF090075	30/04/24 30/04/24	06377 06389	Choiceone Pty Ltd Netstar Australia Pty Ltd		Labour/Personnel Hire Security Services
					,
EF090076	30/04/24	06393	Stantec Australia Pty Ltd		Belmont Oasis - Backboard Update
EF090077	30/04/24	06422	Art Display Hire		Art Awards/Exhibition - Panels Deposit
EF090078	30/04/24	06458	ES2 Pty Ltd		Computer Software Maintenance
EF090080	30/04/24	06528	Diplomatik Pty Ltd		Professional Fees - Recruitment Services
EF090081	30/04/24	06561	Pinyo Fordham	280.00	Professional Fees - Marketing
EF090082	30/04/24	06580	Omnicom Media Group	21,889.88	Advertising
EF090083	30/04/24	06582	AKT Constructions (WA) Pty Ltd		Museum Demountable & E - Waste Shed Design
EF090084	30/04/24	06591	Blue Tang (WA) T/A The Reef Unit Trust		Professional Fees - Faulkner Park Precinct
EF090085	30/04/24	06592	Grosvenor Engineering Group		Electrical Contractor - Various Locations
EF090087	30/04/24	06654	Billi Australia Pty Ltd		Office Equipment Maintenance
EF090089	30/04/24	06691	Wood Recruitment Pty Ltd	2,397.08	Labour/Personnel Hire
EF090090	30/04/24	06697	Common Ground Trails Pty Ltd		Professional Fees - Garvey Park Trail Development Plan
EF090091	30/04/24	06718	Empire Roofing Services		Building Maintenance - Various Locations
EF090092	30/04/24	06737	Advanced Building Engineers - ABE		
EF090093	30/04/24	06740	3E Consulting Engineers Pty Ltd		Provision of Electrical Engineering
EF090094	30/04/24	06750	Access Without Barriers	182,440.20	COB Retirement Village Refurbishment
EF090095	30/04/24	06773	Evolve Talent	7,607.06	Labour/Personnel Hire
EF090096	30/04/24	06799	Vicinity Real Estate Licence	1,100.00	Advertising - FOGO
	Contractors 1	otal		4,203,500.48	
Credit Card 231					
EF089862	23/04/24		Library Ideas,LLC		Audio Books
EF089862	23/04/24	03526	TIMG INCL LITSUPPORT		Local Government Act 1995
EF089862	23/04/24	03526	Company Director		Subscription
EF089862	23/04/24	03526	AIG		Travel Insurance
EF089862	23/04/24	03526	C R Warne Trophies		Ceremonial Items
EF089862	23/04/24	03526	Qantas Airways		Flights - PIA Congress 2024
EF089862	23/04/24	03526	Town of Cambridge		Parking
EF089862	23/04/24	03526	Dept of Justice		Court Filing Fee
EF089862	23/04/24	03526	Creative Hand Engraving		Mayoral Chain Engraving
EF089862	23/04/24	03526	Google		Subscription
EF089862	23/04/24	03526	Try Booking		CBCA WA Tickets
	Credit Card 2	310 Total		9,365.24	
Credit Card 473		0			0 / 5
EF089865	23/04/24	06409	The Westin Melbourne		Conference Expenses
EF089865	23/04/24	06409	Cabfare		Conference Expenses - Taxi
EF089865	23/04/24	06409	Live Payments		Conference Expenses - Taxi
EF089865	23/04/24	06409	Spotto		Conference Expenses - Taxi
EF089865	23/04/24	06409	News Pty Ltd		Subscription
EF089865	23/04/24		Dept of Justice		Court Filing Fee - Outstanding Rates
EF089865	23/04/24	06409	Chat GPT		Membership Fee
EF089865	23/04/24	06409	Dept of Justice		Court Filing Fee - Outstanding Rates
EF089865	23/04/24	06409	Asic		Company Search
EF089865	23/04/24	06409	Google		Subscription
EF089865	23/04/24	06409	Qantas Airways		Conference Expenses
EF089865	23/04/24	06409	Company Director		Membership Fee
EF089865	23/04/24	06409	AIG Australia		Conference Expenses - Travel Insurance
	Credit Card 4	739 Total		7,040.50	
Credit Card 799					
	23/04/24	05121	Dept of Justice		Court Filing Fee - Outstanding Rates
EF089863					
EF089863 EF089863 EF089863	23/04/24 23/04/24	05121 05121	Dept of Justice City of Perth Parking		Court Filing Fee - Outstanding Rates Parking

Pmnt Ref	Date	CR Code	Supplier	Pmnt Amnt	Description		
	Credit Card 7	996 Total		12,182.56			
Credit Card 83 EF089864	23/04/24	06342	Kogon	4 104 00	Staff Phones		
EF089864	23/04/24	06342	Kogan Event Listing		Advertising		
EF089864	23/04/24	06342	Event Listing		Advertising		
EF089864	23/04/24	06342	Adobe Systems	263.99	Subscription		
EF089864	23/04/24	06342	Facebook	1,250.00	Advertising		
EF089864	23/04/24	06342	Adobe Systems		Subscription		
EF089864 EF089864	23/04/24 23/04/24	06342 06342	Microsoft Campaign Monitors		Subscription Subscription		
EF089864	23/04/24	06342	Twilio Sendgrid	30.74	·		
EF089864	23/04/24	06342	Event Listing		Advertising		
EF089864	23/04/24	06342	Eventbrite Org Sub	29.00	Subscription		
EF089864	23/04/24	06342	Google		Subscription		
EF089864	23/04/24	06342	Facebook	99.43	3		
EF089864	23/04/24 Credit Card 8	06342	Facebook	1,250.00 10,549.82	Advertising		
Fuels and Utilit		300 TOTAL		10,549.82			
EF089645	05/04/24	00042	Alinta Energy	541.05	Light, Power, Gas		
EF089646	05/04/24	00323	John Christie				
EF089650	05/04/24	01252	Water Corporation	200.61	Water, Annual & Excess		
EF089651	05/04/24	01274	Synergy		Light, Power, Gas		
EF089699	12/04/24	00042	Alinta Energy		Light, Power, Gas		
EF089711 EF089713	12/04/24 12/04/24	01252 01274	Water Corporation Synergy	1,537.14 8,769.36	Water, Annual & Excess		
EF089713 EF089722	12/04/24	01274	Synergy Western Power	41,341.51	Light, Power, Gas Light, Power, Gas		
EF089724	12/04/24	02471	Ampol - Caltex		Fuel, Oil, Additives		
EF089730	12/04/24	03592	Steven Harling		Fuel, Oil, Additives		
EF089764	12/04/24	06424	Telstra Limited		Phone/Internet expenses		
EF089804	19/04/24	01252	Water Corporation	14,934.59	Water, Annual & Excess		
EF089805	19/04/24	01274	Synergy	119,637.65	Light, Power, Gas		
EF089840	19/04/24	06424	Telstra Limited		'		
EF089866 EF089875	24/04/24 24/04/24	00042 01252	Alinta Energy Water Corporation	1,917.80	Light, Power, Gas Water, Annual & Excess		
EF089908	24/04/24	06707	Motorpass 1617 - WEX Card Fee		Fuel, Oil, Additives		
EF089908	24/04/24	06707	Motorpass - 5911 - WEX Card Fee		Fuel, Oil, Additives		
EF089908	24/04/24	06707	Motorpass - 0085 - Coles Express Perth	95.50	Fuel, Oil, Additives		
EF089908	24/04/24	06707	Motorpass - 0591 - BP Express	367.05	Fuel, Oil, Additives		
EF089908	24/04/24	06707	Motorpass - 6934 - WEX Card Fee		Fuel, Oil, Additives		
EF089908	24/04/24	06707	Motorpass - 9327 - BP Welshpool		Fuel, Oil, Additives		
EF089908 EF089908	24/04/24 24/04/24	06707 06707	Motorpass - 6978 - WEX Card Fee		Fuel, Oil, Additives		
EF089908	24/04/24	06707	Motorpass - 2466 - BP Bibra Lake Motorpass - 5578 - Puma Burswood		Fuel, Oil, Additives Fuel, Oil, Additives		
EF089908	24/04/24	06707	Motorpass - 5523 - Coles Express Cloverdale		Fuel, Oil, Additives		
EF089908	24/04/24	06707	Motorpass - 4232 - WEX Card Fee		Fuel, Oil, Additives		
EF089908	24/04/24	06707	Motorpass - 1411 - 7 Eleven Carlisle	155.86	Fuel, Oil, Additives		
EF089908	24/04/24	06707	Motorpass - 1611 - Coles Express Cloverdale		Fuel, Oil, Additives		
EF089908	24/04/24	06707	Motorpass - 2823 - Ampol Morley		Fuel, Oil, Additives		
EF089908 EF089908	24/04/24 24/04/24	06707 06707	Motorpass - 1178 - BP Express Carlisle Motorpass - 5974 - Coles Express Cloverdale	288.59 118.65	• •		
EF089908	24/04/24	06707	Motorpass - 7657 - Coles Express Cloverdale		Fuel, Oil, Additives		
EF089908	24/04/24	06707	Motorpass - 9084 - BP Carlisle		Fuel, Oil, Additives		
EF089908	24/04/24	06707	Motorpass - 2681 - Coles Express Cloverdale		Fuel, Oil, Additives		
EF089908	24/04/24	06707	Motorpass - 7944 - Coles Express Cloverdale		Fuel, Oil, Additives		
EF089908	24/04/24	06707	Motorpass - 3289 - Caltex Welshpool		Fuel, Oil, Additives		
EF089908	24/04/24	06707	Motorpass - 5561 - BP Carlisle		Fuel, Oil, Additives		
EF089908 EF089908	24/04/24 24/04/24	06707 06707	Motorpass - 5103 - WEX Card Fee Motorpass - 5818 - 7 Eleven Lansdale		Fuel, Oil, Additives Fuel, Oil, Additives		
EF089908 EF089908	24/04/24	06707	Motorpass - 9157 - Caltex Mount Lawley		Fuel, Oil, Additives Fuel, Oil, Additives		
EF089908	24/04/24	06707	Motorpass - 1893 - Ampol Midvale		Fuel, Oil, Additives		
EF089908	24/04/24	06707	Motorpass - 3239 - Ampol Karrinyup		Fuel, Oil, Additives		
EF089908	24/04/24	06707	Motorpass - 7149 - WEX Card Fee		Fuel, Oil, Additives		
EF089908	24/04/24	06707	Motorpass - 5173 - Coles Express Cloverdale		Fuel, Oil, Additives		
EF089908	24/04/24	06707	Motorpass - 3748 - BP Carlisle		Fuel, Oil, Additives		
EF089908 EF089908	24/04/24 24/04/24	06707 06707	Motorpass - 1754 - WEX Card Fee Motorpass - 5447 - WEX Card Fee		Fuel, Oil, Additives Fuel, Oil, Additives		
EF089908	24/04/24	06707	Motorpass - 2710 - Caltex Mount Lawley		Fuel, Oil, Additives		
EF089908	24/04/24	06707	Motorpass - 9603 - Atlas Fuel Ascot		Fuel, Oil, Additives		
EF089908	24/04/24	06707	Motorpass - 1917 - WEX Card Fee		Fuel, Oil, Additives		
EF089908	24/04/24	06707	Motorpass - 6284 - Caltex Mount Lawley		Fuel, Oil, Additives		
EF089908	24/04/24	06707	Motorpass - 9357 - Ampol Forrestdale		Fuel, Oil, Additives		
EF089908	24/04/24	06707	Motorpass - 1615 - Coles Express Bull creek		Fuel, Oil, Additives		
EF089908 EF089908	24/04/24 24/04/24	06707	Motorpass - 3839 - Ampol Belmont		Fuel, Oil, Additives Fuel, Oil, Additives		
EF089908 EF089908	24/04/24	06707 06707	Motorpass - 3847 - BP Mindarie Motorpass - 2474 - WEX Card Fee		Fuel, Oil, Additives Fuel, Oil, Additives		
EF089908	24/04/24	06707	Motorpass - 4361 - Liberty Gosnells		Fuel, Oil, Additives		
EF089908	24/04/24	06707	Motorpass - 3567 - WEX Card Fee		Fuel, Oil, Additives		
EF089908	24/04/24	06707	Motorpass - 6390 - Ampol Bentley		Fuel, Oil, Additives		
EF089908	24/04/24	06707	Motorpass - 4083 - United Kewdale	74.69	Fuel, Oil, Additives		
EF089908	24/04/24	06707	Motorpass - 5625 - Coles Express Cloverdale		Fuel, Oil, Additives		
EF089908	24/04/24	06707	Motorpass - 4201 - Ampol Ascot		Fuel, Oil, Additives		
EF089908	24/04/24	06707	Motorpass - 7886 - Ampol Kingsley	221.01	Fuel, Oil, Additives		

Pmnt Ref	Date	CR Code	Supplier	Pmnt Amnt	Description
EF089908	24/04/24	06707	Motorpass - 5490 - Ampol Bunbury	314.88	• •
EF089908	24/04/24	06707	Motorpass - 5997 - BP Cannington		Fuel, Oil, Additives
EF089908	24/04/24 24/04/24	06707 06707	Motorpass - 4031 - Vibe Bayswater	1	Fuel, Oil, Additives Fuel, Oil, Additives
EF089908 EF089908	24/04/24	06707	Motorpass - 0034 - Ampol Murdoch Motorpass - 0091 - Ampol Applecross	259.77	• •
EF089908	24/04/24	06707	Motorpass - 4565 - Ampol Willetton	244.29	Fuel, Oil, Additives
EF089908	24/04/24	06707	Motorpass - 3741 - Ampol Belmont	84.91	Fuel, Oil, Additives
EF089908	24/04/24	06707	Motorpass - 0327 - B Express Carlisle	123.90	Fuel, Oil, Additives
EF089908	24/04/24	06707	Motorpass - 0177 - WEX Card Fee	3.00	Fuel, Oil, Additives
EF089908	24/04/24	06707	Motorpass - 1658 - WEX Card Fee	3.00	Fuel, Oil, Additives
EF089908	24/04/24	06707	Motorpass - 6153 - WEX Card Fee	3.00	Fuel, Oil, Additives
EF089908	24/04/24	06707	Motorpass - 7033 - Caltex Upper Swan		Fuel, Oil, Additives
EF089908	24/04/24	06707	Motorpass - 7872 - WEX Card Fee		Fuel, Oil, Additives
EF089908	24/04/24	06707	Motorpass - 5317 - Atlas Fuel Ascot		Fuel, Oil, Additives
EF089908 EF089908	24/04/24 24/04/24	06707 06707	Motorpass - 6117 - Coles Express Cloverdale Motorpass - 4903 - Better Choice Stratton	484.91 174.82	1 1
EF089908	24/04/24	06707	Motorpass - 2562 - WEX Card Fee		Fuel, Oil, Additives
EF089908	24/04/24	06707	Motorpass - 3517 - WEX Card Fee		Fuel, Oil, Additives
EF089908	24/04/24	06707	Motorpass - 4060 - Coles Express Bayswater		Fuel, Oil, Additives
EF089908	24/04/24	06707	Motorpass - 0387 - WEX Card Fee	3.00	
EF089908	24/04/24	06707	Motorpass - 1187 - Puma Burswood	122.50	Fuel, Oil, Additives
EF089908	24/04/24	06707	Motorpass - 6973 - Ampol Murdoch	73.81	Fuel, Oil, Additives
EF089908	24/04/24	06707	Motorpass - 3142 - Coles Express Banksia Grove	351.08	Fuel, Oil, Additives
EF089908	24/04/24	06707	Motorpass - 5189 - WEX Card Fee	3.00	Fuel, Oil, Additives
EF089908	24/04/24	06707	Motorpass - 9357 - WEX Card Fee	3.00	
EF089908	24/04/24	06707	Motorpass - 4878 - WEX Card Fee		Fuel, Oil, Additives
EF089908	24/04/24	06707	Motorpass - 4886 - WEX Card Fee	1	Fuel, Oil, Additives
EF089921 EF089965	30/04/24 30/04/24	00264	Castrol Australia Pty Ltd		
	30/04/24	01252	Water Corporation	9,098.48	Water, Annual & Excess
EF089967 EF090086	30/04/24	01274 06614	Synergy Oracle Customer Management Solutions	2,102.04 3,308.23	Light, Power, Gas Phone/Internet expenses
L1 030000	Fuels and Uti		Oracle Customer Management Colutions	269,641.04	1 Hone/Internet expenses
Materials	. aoio ana oa			200,011101	
EF089657	05/04/24	01955	Image Extra - Starmix Holdings Pty Ltd	1,182.50	Building Material - Bollards
EF089663	05/04/24	03144	COS Complete Office Supplies Pty Ltd	606.29	Stationery & Printing
EF089665	05/04/24	03660	Safe T Card Australia Pty Ltd	107.80	Safety Clothing/Equipment
EF089666	05/04/24	04373	Reach Communications Pty Ltd	189.00	Publications/Newspapers - Subscription
EF089676	05/04/24	06084	Asphaltech Pty Ltd	108,492.90	Asphalt - Abernethy Road
EF089689	05/04/24	06793	Get Home Safe	660.00	Computer Software - Base Safety Licenses
EF089701	12/04/24	00203	BOC Gases Australia Ltd	19.80	Welding Equipment/Supplies
EF089702	12/04/24	00317	Coles Supermarkets Aust Pty Ltd	252.41	Groceries
EF089704	12/04/24	00664	Kmart Australia Limited	35.50	Stationery & Printing
EF089707	12/04/24	00832	Officeworks	225.80	Stationery & Printing
EF089709	12/04/24	01019	Barmah Hats	586.30	Safety Clothing/Equipment
EF089710	12/04/24	01093	SAI Global Limited	6,579.39	Data Storage - Renewal - I2I Books/CDs/DVDs
EF089712 EF089726	12/04/24 12/04/24	01265 02862	Westbooks James Bennett Pty Ltd	221.75	Books/CDs/DVDs Books/CDs/DVDs
EF089728	12/04/24	03144	COS Complete Office Supplies Pty Ltd	702.22	Stationery & Printing
EF089733	12/04/24	03856	SEM Distribution - newspaper delivery	231.00	Publications/Newspapers
EF089734	12/04/24	04036	CleverPatch Pty Ltd	108.31	Craft/Display Materials
EF089736	12/04/24	04394	JB Hi - Fi Belmont Forum - Library purchases		Books/CDs/DVDs
EF089738	12/04/24	04470	Arts Law Centre of Australia	480.00	Membership Renewal
EF089740	12/04/24	04491	Woolworths Group - Functions/Catering only	157.08	Groceries
EF089750	12/04/24	05432	Bloomin Boxes	100.00	Flowers
EF089752	12/04/24	05520	Teacher Superstore	159.87	Books/CDs/DVDs
EF089756	12/04/24	05980	Finishing WA		Stationery & Printing
EF089761	12/04/24	06346	Southern Chronicles		Publications/Newspapers - Notice
EF089762	12/04/24	06365	Spice Digital Imaging Pty Ltd	308.00	Bollard Sleeves
EF089776	12/04/24	06690	Urbsol	3,300.00	Survey - Traffic Study
EF089789	19/04/24 19/04/24	00009	Cafe Corporate		Groceries Wolding Equipment/Supplies
EF089792 EF089793	19/04/24	00203 00317	BOC Gases Australia Ltd Coles Supermarkets Aust Pty Ltd	142.81 406.15	Welding Equipment/Supplies Groceries
EF089793 EF089808	19/04/24	01983	Whistlers Products Pty Ltd	246.40	Groceries Groceries
EF089809	19/04/24	02201	Neverfail Springwater Limited		Beverages
EF089811	19/04/24	02498	City of South Perth	1	Impound Cats & Dogs - Jan24 & Feb24
EF089818	19/04/24	03856	SEM Distribution - newspaper delivery	1	Publications/Newspapers
EF089846	19/04/24	06768	SignBiz WA	154.00	
EF089850	19/04/24	06800	The Aivish Family Trust T/as Fruit Break	1,211.20	Groceries
EF089868	24/04/24	00285	City of Armadale	287.32	Printing Services
EF089869	24/04/24	00311	Cloverdale Hardware and Western Supply	57.44	Hardware
EF089872	24/04/24	00976	Richgro Garden Products & Amazon Soils	182.88	Gardening Maintenance
EF089876	24/04/24	01263	West Australian Newspapers Ltd	293.37	Publications/Newspapers
EF089881	24/04/24	01906	Frazzcon Enterprises	1,187.32	-
EF089884	24/04/24	02862	James Bennett Pty Ltd	276.53	Books/CDs/DVDs
EF089894	24/04/24	05966	Light Application Pty Ltd	6,688.00	
EF089898	24/04/24	06201	C - Wise		Gardening - Plants/Supplies
EF089902	24/04/24	06589	OverDrive Australia Pty Ltd	362.98	
EF089909 EF089912	24/04/24	06794	Perth Tactiles Pty Ltd		Building Material
EF089912 EF089913	30/04/24 30/04/24	00132 00185	Bolinda Publishing Pty Ltd Benara Nurseries	410.72 4,163.72	
EF089918	30/04/24	00185	Bunnings Group Ltd	2,218.29	Hardware
EF089919	30/04/24	00231	Bunzl Limited	4,499.37	Cleaning Products
	23/0 //LT			.,400.01	i

Pmnt Ref	Date	CR Code	Supplier	Pmnt Amnt	Description
EF089922	30/04/24	00278	Chefmaster Australia	1,444.73	ii
EF089923	30/04/24	00285	City of Armadale		Printing Services
EF089929	30/04/24	00475	Saferight Pty Ltd		Safety Inspection & Recertification
EF089930 EF089934	30/04/24 30/04/24	00480 00617	Forestvale Trees Pty Ltd		Gardening - Assorted Trees Craft/Display Materials
EF089935	30/04/24	00617	Jacksons Drawing Supplies Pty Ltd Jason Signmakers	824.07	Signs
EF089937	30/04/24	00723	Marindust Sales		Playground Equipment - Miles Park
EF089943	30/04/24	00850	Pacific Safety Wear Malaga	858.78	
EF089950	30/04/24	01073	Spotlight Pty Ltd		Craft/Display Materials
EF089960	30/04/24	01202	Tudor House (WA) Pty Ltd		Promotional Items - Civic Centre Flags
EF089969	30/04/24	01398	Winc Australia Pty Ltd	2,095.27	Stationery & Printing
EF089972	30/04/24	01568	Allstate Safety Products	184.80	Safety Clothing/Equipment
EF089973	30/04/24	01570	Blackwoods	818.82	Hardware
EF089984	30/04/24	02088	Lock Stock & Farrell Locksmith		Hardware
EF089988	30/04/24	02320	Ambius Indoor Plants	5,596.48	-
EF089990	30/04/24	02382	Perth Timber Co Pty Ltd		Building Material - Bollards
EF089994	30/04/24	02431	ASB Branded Merchandise - ASB Marketing Pty Ltd		Promotional Items - Walking Group
EF090002 EF090007	30/04/24 30/04/24	03144 03630	COS Complete Office Supplies Pty Ltd Direct Trades Supply Pty Ltd	908.91	Stationery & Printing Hardware
EF090012	30/04/24	04053	Totally Workwear TWW	1,619.44	Safety Clothing/Equipment
EF090021	30/04/24	04471	Booktopia		Books/CDs/DVDs
EF090022	30/04/24	04491	Woolworths Group - Functions/Catering only		Groceries
EF090036	30/04/24	05010	Kyocera Document Solutions Australia		Stationery & Printing
EF090037	30/04/24	05082	Accidental Health and Safety Perth		Medical/First Aid Supplies
EF090043	30/04/24	05402	Heatley Sales Pty Ltd		Safety Clothing/Equipment
EF090045	30/04/24	05465	QBD Books	601.33	Books/CDs/DVDs
EF090055	30/04/24	05890	Living Turf		Gardening - Turf Maintenance
EF090059	30/04/24	05992	Corsign WA	2,348.50	-
EF090061	30/04/24	06084	Asphaltech Pty Ltd		Asphalt - Various Locations
EF090066	30/04/24	06197	Ceejay Precision Engineering		Metal Goods
EF090079	30/04/24	06521	Lucindas Everlastings	2,900.00	Gardening - Plants/Supplies
EF090088	30/04/24	06681	Prefet Pty Ltd T/A Minuteman Press Perth	5,430.12	Stationery & Printing - Various Events
Other	Materials Total	ai I		393,148.22	
EF089658	05/04/24	02377	Faulkner Park Board Management	14 842 39	Faulkner Park Board Management Monthly Contribution
EF089670	05/04/24	05076	Belmont Saints Squash & Sports Club		Community Contribution Fund
EF089691	05/04/24	06801	Western Australian Naturalists' Club		Grants General - Community Contribution Fund
EF089692	05/04/24	99998	Aboroginal Family Legal Services		Application Fee
EF089693	05/04/24	99998	Group Support Pty Ltd	677.61	Rates Refund
EF089694	05/04/24	99998	Thomas Webb	400.00	Sports Donation
EF089695	05/04/24	99998	Tammy Casey - Behalf of Tory D'Asessio	400.00	Sports Donation
EF089696	05/04/24	99998	Nadia Bundu	400.00	Sports Donation
EF089716	12/04/24	01683	Sally De La Cruz	132.10	Staff Reimbursement
EF089720	12/04/24	02368	Belmont Senior Citizens Club Inc		Reimbursements - Community Bus Fuel
EF089727	12/04/24	03071	Department of Transport - Vehicle Owner Searches		Vehicle Ownership Searches
EF089757	12/04/24	06002	Arts Hub Australia Pty Ltd		Membership Fee
EF089768	12/04/24 12/04/24	06474 99998	Vend Ltd Cameltow S L Barnett		Subscription Tauties Charges
EF089785 EF089788	18/04/24	01236	Department of Fire and Emergency Services	132.00 440,056.89	Towing Charges Emergency Services Levy
EF089801	19/04/24	00795	LGISWA	2,000.00	Insurance Premiums - Excess
EF089802	19/04/24	00898	Property Council of Australia WA Division		Membership Fee - Partner Lunch
EF089855	19/04/24	99998	Christine Anne Stevens		Rates Refund
EF089856	19/04/24	99998	Lukas Truong		Sports Donation
EF089857	19/04/24	99998	Kiren J Webster		Sports Donation
EF089858	19/04/24	99998	Robert and Desiree Fell	400.00	Sports Donation
EF089859	19/04/24	99998	John Alexander Lleedan		Rates Refund
EF089860	19/04/24	99998	Ironfish Perth		Rates Refund
EF089867	24/04/24	00169	Belmont Business Enterprise Centre Inc		Accommodation Support MOU
EF089874	24/04/24	01236	Department of Fire and Emergency Services		Emergency Services Levy
EF089880	24/04/24	01599	WA Rangers Association Inc		Membership Fee
EF089883	24/04/24	02377	Faulkner Park Board Management		Faulkner Park Board Management Monthly Contribution
EF089911	30/04/24	01244	Western Australian Treasury Corporation		Loan Repayment
EF089932 EF089962	30/04/24 30/04/24	00610 01236	ID Consulting Pty Ltd Department of Fire and Emergency Services	18,150.00	Subscription Emergency Services Levy
EF089966	30/04/24	01236	Perth Racing - WA Turf Club		Line Marking Sponsorship Reimbursements
EF089989	30/04/24	02377	Faulkner Park Board Management		Faulkner Park Board Management Additional Contribution
EF090009	30/04/24	03773	Belmont Districts Football Club		Reimbursement of Turf Line Marking
EF090013	30/04/24	04079	Belmont Men's Shed Inc		Refurbish Theatre Seats
EF090098	30/04/24	99998	Bethaney Elyce Nixon		Rates Refund
EF090099	30/04/24	99998	Cooper Truong		Sports Donation
EF090100	30/04/24	99998	Jerome Taingahue	800.00	Sports Donation
EF090101	30/04/24	99998	Shelford Construction	765.02	Application Fee
	Other Total			1,140,402.78	
Property, Plan					
EF089674	05/04/24	05766	PPC Practical Peripherals Corp Pty Ltd		Computer Hardware
EF089714	12/04/24	01287	Datanet Asia Pacific Pty Ltd - The Barcode Store		Computer Hardware
EF089835	19/04/24	06111	Esel Pty Ltd t/as MWave		Computer Hardware
EF090031	19/04/24	04739	Dexion		Office Furniture - Hub Shelving
EF090039	19/04/24	05207	Department of Planning, Lands and Heritage		Land Purchase - Sale and Amalgation Fee
Salarioo#Mar-	Property, Pla	nt & Equipn	ient rotal	12,004.60	
Salaries/Wage WG000424	04/04/24	COB	City of Belmont Payroll	2 000 20	Salaries/Wages
** 0000424	04/04/24	COB	ony or Delinioner ayron	∠,∪0∪.∠8	odianos wayes

	1				
Pmnt Ref	Date	CR Code	Supplier	Pmnt Amnt	Description
WG040424	04/04/24	COB	City of Belmont Payroll	,,,,,,,,,,,,,,,,,,,,,,,,,,,,,,,,,,,,,,,	Salaries/Wages
WG110424	11/04/24	COB	City of Belmont Payroll	710,941.71	Salaries/Wages
EF089786	17/04/24	99971	SuperChoice	145,512.15	Superannuation Contribution
EF089787	18/04/24	99971	SuperChoice	144,660.21	Superannuation Contribution
WG180424	18/04/24	COB	City of Belmont Payroll	157,063.72	Salaries/Wages
EF089852	19/04/24	99952	Child Support Agency	2,969.34	Salaries/Wages
EF089853	19/04/24	99954	City of Belmont Social Club	765.00	Salaries/Wages
EF089854	19/04/24	99962	LGRCEU - WA Shire Councils Union	308.00	Salaries/Wages
WG240424	24/04/24	COB	City of Belmont Payroll	702,481.93	Salaries/Wages
	Salaries/Wag	es Total		2,019,671.99	
Training and C	onferences				
EF089649	05/04/24	00953	Planning Institute of Australia Limited	405.00	Training
EF089653	05/04/24	01599	WA Rangers Association Inc	2,300.00	Conference Expenses
EF089655	05/04/24	01660	Local Government Planners Association	260.00	Training
EF089669	05/04/24	04977	WARP Training Australia Pty Ltd	550.00	Training
EF089731	12/04/24	03760	Wilmot Loh	170.64	Conference Expenses
EF089791	19/04/24	00107	Environmental Health Australia (WA)	3,050.00	Conference Expenses
EF089797	19/04/24	00429	Economic Development Australia Ltd	66.00	Training
EF089974	30/04/24	01605	ATM Australian Training Management	985.00	Training
EF089975	30/04/24	01609	First 5 Minutes Pty Ltd	811.97	Training
EF090097	30/04/24	06832	Samphire Rottnest	1,855.00	Conference Expenses
	Training and	Conference	s Total	10,453.61	
MUNI Total				8,087,960.84	
Trust Funds					
EF089697	10/04/24	154102	Building and Energy - Building Services Levy	22,514.70	Building and Energy - Building Services Levy
EF089698	10/04/24	164040	Department of Planning DAP fees	17,239.00	Department of Planning DAP fees
EF089861	22/04/24	164040	Department of Planning DAP fees	165.00	Department of Planning DAP fees
	Trust Funds	Total		39,918.70	
TRUST Total				39,918.70	
Grand Total				8,127,879.54	
				8,127,879.54	
			Breakdown - Cheques :	-	
			EFT:	8,127,879.54	

12.5 Monthly Financial Report for April 2024

Voting Requirement : Absolute Majority

Subject Index : 32-009 Financial Operating Statements

Location/Property Index : N/A
Application Index : N/A
Disclosure of any Interest : N/A
Previous Items : N/A
Applicant : N/A
Owner : N/A

Responsible Division : Corporate and Governance

Council role

Executive The substantial direction setting and oversight role of the

Council e.g. adopting plans and reports, accepting tenders,

directing operations, setting and amending budgets.

Purpose of report

To provide Council with relevant monthly financial information for the 2023-24 financial year.

Summary and key issues

The following report includes a concise list of material variances for the month ending 30 April 2024.

This report also contains proposed budget amendments relating to the refurbishment of the Faulkner Park Retirement Village Clubhouse, the NatureLink Program and the replacement of streetlighting at Gabriel Gardens independent living units.

Officer Recommendation

That Council:

- 1. Receives the Monthly Financial Reports as at 30 April 2024 as included in Attachment 12.5.1.
- 2. Adopts the following amendment to the 2023-24 budget relating to the refurbishment of the Faulkner Park Retirement Village Clubhouse:

Account	Account Desc.	Current Budget	Proposed Budget	Movement
BB2410-30-1279	Faulkner Park Retirement Village - Refurbishment	180,000	251,984	71,984
BB2410-00-6831	Faulkner Park Retirement Village Refurbishment Reserve	(180,000)	(251,984)	(71,984)
TOTAL	0			

3. Adopts the following amendment to the 2023-24 budget relating to the NatureLink Program:

Account	Account Desc.	Current Budget	Proposed Budget	Movement
996002-00-1271	Environmental Services	60,000	310,000	250,000
996002-00-4059	Environmental Services - Contributions	0	(250,000)	(250,000)
TOTAL				0

4. Adopts the following amendment to the 2023-24 budget relating to the Security and Street lights at Gabriel Gardens independent living units:

Account	Account Desc.	Current Budget	Proposed Budget	Movement
BB2510-30-1279	Gabriel Gardens Streetlighting	0	50,000	50,000
BB2510-00-6822	Aged Persons Housing Reserve	0	(50,000)	(50,000)
TOTAL		'		0

An absolute majority of Council is required

Location

Not applicable.

Consultation

There has been no specific consultation undertaken in respect to this matter.

Strategic Community Plan implications

In accordance with the 2020–2040 Strategic Community Plan:

Goal 5: Responsible Belmont

Strategy: 5.2 Manage the City's assets and financial resources in a responsible manner and provide the best possible services for the community.

Policy implications

There are no policy implications associated with this report.

Statutory environment

Section 6.4 of the Local Government Act 1995 (WA) in conjunction with Regulations 34 (1) of the Local Government (Financial Management) Regulations 1996 (WA) requires monthly financial reports to be presented to Council.

Regulation 34(1) requires a monthly Statement of Financial Activity reporting on revenue and expenditure.

Regulation 34(5) determines the mechanism required to ascertain the definition of material variances which are required to be reported to Council as a part of the monthly report.

Background

Local Government (Financial Management) Regulations 1996 (WA) prescribe that a Local Government is to prepare each month a Statement of Financial Activity.

Regulation 34(2) requires the Statement of Financial Activity to be accompanied by documents containing:

- 1. Explanation for each material variance identified between year to date budgets and actuals
- 2. Any other supporting information considered relevant by the Local Government.

Local Government (Financial Management) Regulations 1996 (WA) - Regulation 34 (5) states "Each financial year, a Local Government is to adopt a percentage or value, calculated in accordance with the Australian Accounting Standards, to be used in statements of financial activity for reporting material variances."

This regulation requires Council to annually set a materiality threshold for the purpose of disclosing budget variances within monthly financial reporting.

The materiality threshold has been set by Council at \$100,000 for the 2023-24 financial year.

Report

At the June 2023 Ordinary Council Meeting, Council adopted the materiality threshold for the 2023-24 financial year as \$100,000. The below table provides a summary of significant variances based on this materiality threshold. The detailed financial activity report is included at Attachment 12.5.1.

Report Section	Budget YTD	Actual YTD	Report Comments
Operating Activities			
Revenue from operat	ting activities		
Fees and charges			
City Facilities & Property	891,005	1,017,739	Increase in rent for residential tenancies and an increase in use of some community centres.
Economic & Community Development	276,667	391,662	Higher than anticipated income from sale of units at Faulkner Park Retirement Village.
Other revenue			
Governance, Strategy & Risk	338,554	147,398	Insurance reimbursement relating to the Belmont Hub fire received in May.
Expenditure from op	erating activit	ies	
Employee costs			
Governance, Strategy & Risk	(1,885,804)	(1,589,509)	Salaries are below budget due to vacancies which are
Parks, Leisure & Environment	(3,033,658)	(2,822,241)	currently being recruited by the City.
City Projects	(359,178)	(502,438)	Overspend due to portion of project manager costs to be capitalised at year end.
Materials and contra	cts		
Governance, Strategy & Risk	(704,912)	(361,615)	Consulting and legal fees budgeted but not utilised to date.
Information Technology	(2,008,165)	(2,181,264)	Cyber Security projects completed and invoiced earlier than expected.
Public Relations & Stakeholder Engagement	(840,700)	(623,225)	Underspend and cost savings linked to project reprioritisation
Works	(6,937,358)	(6,815,754)	Maintenance programs on track.
Design, Assets & Development	(422,354)	(309,210)	Contract recently awarded for traffic modelling project, claims to be received in coming months.

Report Section	Budget YTD	Actual YTD	Report Comments		
City Facilities & Property	(2,551,984)	(2,168,446)	Delays in contractor invoicing along with an increase in expected income from tenancy outgoings.		
Planning Services	(312,881)	(155,223)	Aspects of some projects have been managed in house, and some consultant's costs have not yet been incurred.		
Safer Communities	(2,168,480)	(1,963,384)	Variance due to Community Watch invoice not yet received and ranger vehicles on backorder.		
Economic & Community Development	(1,737,932)	(1,601,221)	Underspend due to the revised scope of various initiatives within the department.		
Library, Culture & Place	(2,264,091)	(1,825,102)	Underspend due to delay in completion of the 125th Anniversary Celebrations and Wright St Art project.		

Report Section	Budget YTD	Actual YTD	Report Comments
Utility charges			
City Facilities & Property	(755,959)	(625,731)	April electricity invoice not yet received.
Depreciation	(10,713,013)	(10,343,911)	Reduced depreciation in line with reduced capital spend.
Insurance Expenses			
Governance, Strategy & Risk	(268,571)	(119,381)	The actual insurance premium is lower than estimated amount.
Other expenditure			
Economic & Community Development	(623,062)	(747,237)	Higher than anticipated expenses due to sale of units at Faulkner Park Retirement Village.
Non-cash amounts excluded from operating activities	10,690,339	8,087,088	Reduced depreciation in line with reduced capital spend.
Investing Activities	,		
Inflows from investi	ng activities		
Non-operating grant	s, subsidies a	nd contributio	ons
Works	1,743,091	1,253,542	Roads to Recovery grant yet to be received.
Proceeds from dispo	sal of assets		
Design, Assets & Development	259,535	154,385	Fleet to be sold at auction when new orders are delivered.
Outflows from invest			
Payments for proper	ty, plant and o	equipment	
Information Technology	(482,199)	(590,384)	Firewall renewal project classified as capital rather than operating as budgeted.
Works	(292,635)	(155,581)	Delays in receiving plant and equipment to conclude scheduled work.
City Facilities & Property	(1,362,087)	(922,808)	Delays in receiving plant and equipment to conclude scheduled work.
Safer Communities	(231,743)	(62,591)	Underspend in CCTV projects due to hardware supply delays.

Report Section	Budget YTD	Actual YTD	Report Comments
Payments for constru	uction of infra	structure	
Works	(4,318,213)	(4,003,848)	Variances in construction projects including Fisher Street and Parkview Pde - Morrison St.
City Projects	(898,864)	(580,861)	Variance as a result of Esplanade Foreshore Stabilisation project commencement being revised to September 24.
Parks, Leisure & Environment	(3,975,952)	(2,292,073)	Expenditure reflects delays within supply chain however works program indicates completion within this budget cycle.

Budget Amendments

Faulkner Park Retirement Village Clubhouse

The City recently carried out a refurbishment of the 'Clubhouse' at the Faulkner Park Retirement Village, a portion of the original scope was for the provision of furniture. On advice received from Southern Cross Care, facility managers for the Village, this portion was removed from the original scope of works, as the Village Committee wished to be involved in the selection of furniture that is appropriate for the residents. The furniture that has been selected by the committee is specifically designed to meet the needs of residents and a quote has been received for the provision of this furniture.

The Faulkner Park Retirement Village Refurbishment Reserve has been established to provide for the future major maintenance and refurbishment requirements at the Faulkner Park Retirement Village, and it is therefore appropriate to utilise these funds for the purchase of the furniture. In order to obtain the furniture, a budget amendment is proposed now rather than to wait for the adoption of the 2024-25 Annual Budget.

Following these amendments, the Faulkner Park Retirement Village Refurbishment Reserve will have an estimated closing balance of \$427,849 for the 2023-24 year.

NatureLink Program

As part of both the Urban Forest and Streetscape Enhancement Strategies, the City has developed a program aligned with both to activate a nature corridor to encourage native fauna back within the City's boundaries.

The City have received funding approval from Water Corporation to the value of \$25,000 to commence this program with works to commence May 2024 and look at incentives to help improve our ecological linkages across Belmont through planting and community education. In order to commence, a budget amendment is proposed now rather than to wait for the adoption of the 2024-25 Annual Budget.

Gabriel Gardens Independent Living Units

Southern Cross Care have reported that several of the Security and Street lights at Gabriel Gardens independent living units are unserviceable. On investigation they have discovered that the cabling to these lights has failed, to reinstate the existing would necessitate a full rewire which is not a viable option, due to the condition of the poles and light fittings. It is now intended to replace the lights and poles with new LED Solar lights, the addition of the Solar lights will mean that there will be no future electrical consumption costs associated with the lighting, providing a saving moving forward.

The Aged Persons Housing Reserve was established to provide funds for future capital expenditure at the four Independent Living Unit villages, it is therefore appropriate to utilise these funds for the supply and installation of the lights. To carry out the works a budget amendment is proposed now rather than to wait for the adoption of the 2024-25 Annual Budget as this is a safety issue for the residents at Gabriel Gardens.

Following these amendments, the Aged Persons Housing Reserve will have an estimated closing balance of \$553,735 for the 2023-24 year.

Financial implications

The presentation of these reports to Council ensures compliance with the *Local Government Act 1995 (WA)* and associated Regulations, and also ensures that Council is regularly informed as to the status of its financial position.

Environmental implications

There are no environmental implications associated with this report.

Social implications

There are no social implications associated with this report.

Attachment details

Attachment No and title

1. Monthly Financial Report - April [12.5.1 - 11 pages]

CITY OF BELMONT

MONTHLY FINANCIAL REPORT For the period ended 30 April 2024

LOCAL GOVERNMENT ACT 1995 LOCAL GOVERNMENT (FINANCIAL MANAGEMENT) REGULATIONS 1996

TABLE OF CONTENTS

Statements required by regulation

Statement	of Financial Activity	2
Statement	of Financial Position	3
Note 1	Basis of Preparation	4
Note 2	Statement of Financial Activity Information	5
Note 3	Explanation of Material Variances	6

CITY OF BELMONT STATEMENT OF FINANCIAL ACTIVITY FOR THE PERIOD ENDED 30 APRIL 2024

	Supplementary Information	Amended Budget Estimates (a)	YTD Budget Estimates (b)	YTD Actual (c) \$	Variance* \$ (c) - (b) \$	Variance* % ((c) - (b))/(b)	Var.
OPERATING ACTIVITIES		Ψ	Ψ	Ψ	Ψ	70	
Revenue from operating activities							
Rates		56,645,769	56,565,769	56,493,451	(72,318)	(0.13%)	
Grants, subsidies and contributions		2,682,554	748,463	679,586	(68,877)	(9.20%)	
Fees and charges		10,102,849	9,566,357	10,033,752	467,395	4.89%	A
Interest revenue		6,875,655	5,414,661	5,243,294	(171,367)	(3.16%)	•
Other revenue		1,080,981	951,192	834,442	(116,750)	(12.27%)	•
Profit on asset disposals		76,289	50,859	27,368	(23,491)	(46.19%)	
		77,464,097	73,297,301	73,311,893	14,592	0.02%	
Expenditure from operating activities							
Employee costs		(26,479,778)	(22,135,876)	(21,433,764)	702,112	3.17%	_
Materials and contracts			(26,584,323)		2,074,366	7.80%	
Utility charges		(1,745,786)			296,300	19.94%	
Depreciation			(10,713,014)		369,103	3.45%	_
Finance costs		(544,195)	(502,471)	(503,195)	(724)	(0.14%)	
Insurance		(855,454)	(855,197)	(712,453)	142,744	16.69%	A
Other expenditure		(1,750,763)	(1,490,770)	(1,518,897)	(28,127)	(1.89%)	
Loss on asset disposals		0	0	(14,026)	(14,026)	0.00%	
		(78,095,666)	(63,767,622)	(60,225,874)	3,541,748	5.55%	
Non-colonia de la colonia de l							
Non-cash amounts excluded from operating activities	Note 2(b)	10 044 447	10,662,155	40.050.070	200 722	2.73%	
Amount attributable to operating activities		12,844,147 12,212,578	20,191,834	10,952,878 24,038,897	290,723 3,847,063	19.05%	
Amount attributable to operating activities		12,212,570	20, 191,034	24,030,097	3,047,003	19.05%	
INVESTING ACTIVITIES Inflows from investing activities Proceeds from capital grants, subsidies and							
contributions		3,254,438	2,434,603	1,933,847	(500,756)	(20.57%)	•
Proceeds from disposal of assets		1,201,962	0	13,961	13,961	0.00%	
0.46		4,456,400	2,434,603	1,947,808	(486,795)	(19.99%)	
Outflows from investing activities	0	(4.452.052)	(2.040.047)	(2.204.250)	704 407	04.000/	
Payments for property, plant and equipment Payments for construction of infrastructure	2 2	(4,153,953)	(3,018,847)	(2,284,350)	734,497 2,171,672	24.33% 24.28%	A
Amount attributable to investing activities	2	(11,682,260)	(8,945,434)	(6,773,762)		25.39%	
Amount attributable to investing activities		(11,379,813)	(9,529,678)	(7,110,304)	2,419,374	25.59%	
FINANCING ACTIVITIES Inflows from financing activities							
Transfer from reserves	1	5,012,906	1,046,192	1,046,192	0	0.00%	
		5,012,906	1,046,192	1,046,192	0	0.00%	
Outflows from financing activities			, ,				
Repayment of borrowings		(618,110)	(618,110)	(618,110)	0	0.00%	
Payments for principal portion of lease liabilities		(67,308)	Ó	` Ó	0	0.00%	
Transfer to reserves	1	(16,876,287)	0	(1,600)	(1,600)	0.00%	
		(17,561,705)	(618,110)	(619,710)	(1,600)	(0.26%)	
Amount attributable to financing activities		(12,548,799)	428,082	426,482	(1,600)	(0.37%)	
MOVEMENT IN SURPLUS OR DEFICIT							
Surplus or deficit at the start of the financial year	r	11,952,642	11,952,642	11,952,647	5	0.00%	
Amount attributable to operating activities		12,212,578	20,191,834	24,038,897	3,847,063	19.05%	A
Amount attributable to investing activities		(11,379,813)	(9,529,678)	(7,110,304)	2,419,374	25.39%	
Amount attributable to financing activities		(12,548,799)	428,082	426,482	(1,600)	(0.37%)	
Surplus or deficit after imposition of general rate	es	236,608	23,042,880	29,307,722	6,264,842	27.19%	A

KEY INFORMATION

▲▼ Indicates a variance between Year to Date (YTD) Budget and YTD Actual data as per the adopted materiality threshold.

This statement is to be read in conjunction with the accompanying Financial Statements and Notes.

^{*} Refer to Note 3 for an explanation of the reasons for the variance.

CITY OF BELMONT STATEMENT OF FINANCIAL POSITION FOR THE PERIOD ENDED 30 APRIL 2024

	Supplementary		
	Information	30 June 2024	30 April 2024
		\$	\$
CURRENT ASSETS		10.074.400	0.705.000
Cash and cash equivalents		12,671,468	8,705,286
Trade and other receivables		24,316,211	24,925,644
Other financial assets		33,253,360	48,118,043
Inventories		246,770	276,803
Other assets	_	2,533,328	3,479,581
TOTAL CURRENT ASSETS		73,021,137	85,505,357
NON-CURRENT ASSETS			
Trade and other receivables		457,172	429,067
Other financial assets			
		31,226,126 343,596,968	31,230,329 341,521,869
Property, plant and equipment			
Infrastructure		291,645,811	291,823,854
Right-of-use assets		275,308	275,308
Intangible assets	_	145,828	106,660
TOTAL NON-CURRENT ASSETS		667,347,213	665,387,087
TOTAL ASSETS	_	740,368,350	750,892,444
CURRENT LIABILITIES			
Trade and other payables		5,743,434	2,233,096
Other liabilities		1,400,503	1,376,599
Lease liabilities		118,561	118,561
Borrowings		618,110	110,501
Employee related provisions		4,428,402	4,187,220
TOTAL CURRENT LIABILITIES	_	12,309,010	7,915,476
TOTAL GORRENT LIABILITIES		12,309,010	7,913,470
NON-CURRENT LIABILITIES			
Other liabilities		165,134	62,747
Lease liabilities		162,469	162,469
Borrowings		11,618,252	11,618,252
Employee related provisions		366,690	366,690
TOTAL NON-CURRENT LIABILITIES		12,312,545	12,210,158
TOTAL LIABILITIES	_	24,621,555	20,125,634
NET ASSETS	_	715,746,795	730,766,810
EQUITY			
Retained surplus		202,240,917	218,305,397
Reserve accounts	1	61,681,383	60,635,191
Revaluation surplus		451,824,495	451,824,495
TOTAL EQUITY	_	715,746,795	730,765,083

This statement is to be read in conjunction with the accompanying notes.

NOTES TO THE STATEMENT OF FINANCIAL ACTIVITY FOR THE PERIOD ENDED 30 APRIL 2024

1 BASIS OF PREPARATION AND SIGNIFICANT ACCOUNTING POLICIES

BASIS OF PREPARATION

This prescribed financial report has been prepared in accordance with the *Local Government Act 1995* and accompanying regulations.

Local Government Act 1995 requirements

Section 6.4(2) of the Local Government Act 1995 read with the Local Government (Financial Management) Regulations 1996, prescribe that the financial report be prepared in accordance with the Local Government Act 1995 and, to the extent that they are not inconsistent with the Act, the Australian Accounting Standards. The Australian Accounting Standards (as they apply to local governments and not-for-profit entities) and Interpretations of the Australian Accounting Standards Board were applied where no inconsistencies exist.

The Local Government (Financial Management) Regulations 1996 specify that vested land is a right-of-use asset to be measured at cost, and is considered a zero cost concessionary lease. All right-of-use assets under zero cost concessionary leases are measured at zero cost rather than at fair value, except for vested improvements on concessionary land leases such as roads, buildings or other infrastructure which continue to be reported at fair value, as opposed to the vested land which is measured at zero cost. The measurement of vested improvements at fair value is a departure from AASB 16 which would have required the City to measure any vested improvements at zero cost.

Local Government (Financial Management) Regulations 1996, regulation 34 prescribes contents of the financial report. Supporting information does not form part of the financial report.

Accounting policies which have been adopted in the preparation of this financial report have been consistently applied unless stated otherwise. Except for cash flow and rate setting information, the financial report has been prepared on the accrual basis and is based on historical costs, modified, where applicable, by the measurement at fair value of selected non-current assets, financial assets and liabilities.

THE LOCAL GOVERNMENT REPORTING ENTITY

All funds through which the City controls resources to carry on its functions have been included in the financial statements forming part of this financial report.

All monies held in the Trust Fund are excluded from the financial statements.

Judgements and estimates

The preparation of a financial report in conformity with Australian Accounting Standards requires management to make judgements, estimates and assumptions that effect the application of policies and reported amounts of assets and liabilities, income and expenses.

The estimates and associated assumptions are based on historical experience and various other factors believed to be reasonable under the circumstances; the results of which form the basis of making the judgements about carrying values of assets and liabilities that are not readily apparent from other sources. Actual results may differ from these estimates.

The balances, transactions and disclosures impacted by accounting estimates are as follows:

- · estimated fair value of certain financial assets
- impairment of financial assets
- stimation of fair values of land and buildings, infrastructure and investment property
- estimation uncertainties made in relation to lease accounting
 estimated useful life of intangible assets

SIGNIFICANT ACCOUNTING POLICES

Significant accounting policies utilised in the preparation of these statements are as described within the 2023-24 Annual Budget. Please refer to the adopted budget document for details of these policies.

PREPARATION TIMING AND REVIEW

Date prepared: All known transactions up to 30 April 2024

CITY OF BELMONT NOTES TO THE STATEMENT OF FINANCIAL ACTIVITY FOR THE PERIOD ENDED 30 APRIL 2024

2 STATEMENT OF FINANCIAL ACTIVITY INFORMATION

		Amended	Last	Year
		Budget	Year	to
(a) Net current assets used in the Statement of Financial Activity		Opening	Closing	Date
•	Note	30 June 2023	30 June 2023	30 April 2024
Current assets		\$	\$	\$
Cash and cash equivalents		11,451,932	12,671,468	8,705,286
Trade and other receivables		1,717,407	24,316,211	24,925,644
Other financial assets		39,012,440	33,253,360	48,118,043
Inventories		177,335	246,770	276,803
Other assets	_	336,836	2,533,328	3,479,581
		52,695,950	73,021,137	85,505,357
Less: current liabilities				
Trade and other payables		(5,539,964)	(5,743,434)	(2,233,096)
Other liabilities		(969,598)	(1,400,503)	(1,376,599)
Lease liabilities		(58,056)	(118,561)	(118,561)
Borrowings		(641,884)	(618,110)	0
Employee related provisions		(4,542,090)	(4,428,402)	(4,187,220)
Other provisions		(102,912)	0	0
	_	(11,854,504)	(12,309,010)	(7,915,476)
Net current assets		40,841,446	60,712,127	77,589,881
Less: Total adjustments to net current assets	2(c)	(40,341,446)	(48,759,480)	(48,282,159)
Closing funding surplus / (deficit)	` _	500,000	11,952,647	29,307,722

(b) Non-cash amounts excluded from operating activities

The following non-cash revenue and expenditure has been excluded from operating activities within the Statement of Financial Activity in accordance with *Financial Management Regulation 32*.

Non-cash amounts excluded from operating activities	Amended Budget	Budget (a)	Actual (b)
Adjustments to operating activities			
Less: Profit on asset disposals	(76,289)	(50,859)	(27,368)
Add: Loss on asset disposals	0	0	14,026
Add: Depreciation	12,855,614	10,713,014	10,343,911
Movement in non-current employee provisions	64,822	0	0
- Pensioner deferred rates	0	0	(28,105)
- Employee provisions	0	0	650,414
Total non-cash amounts excluded from operating activities	12,844,147	10,662,155	10,952,878

(c) Current assets and liabilities excluded from budgeted deficiency

The following current assets and liabilities have been excluded from the net current assets used in the Statement of Financial Activity in accordance with <i>Financial Management Regulation</i> 32 to agree to the surplus/(deficit) after imposition of general rates.		Amended Budget Opening 30 June 2023	Last Year Closing 30 June 2023	Year to Date 30 April 2024
		\$	\$	\$
Adjustments to net current assets				
Less: Reserve accounts		(44,568,885)	(61,681,383)	(60,636,791)
Add: Financial assets at amortised cost		0	31,022,402	31,022,402
- EMRC receivable		0	(20,927,619)	(20,927,619)
Add: Current liabilities not expected to be cleared at the end of the year	ear:			·
- Current portion of borrowings		641,884	618,110	0
- Current portion of lease liabilities		58,056	118,561	118,561
- Current portion of employee benefit provisions held in reserve		3,527,499	2,090,449	2,141,288
Total adjustments to net current assets	2(a)	(40,341,446)	(48,759,480)	(48,282,159)

CURRENT AND NON-CURRENT CLASSIFICATION

In the determination of whether an asset or liability is current or non-current, consideration is given to the time when each asset or liability is expected to be settled. Unless otherwise stated assets or liabilities are classified as current if expected to be settled within the next 12 months, being the City's operational cycle.

CITY OF BELMONT NOTES TO THE STATEMENT OF FINANCIAL ACTIVITY FOR THE PERIOD ENDED 30 APRIL 2024

3 EXPLANATION OF MATERIAL VARIANCES

The material variance thresholds are adopted annually by Council as an indicator of whether the actual expenditure or revenue varies from the year to date actual materially.

The material variance adopted by Council for the 2023-24 year is \$100,000.

Description	Var. \$	Var. %	
Revenue from operating activities	\$	%	
Fees and charges City Facilities & Property - Increase in rent for residential tenancies and increase in use of some community centres - \$126,734 Economic & Community Development - Higher than expected revenue from sale of Faulkner Park - \$114,995	467,395	4.89% Timing Timing	p
Interest revenue Finance - Timing variance associated with investment maturities	(171,367)	(3.16%) Timing	q
Other revenue Governance, Strategy & Risk - Insurance reimbursement relating to the Belmont Hub fire not tey received - (\$191,156)	(116,750)	(12.27%) Timing	q
Expenditure from operating activities Employee costs Solarios are helpen hydrat due to yearning gurrently being requited by the City	702,112	3.17%	р
Salaries are below budget due to vacancies currently being recruited by the City		Permanent	
Materials and contracts Governance, Strategy & Risk - Consulting and legal fees budgeted but not utilised - \$343,297 Information Technology - Cyber security projects completed and invoiced ahead of expectation - (\$173,099) Public Relations & Stakeholder Engagement - Underspend and cost savings related to project reprioritisation - \$217,475 Design, Assets & Development - Contract recently awarded for Traffic Modelling Project, claims to be received in coming months - \$113,144 Works - Maintenance programs and expenditure on track - \$121,605 City Facilities & Property - Delays in contractor invoicing along with an increase in expected income from tenancy outgoings - \$383,537	2,074,366	7.80% Timing Timing Timing Timing Timing Timing	p
Planning Services - Aspects of some projects have been managed in house and consultant costs have not yet been incurred - \$157,658		Timing	
Safer Communities - Variance due to BCW invoice not yet received, ranger vehicle expenses not yet incurred as vehicles are still on back order and agency staff costs higher than budgeted in line with employee costs underspend - \$205,097		Timing	
Economic & Community Development - Underspend in various Initiatives due to staff vacancies, resulting in some program / contracting delays and reduced scope of some programs - \$136,711 Library, Culture & Place - Underspend due to delay in completion of the 125th Anniversary Celebrations and Wright St Art project - \$438,989		Timing Timing	
	200 200	40.040/	
Utility charges Various Utility Charges below budget due to amounts below material variance threshold	296,300	19.94% Timing	p
Depreciation Accrual entry for January to April yet to be reversed	369,103	3.45% Timing	p
Insurance Governance, Strategy & Risk - The actual insurance premium is lower than estimated amount	142,744	16.69% Timing	p
Non-cash amounts excluded from operating activities Reduced depreciation in line with reduced capital spend.	290,723	2.73% Timing	p
Proceeds from capital grants, subsidies and contributions Works - Roads to Recovery grant yet to be received - (\$489,549)	(500,756)	(20.57%) Timing	q
Outflows from investing activities Payments for property, plant and equipment Information Technology - Firewall renewal project overspend due to new hardware asset to be capitalised at the end of project, instead of operating as budgeted - (\$108,185) City Facilities & Property - Delays in receiving plant and equipment to conclude scheduled work - \$439,279 Safer Communities - Underspend in CCTV projects due to hardware supply delays - \$169,152	734,497	24.33% Timing Timing Timing	p
Works - Delays in receiving plant & equipment to conclude scheduled work - \$137,054			
Payments for construction of infrastructure	2,171,672	24.28% Timing	p
Works - Construction projects are on schedule - timing variances to include Fisher Street and Parkview Pde - Morrison St - \$314,365 City Projects - Variance as a result of Esplanade Foreshore Stabilisation project commencement date being revised to September 24 - Parks, Leisure & Environment - Expenditure reflects delays within supply chain however works program indicates completion within this budget cycle - \$1,683,879		Timing Timing	
Surplus or deficit after imposition of general rates Due to variances described above	6,264,842	27.19%	p

CITY OF BELMONT

SUPPLEMENTARY INFORMATION

TABLE OF CONTENTS

1	Reserve Accounts	8
2	Capital Acquisitions	9
3	Budget Amendments	11

1 RESERVE ACCOUNTS

Reserve name	Budget Opening Balance	Budget Interest Earned	Budget Transfers In (+)	Budget Transfers Out (-)	Budget Closing Balance	Actual Opening Balance	Actual Interest Earned \$	Actual Transfers In (+)	Actual Transfers Out (-)	Actual YTD Closing Balance
Restricted by Council	Þ	Þ	Þ	Þ	\$	Þ	ð	4	\$	ð
Administration building Reserve	245.980	11.627	0	0	257.607	246.141	3,245	(3,245)	0	246.141
Aged Accommodation - Homeswest Reserve	908.719	43,871	7.469	0	960,059	928,711	12,251	(12,251)	0	928,711
Aged Community Care Reserve	228,170	10,786	0	0	238,956	228,321	3,011	(3,011)	0	228,321
Aged persons housing Reserve	849.246	33,670	6,915	(286,096)	603,735	712.757	9,356	(9,356)	0	712.757
Aged Services Reserve	1,109,943	52,467	0	0	1,162,410	1.110.671	14,645	(14,645)	0	1,110,671
Ascot Waters Marina Maintenance & Restoration	1,006,902	49,959	0	(50,000)	1,006,861	1,057,596	13,945	(13,945)	0	1,057,596
Belmont District Band Reserve	48,952	2.314	0	0	51.266	48,983	646	(646)	0	48.983
Belmont Oasis Refurbishment Reserve	4,314,360	203,938	0	0	4,518,298	4,317,189	56,924	(56,924)	0	4,317,189
Belmont Trust Reserve	1,471,352	77,026	0	0	1,548,378	1,630,571	21,491	(21,491)	0	1,630,571
Building maintenance Reserve	6,279,107	241,068	0	(321,450)	6,198,725	5,103,194	67,371	(67,371)	0	5,103,194
Capital Projects Reserve	0	0	4,178,263	0	4,178,263	0	0	1,600	0	1,600
Car Parking Reserve	64,553	3,051	0	0	67,604	64,594	852	(852)	0	64,594
Carry Forward Projects Reserve	0	0	3,008,977	0	3,008,977	0	0	Ó	0	0
District valuation Reserve	132,287	1,083	85,000	0	218,370	22,916	218	(218)	0	22,916
Election expenses Reserve	139,567	6,618	35,000	(138,000)	43,185	140,105	1,866	(1,866)	0	140,105
Environment Reserve	1,513,342	71,515	0	(656,965)	927,892	1,513,903	20,163	(20,163)	0	1,513,903
Faulkner Park Retirement Village Buy Back Reserve	2,452,738	115,940	20,000	0	2,588,678	2,454,347	32,362	(32,362)	0	2,454,347
Faulkner Park Retirement Village Owners Maintenance Reserve	586,200	32,633	61,000	(180,000)	499,833	690,804	9,140	(9,140)	0	690,804
History Reserve	173,315	8,193	0	0	181,508	173,429	2,287	(2,287)	0	173,429
Information Technology Reserve	1,309,262	68,033	0	(60,000)	1,317,295	1,440,206	18,990	(18,990)	0	1,440,206
Land acquisition Reserve	10,020,640	482,989	340,000	0	10,843,629	10,224,436	135,003	(135,003)	0	10,224,436
Long Service Leave Reserve - Salaries	1,453,419	89,655	0	(381,587)	1,161,487	1,897,921	25,008	(25,008)	0	1,897,921
Long Service Leave Reserve - Wages	229,306	11,496	0	(19,969)	220,833	243,367	3,197	(3,197)	0	243,367
Miscellaneous Entitlements Reserve	1,216,695	37,101	553,603	(20,000)	1,787,399	785,400	10,455	(10,455)	0	785,400
Plant replacement Reserve	1,284,971	77,795	0	(242,250)	1,120,516	1,646,845	21,772	(21,772)	0	1,646,845
Property development Reserve	15,888,740	725,920	5,662,007	0	22,276,667	15,367,065	203,630	(203,630)	0	15,367,065
Public Art Reserve	412,077	19,479	0	(14,000)	417,556	412,347	5,437	(5,437)	0	412,347
Ruth Faulkner library Reserve	47,859	2,262	0	0	50,121	47,892	631	(631)	0	47,892
Streetscapes Reserve	512,770	24,238	0	0	537,008	513,107	6,766	(6,766)	0	513,107
Urban Forest Strategy Management Reserve	121,087	5,724	0	0	126,811	121,168	1,598	(1,598)	0	121,168
Waste Management Reserve	6,503,125	340,542	4,307	(2,552,589)	4,295,385	7,208,970	91,571	(91,571)	(1,046,192)	6,162,778
Workers Compensation/Insurance Reserve	1,438,947	62,753	0	(90,000)	1,411,700	1,328,427	17,482	(17,482)	0	1,328,427
	61,963,631	2,913,746	13,962,541	(5,012,906)	73,827,012	61,681,383	811,313	(809,713)	(1,046,192)	60,636,791

INVESTING ACTIVITIES

2 CAPITAL ACQUISITIONS

	Amen	ded		
Capital acquisitions	Budget	YTD Budget	YTD Actual	YTD Actual Variance
_	\$	\$	\$	\$
Buildings - non-specialised	2,126,346	1,420,337	1,006,896	(413,441)
Furniture and equipment	816,628	758,692	652,975	(105,717)
Plant and equipment	1,160,979	814,818	624,479	(190,339)
Other property, plant and equipment	50,000	25,000	0	(25,000)
Acquisition of property, plant and equipment	4,153,953	3,018,847	2,284,350	(734,497)
Infrastructure - Roads	4,332,617	3,599,114	3,441,630	(157,484)
Infrastructure - Reserves Improvements	6,401,669	4,627,221	2,769,900	(1,857,321)
Infrastructure - Footpath Network	314,437	226,893	189,425	(37,468)
Infrastructure - Drainage Network	633,537	492,206	372,807	(119,399)
Acquisition of infrastructure	11,682,260	8,945,434	6,773,762	(2,171,672)
Total capital acquisitions	15,836,213	11,964,281	9,058,112	(2,906,169)
Capital Acquisitions Funded By:				
Capital grants and contributions	3,254,438	2,434,603	0	(2,434,603)
Other (disposals & C/Fwd)	1,201,962	0	13,961	13,961
Reserve accounts				
Building maintenance Reserve	321,450	0	0	0
Election expenses Reserve	138,000	0	0	0
Environment Reserve	656,965	0	0	0
Faulkner Park Retirement Village Owners Maintenance R	180,000		0	0
Information Technology Reserve	60,000	0	0	0
Long Service Leave Reserve - Wages	19,969	0	0	0
Plant replacement Reserve	242,250	0	0	0
Public Art Reserve	14,000	0	0	0
Workers Compensation/Insurance Reserve	90,000	0	0	0
Contribution - operations	10,083,398	9,529,678	9,044,151	(485,527)
Capital funding total	16,262,432	11,964,281	9,058,112	(2,906,169)

SIGNIFICANT ACCOUNTING POLICIES

Each class of fixed assets within either plant and equipment or infrastructure, is carried at cost or fair value as indicated less, where applicable, any accumulated depreciation and impairment lesses

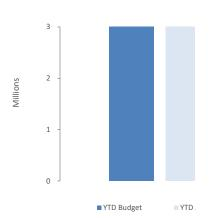
Assets for which the fair value as at the date of acquisition is under \$5,000 are not recognised as an asset in accordance with Financial Management Regulation 17A (5). These assets are expensed immediately.

Where multiple individual low value assets are purchased together as part of a larger asset or collectively forming a larger asset exceeding the threshold, the individual assets are recognised as one asset and capitalised.

Initial recognition and measurement for assets held at cost Plant and equipment including furniture and equipment is recognised at cost on acquisition in accordance with *Financial Management Regulation 17A*. Where acquired at no cost the asset is initially recognise at fair value. Assets held at cost are depreciated and assessed for impairment annually.

Initial recognition and measurement between mandatory revaluation dates for assets held at fair value In relation to this initial measurement, cost is determined as the fair value of the assets given as consideration plus costs incidental to the acquisition. For assets acquired at zero cost or otherwise significantly less than fair value, cost is determined as fair value at the date of acquisition. The cost of non-current assets constructed by the City includes the cost of all materials used in construction, direct labour on the project and an appropriate proportion of variable and fixed overheads.

Payments for Capital Acquisitions



INVESTING ACTIVITIES

2 CAPITAL ACQUISITIONS - DETAILED

Capital expenditure total Level of completion indicators 0% 20% 40% Percentage Year to Date Actual to Annual Budget expenditure where the expenditure over budget highlighted in red. 40% 40% 4000 Over 100% Over 100%

	Level of completion indicator, please see table at the end of this note for further detail.		ended		
					Variance
	Account Description	Budget	YTD Budget	YTD Actual	(Under)/Over
		\$	\$	\$	\$
d	City Projects	2,229,464	898,864	580,862	(318,002)
	Parks and Environment	4,455,955	3,975,952	2,292,076	(1,683,876)
	Buildings and facilities	1,842,596	1,343,337	922,808	(420,529)
	Infrastructure Capital Works	5,280,591	4,318,213	4,003,862	(314,351)
	Furniture and equipment	816,628	758,692	652,975	(105,717)
	Plant and equipment	1,160,979	814,818	624,479	(190,339)
ďh	Other	50,000	25,000	0	(25,000)
		15.836.213	12.134.876	9.077.062	(3.057.814)

3 BUDGET AMENDMENTS

Amendments to original budget since budget adoption. Surplus/(Deficit)

				Increase in	Decrease in	
			Non Cash	Available	Available	Amended Budget
Description	Council Resolution	Classification	Adjustment	Cash	Cash	Running Balance
			\$	\$	\$	\$
Budget adoption						500,000
T04/2023 Civic Centre Chiller Unit Replacement	June OCM #12.10	Capital expenses	0	0	(74,300)	425,700
Independent Living Units	August OCM #12.12	Capital expenses	0	0	(137,000)	288,700
Independent Living Units	August OCM #12.12	Capital revenue	0	137,000	0	425,700
October Budget Review	October OCM #12.5	Opening surplus(deficit)	0	4,554,448	0	4,980,148
October Budget Review	October OCM #12.5	Operating revenue	0	2,935,023	0	7,915,171
October Budget Review	October OCM #12.5	Operating expenses	0	0	(1,662,615)	6,252,556
October Budget Review	October OCM #12.5	Capital revenue	0	2,372,673	0	8,625,229
October Budget Review	October OCM #12.5	Capital expenses	0	0	(8,194,238)	430,991
October Budget Review	October OCM #12.5	Non cash item	0	69,009	0	500,000
T07/2023 Esplanade Foreshore Works	November OCM #12.5	Capital expenses	0	0	(255,000)	245,000
T07/2023 Esplanade Foreshore Works	November OCM #12.5	Capital expenses	0	255,000	0	500,000
Sister City Delegation	December OCM #12.12	2 Operating expenses	0	0	(10,000)	490,000
March Budget Review	March OCM #12.5	Opening surplus(deficit)	0	0	(161,298)	328,702
March Budget Review	March OCM #12.5	Operating revenue	0	3,211,424	0	3,540,126
March Budget Review	March OCM #12.5	Operating expenses	0	0	(1,201,514)	2,338,612
March Budget Review	March OCM #12.5	Non cash item	1,455,616	0	0	3,794,228
March Budget Review	March OCM #12.5	Capital expenses	0	0	(3,118,152)	676,076
March Budget Review	March OCM #12.5	Capital revenue	0	0	(176,076)	500,000
Extraordinary Election South Ward	March OCM #12.8	Operating expenses	0	0	(40,000)	460,000
Road resurfacing	April OCM #12.11	Capital expenses	0	0	(223,392)	236,608
			_	13,534,577	(15,253,585)	(1,719,008)

13 Reports by the Chief Executive Officer

13.1 Request for leave of absence

13.2 Notice of motion

13.2.1 Notice of Motion (Mayor Rossi) - Urban Forest at Home Plan

Voting Requirement : Simple Majority

Subject Index : 32/024
Location/Property Index : N/A
Application Index : N/A
Disclosure of any Interest : Nil
Previous Items : N/A
Applicant : N/A

Owner : N/A

Responsible Division : Infrastructure Services

Council role

Executive The substantial direction setting and oversight role of the

Council e.g. adopting plans and reports, accepting tenders,

directing operations, setting and amending budgets.

Purpose of report

To consider the Notice of Motion received from Mayor Rossi relating to the Urban Forest Strategy.

Summary and key issues

A request has been received from Mayor Rossi for Council to consider including a program within the Urban Forest Strategy which aims to incentivise residents to plant trees within their private properties.

Councillor Motion

That Council ask the Chief Executive Officer to develop the City of Belmont's own Urban Forest at Home plan, with a clear objective of expanding our tree canopy and mitigating urban heat islands on private properties over the span of five years.

Reasons

With the Urban Forest Strategy currently under review and a draft set to be presented to Council in June, I believe it's crucial to highlight one particular area that requires strengthening, as a result of the State Government refusing to protect trees on private properties. Therefore, it's imperative for the Council to step in and offer trees and shrubs for private properties, filling this gap in support.

Officer recommendation

That Council instruct the Chief Executive Officer to include in the Urban Forest Strategy 2024-34 (currently under review), as part of community engagement, a program to incentivise residents to plant trees within their private properties to help the City expand our tree canopy and mitigate urban heat islands over the life of the Strategy.

Location

The City of Belmont.

Consultation

There has been no specific consultation undertaken in respect to this matter.

Strategic Community Plan implications

In accordance with the 2020–2040 Strategic Community Plan:

Goal 3: Natural Belmont

Strategy: 3.1 Protect and enhance our natural environment.

Strategy: 3.4 Provide green spaces for recreation, relaxation and enjoyment.

Policy implications

There are no policy implications associated with this report.

Statutory environment

There are no specific statutory requirements in respect to this matter.

Background

A Notice of Motion received from Mayor Rossi reads as follows:

"That Council ask the CEO to develop the City of Belmont's own Urban Forest at Home plan, with a clear objective of expanding our tree canopy and mitigating urban heat islands on private properties over the span of five years.

Reasons

With the Urban Forest Strategy currently under review and a draft set to be presented to Council in June, I believe it's crucial to highlight one particular area that requires strengthening, as a result of the State Government refusing to protect trees on private properties. Therefore, it's imperative for the Council to step in and offer trees and shrubs for private properties, filling this gap in support."

Report

The current 'Trees for Residents' program offers one tree per property per annum. The City has recently commenced the Verge Garden Program. As part of the program, residents can apply for a free Verge Garden Makeover Starter Kit which includes 20 advanced WA native plants, mulch, soil conditioner and a Verge Garden Makeover Guide.

As part of the revised Urban Forest Strategy 2024-34, the City will propose to increase the trees available to residents under the 'Trees for Residents' program from the current one tree per property up to a maximum of five trees per property over the lifetime of the Strategy. In addition, plant packs will be available to order under the program so residents can order trees and/or plants. This will continue to run in parallel with the Verge Garden Program.

By incentivising residents to plant more trees on their private property the City will be taking positive action to offset the effects of Urban Heat Islands (UHI) and positively support the City's goal to increase tree canopy coverage.

Financial implications

The cost of the additional trees and plant packs is estimated at \$95.70 per property, per annum. Based on the average number of 180 properties that have participated in the program between 2021 and 2024, the total annual cost to Council is estimated at \$17,226 plus GST.

Environmental implications

This plan will support the City's goal to increase canopy coverage and offset the effects of Urban Heat Islands.

Social implications

This plan will enhance the existing Verge Garden Program and 'Trees for Residence' programs that give residents an opportunity to support the City's environmental programs and instil a sense of pride in their community.

Attachment details

Attachment No and title	
Nil	

14 Matters for which the meeting may be closed

14.1 Tender 02/2024 - Wet and Dry Plant Hire

This report is included in the Ordinary Council Meeting – Confidential Matters Agenda in accordance with Section 5.23(2) of the *Local Government Act 1995 (WA)*, which permits the meeting to be closed to the public for business relating to the following:

- (c) a contract entered into, or which may be entered into, by the local government and which relates to a matter to be discussed at the meeting; and
- (e) a matter that if disclosed, would reveal
 - (i) a trade secret; or
 - (ii) information that has a commercial value to a person; or
 - (iii) information about the business, professional, commercial or financial affairs of a person, where the trade secret or information is held by, or is about, a person other than the local government;

14.2 Tender 04/2024 - Supply and Laying of Asphalt Road Surfacing

This report is included in the Ordinary Council Meeting – Confidential Matters Agenda in accordance with Section 5.23(2) of the *Local Government Act 1995 (WA)*, which permits the meeting to be closed to the public for business relating to the following:

- (c) a contract entered into, or which may be entered into, by the local government and which relates to a matter to be discussed at the meeting; and
- (e) a matter that if disclosed, would reveal
 - (i) a trade secret; or
 - (ii) information that has a commercial value to a person; or
 - (iii) information about the business, professional, commercial or financial affairs of a person, where the trade secret or information is held by, or is about, a person other than the local government;

14.3 Tender 05/2024 - Minor General Concrete Works including Street Furniture

This report is included in the Ordinary Council Meeting – Confidential Matters Agenda in accordance with Section 5.23(2) of the *Local Government Act 1995 (WA)*, which permits the meeting to be closed to the public for business relating to the following:

- (c) a contract entered into, or which may be entered into, by the local government and which relates to a matter to be discussed at the meeting; and
- (e) a matter that if disclosed, would reveal
 - (i) a trade secret; or
 - (ii) information that has a commercial value to a person; or
 - (iii) information about the business, professional, commercial or financial affairs of a person, where the trade secret or information is held by, or is about, a person other than the local government;

14.4 Tender 06/2024 - Education, Cleaning and CCTV Inspections of Stormwater Drainage Structures

This report is included in the Ordinary Council Meeting – Confidential Matters Agenda in accordance with Section 5.23(2) of the *Local Government Act 1995 (WA)*, which permits the meeting to be closed to the public for business relating to the following:

- (c) a contract entered into, or which may be entered into, by the local government and which relates to a matter to be discussed at the meeting; and
- (e) a matter that if disclosed, would reveal
 - (i) a trade secret; or
 - (ii) information that has a commercial value to a person; or
 - (iii) information about the business, professional, commercial or financial affairs of a person, where the trade secret or information is held by, or is about, a person other than the local government;

14.5 Tender 10/2024 - Vegetation Watering, Tree Planting & Maintenance

This report is included in the Ordinary Council Meeting – Confidential Matters Agenda in accordance with Section 5.23(2) of the *Local Government Act 1995 (WA)*, which permits the meeting to be closed to the public for business relating to the following:

Section 5.23(2)

- (c) a contract entered into, or which may be entered into, by the local government and which relates to a matter to be discussed at the meeting; and
- (e) a matter that if disclosed, would reveal
 - (i) a trade secret; or
 - (ii) information that has a commercial value to a person; or
 - (iii) information about the business, professional, commercial or financial affairs of a person, where the trade secret or information is held by, or is about, a person other than the local government;

15 Closure